

"The Lex-Plan 2013"

"The Lex-Plan 2013"

Comprehensive Plan Participants

CITY COUNCIL MEMBERS:

John Fagot, MAYOR Linda Miller Jeremy Roberts John Salem Dora Vivas

CITY OF LEXINGTON STAFF:

CITY MANAGER Joe Pepplitsch

ASSISTANT CITY MANAGER Dennis Burnside

CITY CLERK / PERSONNEL DIRECTOR Pam Berke

CHIEF BUILDING INSPECTOR Bill Brecks

PLANNING COMMISSION (3 YEAR TERMS, APPOINTED BY CITY COUNCIL)

Curt Bennett Nancy Evans Cathy Fagot Sir Keevin Hardiman Doug Heineman Seth McFarland Steve Smith Rusty Sutton Elifonsa Vasquez



Table of Contents

Educational

Introduction

INTRODUCTION TO LEXINGTON	2
Location	4
Geography	4
Climate	4
Topography and Soils	4
History	6
COMPREHENSIVE PLANNING	7
The Purpose	7
The Process	8
The Components	9
GOVERNMENTAL and	
JURISDICTIONAL ORGANIZATION	10

Profile

INTRODUCTION	12
DEMOGRAPHICS	13
Population	13
Age Structure	15
Race Characteristics	19
Population Projections	21
HOUSING	24
Age of Existing Housing Stock	25
Housing Trends	26
ECONOMIC and EMPLOYMENT	31
Income Statistics	31
Industry Employment	35
Commuter Trends	37
Sales and Fiscal Profile	39
PUBLIC FACILITIES and UTILITIES	41
Community Facilities	42
Parks and Recreational	44

Fire and Police Protection	47
City Buildings	50
Communication	51
Health Facilities	52
Public Utilities	54
Energy Component	56
NATURAL and ENVIRONMENTAL	
CONDITIONS	64
Soils	65
Floodplain	71
Wellhead Protection	72
EXISTING LAND USE	74
Land Use Categories	75
Land Use Analysis	76
AIRPORT OVERLAY	8 0
-	
Envision	
	83
INTRODUCTION	83 84
INTRODUCTION PUBLIC PARTICIPATION	84
INTRODUCTION	
INTRODUCTION PUBLIC PARTICIPATION Design Charrette MindMixer Results	84 85 85
INTRODUCTION PUBLIC PARTICIPATION Design Charrette MindMixer Results Focus Group Meetings	84 85
INTRODUCTION PUBLIC PARTICIPATION Design Charrette MindMixer Results	84 85 85 86
INTRODUCTION PUBLIC PARTICIPATION Design Charrette MindMixer Results Focus Group Meetings Town Hall Meetings	84 85 85 86 87
INTRODUCTION PUBLIC PARTICIPATION Design Charrette MindMixer Results Focus Group Meetings Town Hall Meetings VISIONING	84 85 85 86 87 88
INTRODUCTION PUBLIC PARTICIPATION Design Charrette MindMixer Results Focus Group Meetings Town Hall Meetings VISIONING Vision Statement GOALS, OBJECTIVES AND POLICIES	84 85 85 86 87 88 88
INTRODUCTION PUBLIC PARTICIPATION Design Charrette MindMixer Results Focus Group Meetings Town Hall Meetings VISIONING Vision Statement	84 85 85 86 87 88 88 88 88
INTRODUCTION PUBLIC PARTICIPATION Design Charrette MindMixer Results Focus Group Meetings Town Hall Meetings VISIONING Vision Statement GOALS, OBJECTIVES AND POLICIES Community Image	84 85 85 86 87 88 88 88 88 92

Public Facilities, Infrastructure and	
Transportation	102
Communnity and Economic	
Development	105
Plan Maintenance	
and Implementation	108
Achieve	
INTRODUCTION	109
POPULATION PROJECTIONS	111
FUTURE LAND USE	112
Future Land Use Map	113
Land Use Designations	115
URBAN DESIGN	121
Corridor Enhancment	121
Greenfield Development	124
Infill Development	127
PARK AND RECREATION PLAN	132
Existing Parks	135
Park System Analysis and Services	136
Proposals and Recommendations	158
Park Land Dedication	187

46

Implementat	ion
IMPLEMENTATION TOOLS	231
PHASING	237
ANNEXATION	240

190

190

199

TRANSPORTATION SYSTEM PLAN

Future Transporation Plan

Existing Transportation Profile

TABLE LISTING	PAGE
PROFILE	
Table 1: Population Trends, Lexington	13
Table 2: Population Comparison, Dawson County cities	14
Table 3: Cohort Analysis, Lexington, 2000 - 2010	16
Table 4: Age Cohort Comparison, Lexington	17
Table 5: Age Distribution, Lexington	18
Table 6: Racial Composition Trends, 1990 to 2010	19
Table 7: Projection Cohort Survival	22
Table 8: Lexington Historical Growth	23
Table 9: Low Population Projection	23
Table 10: Medium Population Projection	23
Table 11: High Population Projection	23
Table 12: Housing Trends, Lexington, 1990 - 2010	26
Table 13: Persons per Household, Lexington, 2010	28
Table 14: Lexington Housing Need Projections for 2020	29
Table 15: Lexington Housing Need Projections for 2030	30
Table 16: Median Household Income, Lexington 2011	32
Table 17: Household Incomes, Lexington and State of Nebraska, 2010	32
Table 18: Household Income Trends, Lexington and Nebraska, 1990 to 2010	33
Table 19: Per Capita Income Comparison, Lexington	34

LEXINGTON TABLES

Table 20: Employment by Industry, Lexington, 2010	35
Table 21: Travel Time to Work, Lexington	37
Table 22: Means of Travel Trend, Lexington, 2000, 2011	38
Table 23: Sales Tax Collected and Pull Factor, Dawson County communities	39
Table 24: Sales Tax Trend and Pull Factor, Lexington, Dawson County, State of Nebraska	40
Table 25: Parks Information, City of Lexington	44
Table 26: Golf Courses near Lexington	45
Table 27: 2012 -2013 School Year Enorollment, Lexington	46
Table 28: Colleges and Universities in the Lexington Area	46
Table 29: Private Service Providers, Lexington Nebraska	51
Table 30: Lexington Television Stations	51
Table 31: Lexington Radio Stations	51
Table 32: Energy Consumption By Source and Per Capita	58
Table 33: Energy Consumption by End-Use Sector, 2010	59
Table 34: Energy Usage Trend, City of Lexington, 2006 - 2012	60
Table 35: Land Use within Corporate Limits, Lexington, 2013	76
Table 36: Extraterritorial Jurisdiction Land Use, Lexington, 2013	77

ACHIEVE	
Table: 37: Population Projections, Lexington, 2020, 2030	111
Table: 38: Parks and Recreation FacilityClassifications	134
Table: 39: Centennial Park, Lexington	136
Table: 40: Water Tower Park, Lexington	138
Table: 41: Arbor Park, Lexington	140
Table: 42: Oak Park, Lexington	142
Table: 43: Pioneer Park	144
Table: 44: Kirkpatrick Memorial Park, Lexington	146
Table: 45: Plum Creek Park, Lexington	147
Table: 46: Bryan Elementary School Park, Lexington	149
Table: 47: Pershing Elementary Park, Lexington	150
Table: 48: Morton Elementary Park, Lexington	151
Table: 49: Sandoz Elementary Park, Lexington	152
Table: 50: Lexington Middle School Facilities	153
Table: 51: Lexington Senior High School Facilities	154
Table: 52: Aquatic Center, Lexington	155
Table: 53: Optimist Recreation Complex, Lexington	156
Table: 54: Required and Optional Facilities and Services.	162

FIGURE LISTING	PAGE
PROFILE	
Figure 1: Historical Population Trends	13
Figure 2: Population Comparison, Dawson County	14
Figure 3: 2010 Age Cohort Chart,	15
Figure 4: Population Change	20
Figure 5: 1990 Racial Composition	20
Figure 6: 2000 Racial Composition	20
Figure 7: 2010 Racial Composition	20
Figure 8: Low Population Projection	23
Figure 9: Medium Population Projection	23
Figure 10: High Population Projection	23
Figure 11: Age of Housing Stock, Lexington, 2010	25
Figure 12: Tenure Trend, Lexington 2000 - 2010	27
Figure 13: Percentage Tenure Trend of Owner and Renter, Lexington 1990 - 2010	27
Figure 14: 2020 Projections, Populations of owners and renters	29
Figure 15: 2030 Projections, Populations of owner and renters	30

LEXINGTON FIGURES

Figure 16: Household Incomes	33
Figure 17: Public Facilities	43
Figure 18: School Districts	48
Figure 19: Fire and Rescue District	49
Figure 20: Utility Service	55
Figure 21: Generalized Soils Association	67
Figure 22: Detailed Legend for for Individual Soil Unit Map	69
Figure 23: Individual Soil Unit	70
Figure 24: Environmental Constraints	73
Figure 25: Existing Land Use, Corporate Limits	78
Figure 25b: Exisiting Land Use, Extraterritiorial Jurisdiction	79
Figure 26: Jim Kelly Field Airport Overlay	82
ACHIEVE	
Figure: 27: Future Land Use Map	113
Figure: 28: Plum Creek Parkway Entrance	122
Figure: 29: Highway 30 Diet	123
Figure: 30: Downtown Gateway	124
Figure: 31: "Aging in Place" Neighborhood Design	125
Figure: 32: Southwest Neigborhood Design	126

Figure: 33: Adams Street Redevelopment	127
Figure: 34: Flex House, Urban Design	130
Figure: 35: Typical City Block Redevelopment Options	131
Figure: 36: Centennial Park	137
Figure: 37: Water Tower Park	139
Figure: 38: Arbor Park	141
Figure: 39: Oak Park	143
Figure: 40: Pioneer Park	145
Figure: 41: Kirkpatrick Memorial Park	146
Figure: 42: Plum Creek Park	147
Figure: 43: Optimist Recreational Complex	155
Figure: 44: Existing Bicycle and Pedestrian Facilities	156
Figure: 45: Park Service Area Map, Lexington	160
Figure: 46: Sandoz Park Proposed Master Plan	168
Figure: 47: Sandoz Park Proposed Master Plan	167
Figure: 48: Kirkpatrick Memorial Park proposed Master Plan, Lexington	174
Figure: 49: Kirkpatrick Memorial Park proposed Master Plan Lexington	175
Figure: 50: Plum Creek proposed Master Plan, Lexington	177

Figure: 51: Plum Creek proposed Master Plan	178
Figure: 52: Trails Concept Map	185
Figure: 53: Neighborhood Green Street Section (Typical)	186
Figure: 54: Secondary Green Street Section (Typical)	186
Figure: 55: Primary Green Street Section	186
Figure: 56: Roadways within the study and the existing federal functional classification	192
Figure: 57: Average Daily Traffic Volumes	194
Figure: 58: Bicycle and Pedestrian Facilities	196
Figure: 59: Future Housing	203
Figure: 60: Job Growth	204
Figure: 61: Existing and Future Traffic Volumes	205
Figure: 62: Wayfinding Examples	212
Figure: 63: Potential Wayfing Map, Lexington	213
Figure: 64: Possible Truck Routes through Lexington	214
Figure: 65: Railroad Crossings	218
Figure: 66: Current Bike & Pedestrian map, Lexington	221
Figure: 67: Future Bicycle and Pedestrian System, Lexington	229





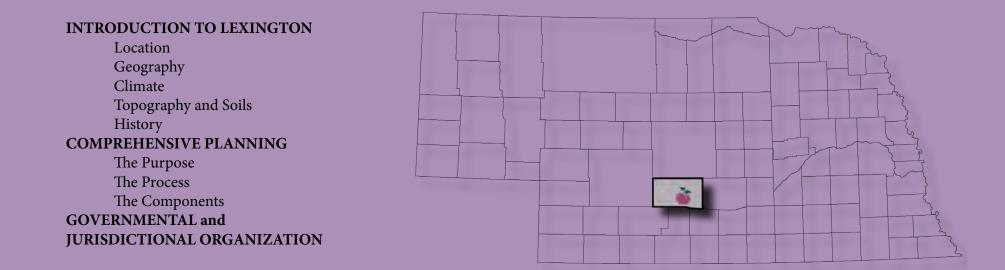


"The Lex-Plan 2013"



INTRODUCTION

"The Lex-Plan 2013"





Introduction

Lexington, one of the more diverse communities in the State of Nebraska, has shown a pattern of growth, and was Nebraska's sixth fastest growing city in the 2000 Census. While growth is necessary and a sign of prosperity for a city, it is also a challenge to manage that growth.

Cities that take the time to plan for and manage growth typically see a longer growth period and maintain their status as a desirable place to live.

With the development of this new Comprehensive Plan, referred to as "The Lex-Plan 2013," the City of Lexington continues to enhance their status as one of the best cities to live and work in Nebraska.

Location

Lexington is located in south central Nebraska on Interstate 80 about 40 miles west of Kearney, Nebraska, situated next to the Platte River. Residents have easy access to some of the Nebraska's best outdoor recreation, such as Johnson Lake about 10 miles south.

Lexington is the county seat of Dawson County and is located in the south

central part of the county. The community is connected with the major transportation corridors of the region, including U.S. Highways 283 and 30 and Nebraska State Highway 21. The Interchange of 283 and I-80 provides a direct link to major trading centers in the Midwest and points beyond. Omaha is located 222 miles to the northeast and Denver is 313 miles southwest of Lexington.

INTRODUCTION

Geography

Lexington is located at 40°46'46"N 99°44'38"W 40.77944°N 99.74389°W (40.779434, -99.743854).

According to the United States Census Bureau, the city has a total area of 4.51 square miles (11.69 km²), of which, 4.5 square miles (11.65 km²) of it is land and 0.01 square miles (0.03 km²) is water.

Climate

The temperature for Lexington and Dawson County is varied, ranging from an average low of 12.2 degrees during the month of January to an average high of 88 during the month of July. The average annual precipitation is 22 inches. The average snowfall in a year is 19 inches. The number of days with any measurable precipitation is 58 days and there is an average of 227 sunny days in Lexington.



Source: Nebraska Department of Roads, 2007

"The Lex-Plan 2013"

Topography and Soils

The terrain in the current corporate limits is mostly flat, lying in close proximity to the Platte River with the city's average elevation of 2,404 feet. The land to the north becomes level to gently rolling outside the corporate limits. Throughout Dawson County the terrain is quite diverse, ranging from level to hilly.

The soils in and around the area of Lexington are classified into four soil groups. The U.S. Department of Agriculture, Natural Resources Conservation Service, has identified the four soil groups, or associations, as Coxad-Hord Gosper-Cozad-Silver Association, Creek Association, Lex-Lawet-Gibbon Association, and the Gothenburg-Platte Association. Nearly the entire area within the Lexington city limits, as well as the central third of the two-mile planning jurisdiction, is included in the Gosper-Cozad-Silver Creek Association in which soils are described as "deep, nearly level, somewhat poorly drained to well drained, silty and loamy soils on stream terraces."







Sources: GIS Workshop and the City of Lexington website; Geological Survey for Department of Interior, Revised 1983

History

The location of Lexington is directly related to the Platte River where original settlers were attracted to and found potable water and strategic transportation corridors. The Union Pacific Railroad arrived in the area in 1866, but it was not until 1871 that Dawson County was formed.

Called Plum Creek by the original settlers, Lexington has a colorful and lively history. Lexington began as an early frontier trading post in 1860 when the Daniel Freeman family settled along the Oregon Trail near the Platte River. The trading post was prosperous, but not without problems.

PLUMCI

DAWSON CO Scale 600 feet 1 inch

Source: 1885 Atlas of Nebraska

Fort Kearny and the trading post was destroyed. and thousands of cattle roamed the free range. Fort Plum Creek was established near the ruins of the trading post later that same year. A cemetery A population boom between 1880 and 1885 is all that remains near the historic site today.

more than half a million Americans followed the nearby Oregon Trail until the completion of been laid, the Freemans moved north of the river incorporated in 1874 and designated the county

The Plum Creek Massacre took place August 7, established, many new settlers arrived in the area 1864, in the bluffs near town. These bluffs were -- including railroad workers and homesteaders regarded as one of the most dangerous areas on who came to farm the free land. Many large the way west. The Freemans were forced to flee to ranches were established along the Platte River

increased by more than a thousand people. Some of the residents decided that a new It is estimated that during those early years, name might help shake the town's rough-andtumble reputation, and enhance community development. The town's name was changed to the Union Pacific Railroad. When the tracks had Lexington in 1889. It's not clear why, but it may be partly in commemoration of the Battle of and named the town Plum Creek, which was Lexington during the Revolutionary War. The Union Pacific Railroad, the arrival of a group of seat of Dawson County. With the railroad settlers known as the Pennsylvania Colony, and construction of a bridge across the Platte River, stimulated more growth and made Lexington the center of activity in the area.

INTRODUCTION I exin g t o n

THE PURPOSE OF COMPREHENSIVE PLANNING

The Lexington Comprehensive Development Plan is designed to promote orderly growth and development for the City, provide policy guidelines, and enable citizens and elected officials to make informed decisions about the future of the City. The Plan acts as a tool to "Develop a road map or blueprint that guides the community through change as it occurs tomorrow and ten to twenty years from now."


The Comprehensive Development Plan will provide a guideline for the location of any future developments within the planning jurisdiction of Lexington. The Lexington Comprehensive Plan is intended to encourage a strong economic base so the goals of the city are achieved.

"The Lex-Plan 2013" will assist the community in evaluating the impacts of development, including economic, social, fiscal, and service, and encourage appropriate land uses throughout the jurisdictional area of Lexington. The Plan assists the city in balancing the physical, social, economic, and aesthetic features as it responds to private sector interests. Planned growth will make Lexington more effective in serving residents, more efficient in using resources, and able to meet the standard of living and quality of life every individual desires.

MISSION STATEMENT

The mission statement for Lexington is based upon various meetings and interactions throughout the planning process of updating the Comprehensive Plan. Such mission statement and a series of guiding principles lays the framework for the goals, objectives, and polices; and the development of the Future Land Use Plan.

"Lexington is a diverse and family oriented community bound together by shared values and a commitment to excellence where citizens, businesses and civic leaders are partners in building a quality environment to live, learn, and work."



The Comprehensive Planning Process

data collection phase including demographic designed to identify, assess, and develop actions the direction of the Comprehensive Plan information from the 2010 Census, information and policies in the areas of population, land use, Steering Committee. The steering committee obtained from city staff, public input, and field transportation, housing, economic development, was composed of members of City staff and data collection. Data is collected that provide a community facilities, and utilities. The the Planning Commission. snapshot of the past and present conditions of Comprehensive Plan contains recommendations recommendations by the Lexington Planning Lexington. Analysis of data provides the basis for that, when implemented, will be of value to the Commission were completed prior to adoption developing forecasts for future land-use demands City of Lexington and its residents. in the city.

of the city for the future.

The second phase of the planning process is the broad range of development policies and programs identified in the Lexington Comprehensive Plan development of general goals and objectives or are required to implement the Comprehensive is up to 20 years. However, the city should review policies, based upon the issues facing the City, Plan. "The Lex-Plan 2013" identifies the tools, the plan annually or bi-annually and update the and prioritized by the community though public programs, and methods necessary to fulfill document completely every ten to fifteen years, input. These are practical guidelines for improving the recommendations. Nevertheless, the or when a pressing need is identified. Updating existing conditions and guiding future growth. implementation of the development policies the Comprehensive Plan will allow the city to The Comprehensive Plan is a vision presented in contained within the Comprehensive Plan is incorporate ideas and developments that were not text, graphics, and tables that represent the desires dependent upon the adoption of the plan by the known at the time of the present comprehensive governing body, and the leadership exercised planning process. by the present and future elected and appointed officials of the city.

Comprehensive planning begins with the "The Lex-Plan 2013" represents a blueprint "The Lex-Plan 2013" was prepared under Review and of "The Lex-Plan 2013" by the Lexington City Council. The planning time period for achieving Implementation is the final phase of the process. A goals, objectives, programs, and developments

INTRODUCTION

"The Lex-Plan 2013"

COMPONENTS

Profile

Previous trends and current status

Envision

Community input and future plans

Achieve

Goals of what to achieve

Implement

Plans and policies

Comprehensive Plan Components

Nebraska State Statutes require the inclusion of certain elements in a Comprehensive Plan. A "Comprehensive Development Plan," as defined in Neb. Rev. Stat. § 19-903 (Reissue 1997), "shall consist of both graphic and textual material and shall be designed to accommodate anticipated long-range future growth."

"The Lex-Plan 2013" provides an emphasis on land use and transportation and is comprised of the following components:

Profile Lexington Envision Lexington Achieve Lexington Implement Lexington

Analyzing past and existing demographic, housing, economic, and social trends permits the projection of likely conditions in the future. Projections and forecasts are useful tools in planning for the future; however, these tools are not always accurate and may change due to unforeseen factors. Past trends may also be skewed or inaccurate, creating a distorted picture of past conditions. Therefore, it is important for Lexington to closely monitor population, housing and economic conditions that may impact the city. Through periodic monitoring, the city can adapt and adjust to changes at the local level. Having the ability to adapt to socio-economic change allows the city to maintain an effective Comprehensive Plan for the future, to enhance the quality of life, and to raise the standard of living for all residents in Lexington and its jurisdiction.

"The Lex-Plan 2013" records where Lexington has been, where it is now, and where it will likely be in the future. This is an information and management tool for city leaders to use in their decision-making process when considering future developments. The Comprehensive Plan is not a static document; it should evolve as changes in the land-use, population, or local economy occur during the planning period. This information is the basis for Lexington's evolution as it achieves its physical, social, and economic goals.

[INTRODUCTION] Comprehensive Plan - Lexington, Nebraska

Governmental and Jurisdictional Organization

The Lexington City Council, which is a board of elected officials including the Mayor, performs the governmental functions for the city.

The city may enforce zoning and subdivision regulations including building, electrical, plumbing, and property maintenance codes within its planning jurisdiction. The planning and zoning jurisdiction of Lexington, pursuant to Neb. Rev. Stat. § 19-901 through 19-933 (Reissue 1997), includes all of the incorporated portions of the city, including an established extraterritorial jurisdiction of two miles.

INTRODUCTION



[INTRODUCTION] Comprehensive Plan - Lexington, Nebraska

PROFILE

"The Lex-Plan 2013"

INTRODUCTION

DEMOGRAPHICS

Population Age Structure Migration Analysis Race Characteristics Population Projections

HOUSING

Age of Existing Housing Stock Housing Trends

ECONOMIC and EMPLOYMENT

Income Statistics Industry Employment Commuter Trends Sales and Fiscal Profile

PUBLIC FACILITIES and UTILITIES

Community Facilities Parks and Recreational Facilities Educational Fire and Police Protection City Buildings Communication Facilities Health Facilities Public Utilities Energy Component

NATURAL and ENVIRONMENTAL CONDITIONS Soils

Slope Floodplain

EXISTING LAND USE

Existing Land Use Categories Land Use Analysis

Airport Overlay





INTRODUCTION

In order to foster robust communities, cities must continually evaluate both its past trends and existing facilities. The *Profile* Section of the "*The Lex-Plan 2013*" focuses on characteristics that create Lexington. Current demographics, economic climate, housing stock, and public facilities play a vital role in the future of a community. The following data will help derive solutions to future issues that may hinder Lexington's growth and economic development. The City of Lexington and its two-mile jurisdiction will remain pivotal to the surrounding economies and job creation in Dawson County. Officials, private citizens, and businesses can use this comprehensive plan update as a reference to its future needs. These needs can be achieved through long term planning and budgeting. Lexington's commitment to community improvement can greatly improve the lives and well-being of the entire community. Promoting Lexington and its diverse community can be achieved with both private and public methods. For example, the estimated population may desire more diversity of housing options and job opportunities. Promotion of such diversity allows the city to become more stable while providing services and education.



The *Profile* Section gives findings in the following sections:

Demographics, Housing, Economic and Employment, Public Facilities and Utilities, Natural Environment, and Existing Land Use.



"The Lex-Plan 2013" PROFILE

PROFILE

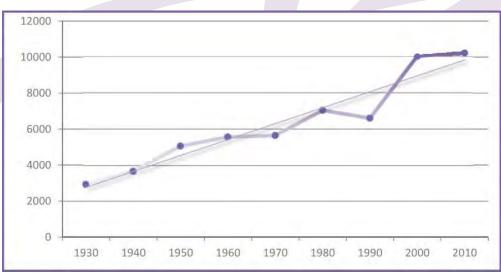
DEMOGRAPHICS

Population is the driving force behind housing, local employment, economic, and the fiscal stability of the community. It is important for the community to understand where it has been, where it is, and where it appears to be going. Population statistics aid decision-makers by painting a picture of the community. Historic population conditions assist in developing demographic projections, which in turn assist in determining future housing, retail, medical, employment and educational needs within the community. Projections provide an estimate for the community, from which to base future land-use and development decisions. However, population projections are only an educated calculation for the future, and unforeseen factors can significantly affect those projections.

Population Trends and Analysis

Table 1 and Figure 1 show the historical population trend of Lexington from 1930 to the present. Lexington's largest growth periods took place in the decades of 1940, 1970, and 1990. Lexington has sustained this growth to remain the largest community in Dawson County.

lexington



Historical Population Trends Lexington, Nebraska 1930-2010							
Year	Population	Change	Percentage				
1930	2,962	na	na				
1940	3,688	726	20%				
1950	5,068	1,380	27%				
1960	5,572	504	9%				
1970	5,654	82	1%				
1980	7,040	1,386	20%				
1990	6,601	(439)	-7%				
2000	10,011	3,410	34%				
2010	10,230	219	2%				

Source: US Census

Table 1: Population Trends, Lexington

Figure 1: Historical Population Trends, Lexington

Population Trends and Analysis (con't)

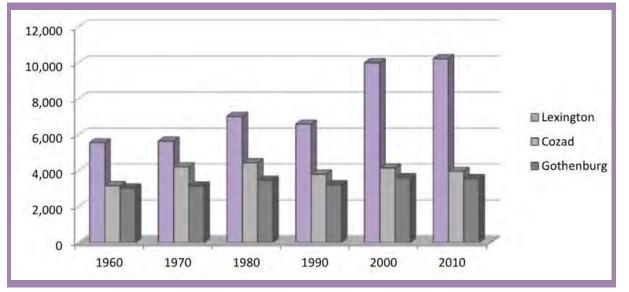


Figure 2: Population Comparison with Dawson County cities

Figure 2 shows a visual representation of the historical population of the previous 50 years within Dawson County. It can be seen that Lexington's growth had increased the 1970s with a brief dip in the 1980s. However, Lexington responded to this loss of population by having its largest growth in the 1990s and continues to influence in Dawson County.

Table 2 compares its population growth of Lexington to Dawson County and the larger cities of Cozad and Gothenburg over the past forty years. This information provides an understanding of the county's long term population trends. The decade of 1970 showed an increase for Dawson County while the 1980s revealed an overall decrease for both the cities and the county. Lexington's population in 2010 was 10,230 persons, which was an increase of 3,629 persons, or 55%, since 1990. The large population growth in the 1990s has elevated Lexington to remain above its contemporaries in 2010. Within the same time period, Dawson County's population increased by 22.0%; with all communities and incorporated areas increasing their population by 4,386. The table also shows that Cozad lost 4.5% of its population between 2000 and 2010.

PROFILE

Community	1970	1980	% Change 1970 to 1980	1990	% Change 1980 to 1990	2000	% Change 1990 to 2000	2010	% Change 2000 to 2010
Lexington	5,654	7,040	24.5%	6,601	-6.2%	10,011	51.7%	10,230	2.2%
Cozad	4,225	4,453	5.4%	3,823	-14.1%	4,163	8.9%	3,977	-4.5%
Gothenburg	3,158	3,479	10.2%	3,232	-7.1%	3,619	12.0%	3,574	-1.2%
Dawson County	19,467	22,304	14.6%	19,940	-10.6%	24,365	22.2%	24,326	-0.2%
Source: U.S. Censu	us and Ame	erican Fac	ctfinder						

Table 2: Population Comparison, Dawson County cities

"The Lex-Plan 2013"

PROFILE

Age Structure Analysis

Age Structure analysis will interpret what a city is experiencing within its age groups. It is necessary to research this information to effectively plan. An age cohort breaks down the overall population into five year spans which a community can evaluate its development. The past or present growth of particular age cohorts must be taken into consideration. The child-bearing age cohorts are typically an important factor because they supply the natural growth of a community's population. When evaluating the age cohorts of 20 to 44, the growth of the community may be naturally higher. On the other hand, if the large, younger cohorts maintain their relative size, but do not increase the population as expected, they will, as a group, tend to strain the resources of an area as they age. Communities must also take into account the population that is growing in place. If a community has a large retired population, it may need to invest and supply adequate assistance and available care. Budgeting and future investment can be altered to correct for deficiencies and avoid overspending.

The 2010 Age Cohort Chart visualizes the population within Lexington. The two youngest cohorts are shown to be the largest. The 0-4 age range has 546 boys and 447 girls while the second largest cohort of 5-9 has 479 boys and 461 girls for a total of 940 children.

As Figure 3 shows, the school system may become the focus of the community. Difficulties may arise with a continued growth of the school aged population and possibly create a strain on public funds if not planned properly. This figure is for visual purposes and a more detailed table follows.

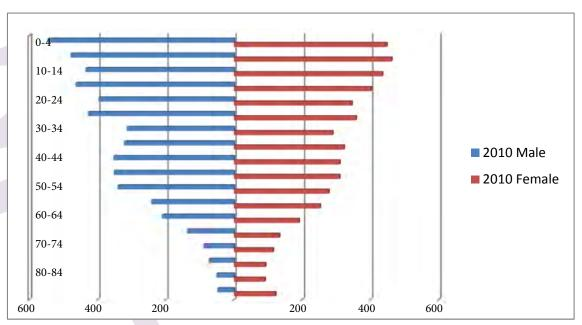


Figure 3: 2010 Age Cohort Chart, Lexington

Age Structure Analysis (con't)

Table 3 compares Lexington's Age Cohorts from 2000 and 2010. One method of analyzing cohort movement in a population involves comparing the same age cohort ten years later. For this example, the 0-4 Age Cohort in the year 2000 becomes the 2010s 10-14 Age Cohort. This helps reveal trends within a community as they age. The analysis of the Child Bearing Age Cohort shows this age cohort decreased slightly from 2000 to 2010 by 4%. A positive change in the age cohort would suggest that a particular cohort experienced an in-migration. If an age cohort has a decrease within an age cohort, it would suggest out-migration. In this analysis of Lexington's age cohort between 2000 and 2010, each age cohort had varying degrees of out-migration. The largest cohorts that lost the most population were the 35 to 39 and 40 to 44 with 146 and 148 respectfully.

2000 Age Cohort	2000 Male and Female	2000's % of Total	2010 Age Cohort	2010 Male and Female	2010's % of Total	2000-2010 Cohort Change	% Change
			0-4	993	9.7%		
			5-9	940	9.2%		
0-4	1,021	10.2%	10-14 <u>(0-4 in 2000)</u>	870	8.5%	-151	-14.8%
5-9	915	9.1%	15-19	866	8.5%	-49	-5.4%
10-14	859	8.6%	20-24	742	7.3%	-117	-13.6%
15-19	791	7.9%	25-29	785	7.7%	-6	-0.8%
20-24	694	6.9%	30-34	603	5.9%	-91	-13.1%
25-29	790	7.9%	35-39	644	6.3%	-146	-18.5%
30-34	811	8.1%	40-44	663	6.5%	-148	-18.2%
35-39	747	7.5%	45-49	661	6.5%	-86	-11.5%
40-44	722	7.2%	50-54	618	6.0%	-104	-14.4%
45-49	582	5.8%	55-59	495	4.8%	-87	-14.9%
50-54	473	4.7%	60-64	401	3.9%	-72	-15.2%
55-59	304	3.0%	65-69	270	2.6%	-34	-11.2%
60-64	256	2.6%	70-74	203	2.0%	-53	-20.7%
65-69	234	2.3%	75-79	166	1.6%	-68	-29.1%
70-74	233	2.3%	80-84	141	1.4%	-92	-39.5%
75-79	204	2.0%	85+	169	1.7%	-35	-17.2%
80-84	176	1.8%		10,230			
85+	199	2.0%					
	10,011						

Table 3: Cohort Analysis, Lexington, 2000 - 2010



lexington



PROFILE

Age Cohort Comparison

Table 4 uses the same information as Table 3, however this comparison does not track the age cohorts as they age but evaluates each decade's age cohort to one another. The shift in Lexington's population percentages can found in this table. As collective groups, the older population and school-aged population experienced different migrations. In 2000, the 0-19 Age Cohorts had a total of 3,586 people and the same corresponding cohort decreased to 3,469 people. However, the numbers can be deceiving. With a large 0-9 cohort from 2000 and the continued births within that ten year period, the school aged children gained 35.8% to 38.9% of Lexington's 2010 population. In 2010, this age cohort decreased in size to 679 people as well as decreasing its percentage to 6.7%. A surprising in-migration of 481 people can be found between 50 to 64 age cohorts who each gained at least 145 people.

Table 4: Age Cohort Comparison, Lexington

Age Distribution

Table 5 for Age Distribution simplifies the change in demographics and the composition of Lexington's population over the past decade. The age ranges combine different age cohorts together. The age cohort for 20 to 29 totaled 1,527 or 15% of the 2010 population. Combined with the 0-19 age cohort, Lexington had 50.8% of its population under the age of 30. This helps to create a vibrant community and a steady labor force. Focusing education costs and providing training can help Lexington grow in the future.



Age Groups	2000	2010	Change	% Change
Under 19	3,586	3,669	83	2.3%
20-29	1,484	1,527	43	2.9%
30-39	1,558	1,247	-311	-20.0%
40-54	1,777	1,942	165	9.3%
55-64	560	896	336	60.0%
65 +	1,046	949	-97	-9.3%
U.S. Census	2010			

Table 5: Age Distribution, Lexington

There are a number of reasons why people migrate in or out of a city. Communities sometimes experience loss to the age cohorts between 20 to 24 age cohort due to post-secondary education or in search of employment if jobs are unavailable. Other possibilities can be family related decisions to move in or out of a community. In this age distribution table, the 30 to 39 age groups lost the most relative population in 2010 at 20%. Similar to the 50 – 64 age cohort in the previous comparison, the distribution between 55 and 64 years of age experienced a 60% increase with 336 in-migration.



"The Lex-Plan 2013"

PROFILE

Race Characteristics

Another important factor in Lexington's population is the racial composition of the overall population. The following table shows the changes in Lexington's racial composition from 1990 to 2010.

Dece	1990		2000		2010		1990-2010
Race	Number	% of Total	Number	% of Total	Number	% of Total	% Change
White, not Hispanic	6,231	94.39%	4,635	46.30%	3,174	31.03%	-63.37%
Black	3	0.05%	32	0.32%	649	6.34%	6.30%
American Indian and Alaskan Native	27	0.41%	76	0.76%	34	0.33%	-0.08%
Asian and Pacific Islander	10	0.15%	103	1.03%	130	1.27%	1.12%
Other, not Hispanic	1	0.02%	5	0.05%	14	0.14%	0.12%
Two or more races			39	0.39%	46	0.45%	0.45%
Hispanic or Latino Origin	*329	1.64%	5,121	51.15%	6,183	60.44%	55.46%
Total Population	6,601	100%	10,011	100%	10,230	100%	

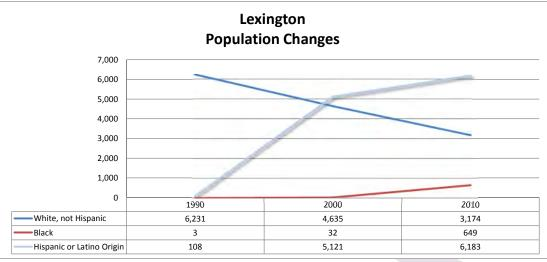
Source: U.S. Census

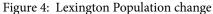
Table 6: Racial Composition Trends, 1990 to 2010

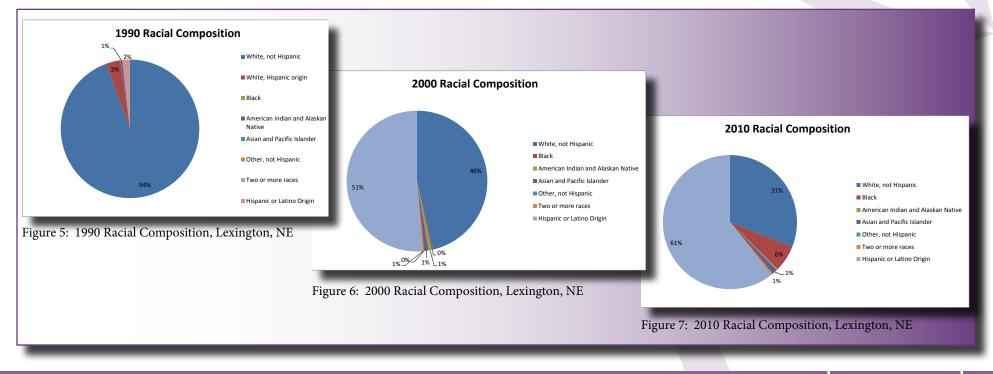
* 1990 Census Category White, Hispanic origin is included into the Hispanic or Latino population

Table 6 illustrates Lexington's changing demographics within the community. As Lexington continues to grow and change, its population and the needs of its citizens will be met.

If Lexington experiences another large population growth, that growing demographic will drive the housing markets with its own particular needs. In the following the projections, the current population will continue to increase and the racial composition will change. The job and housing markets must be available to keep this growing population in Lexington.







lexington

Population Projections

Projecting populations is the important factor in future decision. The complex process includes many variables and trends within a community. Future populations are projected with the assumption that a stable local economy as well as social structure trends. Due to the nature of projections, it will be very important to update with continual adjustments and reevaluation to ensure the population's immediate needs are being met.

Age Cohort Survival Projection

The Age Cohort Survival projection uses a mixture of mortality rate and birth rate of each population. This graph shows the five changes of how the city of Lexington may look in the future, beginning with the 2010 Age Cohorts. The child-bearing age cohorts are used to tabulate the estimated number of birth through five year periods as well. When these statistics are factored, a trend appears from the age cohorts of 2010s 0 to 19 cohorts. As this group ages, it can be shown that an additional population for each cohort is found in the following 5 year period.

It can become very important for the city of Lexington as this cohort ages through the school system, into the workforce, and of child bearing age. As shown in the 2035 cohort survival projection, each cohort from 0-34 has over one thousand residents in it. As stated above, Lexington can experience unforeseen economic and social changes that can affect the varying amounts of migration over the next twenty years. Housing preferences as well as demand can also change with any changing population. If Lexington is successful in keeping its population, the following cohort survival graph shows Lexington's growth into 2035. It will be unlikely to reach this population.

PROFILE

Age Cohort Survival Projection

Age Cohort	2010	*2015	Population Change	*2020	Population Change	*2025	Population Change	*2030	Population Change	*2035	Population Change
0-4	993	936	-57	978	42	1,112	134	1,315	203	1,546	231
5-9	940	1,099	159	1,043	-56	1,090	47	1,239	149	1,465	226
10-14	870	1,146	276	1,341	195	1,266	-75	1,322	57	1,504	181
15-19	866	1,020	154	1,343	324	1,572	229	1,483	-89	1,550	66
20-24	742	1,042	300	1,221	180	1,615	394	1,894	279	1,773	-121
25-29	785	542	-243	762	220	892	130	1,181	289	1,386	205
30-34	603	681	78	470	-211	661	191	774	113	1,025	251
35-39	644	834	190	937	103	647	-290	904	256	1,066	162
40-44	663	820	157	1,056	236	1,192	136	823	-369	1,155	333
45-49	661	722	61	892	170	1,152	260	1,297	145	896	-401
50-54	618	682	64	745	63	920	175	1,188	268	1,338	150
55-59	495	636	141	698	62	757	59	939	182	1,202	263
60-64	401	438	37	556	118	611	55	665	53	823	158
65-69	270	421	151	459	38	584	125	642	58	698	56
70-74	203	303	100	472	169	515	43	655	140	720	65
75-79	166	193	27	287	94	446	159	489	43	615	126
80-84	141	178	37	207	29	310	102	483	173	526	44
85+	169	110	-59	140	30	163	23	243	81	379	136
Totals	10,230	11,803	1,573	13,609	1,805	15,506	1,898	17,538	2,031	19,667	2,129

Source: JEO Consulting, 2013

PROFILE

Table 7: Projection Age Cohort Survival



PROFILE

Population: Linear Projections

With the exception of the 1980s, Lexington has continued to see growth within the past 80 years. Lexington's population projections of a low, medium, and high determine how the community allocates its funds. This also gives the community a population range to prepare for the next twenty years. The following Tables with visual graphs were created by JEO Consulting Group.

LEXINGTON, NEBRASKA

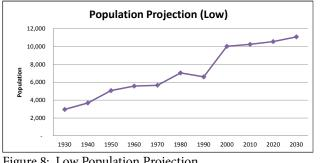
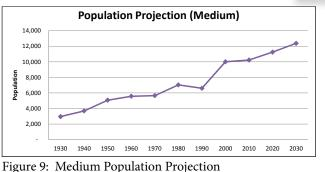


Figure 8: Low Population Projection

Lexington, Nebraska						
2010-2030						
Year	Population	Change	Percentage			
2010	10,230	219	2%			
2020	2020 10,537 307 3.0%					
2030 11,064 527 5.0%						
Source: US	Source: US Census, JEO Consulting Group, Inc.					

Table 9: Low Population Projection



Lexington, Nebraska						
2010-2030						
Year	Population	Change	Percentage			
2010	10,230	219	2%			
2020	2020 11,253 1,023 10.0%					
2030	12,378	1,125	10.0%			
Source: U	Source: US Census, JEO Consulting Group, Inc.					

Table 10: Medium Population Projection

	Lexington, Nebraska								
	1930-2030								
Year	Population	Change	Percentage						
1930	2,962	na	na						
1940	3,688	726	20%						
1950	5,068	1,380	27%						
1960	5,572	504	9%						
1970	5,654	82	1%						
1980	7,040	1,386	20%						
1990	6,601	(439)	-7%						
2000	10,011	3,410	34%						

Table 8: Lexington Historical Growth

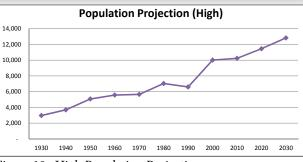


Figure 10: High Population Projection

Lexington, Nebraska						
2010-2030						
Year	Population	Change	Percentage			
2010	10,230	219	2%			
2020	11,458	1,228	12.0%			
2030	12,833	1,375	12.0%			
Source: U	IS Census, JEO	Consulting Gr	oup			

Table 11: High Population Projection

HOUSING PROFILE

This section of the Lexington's statistics turns its attention to housing. The current housing stock and housing options available play an important role in the lives of its residents. Analyzing the following data will help evaluate the future needs of the community. When examining the current housing, it will clarify any deficiencies that exist for the safety and well being of its residents and helping to provide affordable housing options in the future. The composition of the current housing units will be helpful to determine the necessary supply of future housing types. The City of Lexington will continue to plan into the future and meet its residents' need.

Many factors come to play in assessing housing stock. Growth within communities creates an imbalance of supply and demand in housing options. The population, employment, and housing needs of a city are consistently changing. However, patterns do exist. The following analyzed information will demonstrate Lexington's past trends and changes. The future projections will be drawn from this analysis and information. Employment does play an important factor in determining the amount and type of housing stock. Location of one's workplace and salary can drive the local real estate market. Finally, Lexington's housing options will ultimately be determined by the combination of land use policies and the residents' choices of housing types. The following tables and figures are intended to assist with determining future housing needs and develop policies designed to accomplish the housing goals of Lexington.



[HOUSING] Comprehensive Plan - Lexington, Nebraska

PROFILE

I C X 1 n C t O n [HOUSING] Comprehensive Plan - Lexington, Nebraska

PROFILE

Age of Existing Housing Stock

An analysis of the age of Lexington's housing stock reveals a number of things about the population and economic conditions of the past. It can tell the history of a city and the pride of its residents for its culture and traditions. The age of the existing housing stock can show how much rehabilitation efforts are necessary while determining the need for new construction. Examining the housing stock is important in order to understand the overall quality of housing and the quality of life in Lexington.



Age of Housing Stock 800 700 600 500 400 300 200 100 1960 to 1980 to 2000 to 1939 or 1940 to 1950 to 1970 to 1990 to earlier 1949 1959 1969 1979 1989 1999 2010 Figure 11: Age of Housing Stock, Lexington, 2010

The most recent information shows that 604 existing houses or 17.8% of the housing stock were built before 1939. The houses built in 1959 or earlier represent 41.9% of Lexington's existing housing stock. These properties may need to be reevaluated for safety purposes and remodeling needs. Through other agencies there may also be a possibility of energy efficiency programs.

The largest decade represented in Figure 11 shows that there are currently 757 buildings were built in the 1970s. Combined with the 1980 to 1989 housing stock, it represents 34.5% of the Lexington housing. This portion of the housing stock should continue to provide safe housing in the near future. After 1990, the building of new construction within Lexington's housing stock declined even while experiencing its most recent growth period. This time period will be examined in the following section of housing trends.

25

Selected Characteristics	1990	2000	2010
Population	6,601	10,111	10,230
Persons in Households	6,573	9,733	10,093
Persons in Group Quarters	28	278	137
Persons per Household - Owner		3.20	3.32
Persons per Household - Renter		3.04	2.93
Persons per Household	2.52	3.14	3.17
Total Housing Units	2,838	3,222	3,403
Occupied Housing Units	2,610	3,095	3,180
Owner-occupied units	1,726	1,978	1,991
Renter -occupied units	884	1,117	1,189
Vacant Housing units	228	227	223
Owner-occupied vacancy rate		1.40	1.60
Renter -occupied vacancy rate		10.80	8.50
Single Family units	1,830	2,237	2,320
Duplex/Multiple-family units	183	NA	NA
Mobile Homes, trailer, other	1,647	275	NA
Median Contract Rent			
Lexington	296	358	586
Dawson County	288	331	582
State of Nebraska	348	412	534
Median Value of Owner-Occupied Units			
Lexington		\$61,900	\$84,700
Dawson County		\$64,100	\$85,400
State of Nebraska		\$88,000	\$125,400

Source: U.S. Census, Census of Population and Housing , 1990, 2000, and 2010; 2011 American Community Survey 5 Year Estimates

Table 12: Housing Trends, Lexington, 1990 - 2010

PROFILE

Housing Trends

Housing trends can reveal a great deal of information about the different population groups within Lexington. Table 12 gives vital information on how Lexington has grown, is currently comprised, and direction(s) the community may anticipate in the future.

The Housing Trends table shows 223 vacant housing units. The 2010 vacancy rates is determined by the number of units not occupied at the time of the Census survey. The number of available housing units combined with a 8.5 renter-occcupied vacancy rate would suggest that the majority of housing available were rental units.

This helps understand Lexington's housing needs. A larger family may desire to buy or rent a 3 or 4 bedroom unit which Lexington's current housing may not have available.



[HOUSING] Comprehensive Plan - Lexington, Nebraska

PROFILE

"The Lex-Plan 2013"

Ownership and Rental Properties

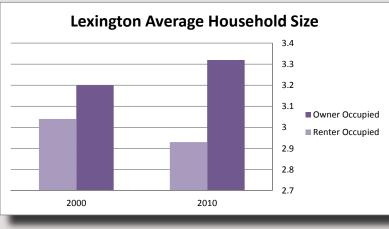



Figure 12: Tenure Trend, Lexington 2000 - 2010

As noted in Table 12, the average household size is enlarging for owner-occupied housing and decreasing slightly for rental properties. The following Figures 12 and 13 illustrate the Tenure difference in owner-occupied housing and renteroccupied housing within the previous decade.





The ownership has declined since 1990 from 66.1% to 62.6%. while the rental population has increased from 33.9% to 37.4%. If the rental population continues to rise, new housing stock may need to constructed. More detailed information may be needed if it becomes apparent that there is an issue with the costs of owning a house and wages within the community. This may also mean that the preferred housing stock is becoming rental as well.

[HOUSING] Comprehensive Plan - Lexington, Nebraska

Persons per Household, 2010				
Lexington, Nebraska				
2010 Total:	3,180			
1-person household	703			
2-person household	829			
3-person household	443			
4-person household	460			
5-person household	335			
6-person household	203			
7-or-more-person				
household	207			

Table 13: Persons per Household, Lexington 2010

Table 13 indicates Lexington's current household sizes. This table looks at the composition of Lexington's household sizes that must utilize both larger homes and individual living units. Smaller households are shown with 22.1% in single person households and 26.1% in two-person housing stock.

The family oriented population is well represented in Table 13. Lexington's family households consist of 73% of total households in 2010. This percentage is consistent with slight increases from 70.1% in 1990 and 72.3% in 2000. With 745 households with 5 or more persons, 23.4% of



these households will continue to require a larger in the Lexington's housing market. sized housing stock. The residents will choose their preferred housing choices based on the size required.

Family Households have increased by three percent over the past twenty years from 1,830 to 2,320 households. In 2010, family households increased to 73% and the average family average size changed to 3.7 per household. Of the 860 non family households in 2010, 86% or 703 housing units were occupied by a single renter. Table 13 helps to show the wide variety of new construction that will continue to be important

The Lexington Housing Authority provides housing assistance to low income residents. They charge rent based upon a tenant's income. For example, the Eastlawn Apartments allow for senior low income housing through the HUD federal program. The Lexington Housing Authority recently completed Legend Oaks, a 21-unit project that utilize tax credits to provide housing for low to moderate income ranges. It is a good example of public and private sectors working together to provide for its residents.

PROFILE

PROFILE

Future Housing Projections

Lexington Housing Projecti	ons for 2020	LOW	HIGH
Additional Population	2010 to 2020	716	1,228
Additional Households Needed	Renter	244	419
	Owner	216	370
	Total	450	789

Source: JEO Consulting Group, 2013 Table 14: Lexington Housing Need Projections for 2020

2020 Total Population Projection Ownership Rental 4.469 4.269 6.989 6.677 Low High

Figure 14: 2020 Projections, Populations of owners and renters

type may continue to change if demographics dilapidated or dangerous housing.

As shown here, the current housing stock cannot The expected housing needs were determined with recent housing trend changes. Along with prior meet demand, and additional units will be added. population projections from the Demographic section, it is possible to estimate the amount of However, the demands of the preferred housing housing stock needed to match Lexington's growth for the next ten and twenty years.

continue to shift toward more rental properties. By using the 2010 U.S. Census per household ratios for Lexington, it allowed projection of estimates In addition to the resident's preferred housing for the possible number of households with the most current change in Lexington's market demand. type, Lexington may begin to experience the To supply a growing community, Lexington would be expected to prepare for roughly an additional loss of their older housing stock within the next 600 housing units per decade. This argument can be made by looking at the low or modest projection twenty years. This would increase the amount of of growth along with the possibility of replacing part of the 41.9% of housing that was constructed new construction needed. This projected housing before 1960. To further the housing projections, the previous table broke into the estimated new data did not take into account the need to replace owner-occupied and renter-occupied units needed. By looking back at the increasing average size of family households, it would make sense to build a portion of the new housing stock, whether to sell or rent, to accommodate 4-member families. Keep in mind, the rental population had increase slightly but with fewer renters per unit. Housing trends will have to be continually monitored for the demands of renters as well as buyers.

[HOUSING] Comprehensive Plan - Lexington, Nebraska

Future Housing Projections

Lexington Housing Projecti	ons for 2030	LOW	HIGH
Additional Population	2020 to 2030	766	1,375
Additional Households Needed	Renter	261	469
	Owner	231	414
	Total	492	883

Source: JEO Consulting Group, 2013

Table 15: lexington Housing Need Projections for 2030

2030

Figures 14 and 15 show the Owner versus Renter composition of the projected populations of 2020 and 2030. These graphs show the proportion of renters to owners. The lower and modest projection does not seem to make a dramatic change. However, Lexington has experienced a large population growth in recent years. If that reoccurs, the high population and housing projection will be addressed through the future land use policies established within this comprehensive plan. The City of Lexington will be able to manage and enhance the quality of living for its residents as well as the extraterritorial jurisdiction.

PROFILE

2030 Total Population Projection Ownership Rental

5.133

7,700

High

Figure 15: 2030 Projections, Populations of owner and renters



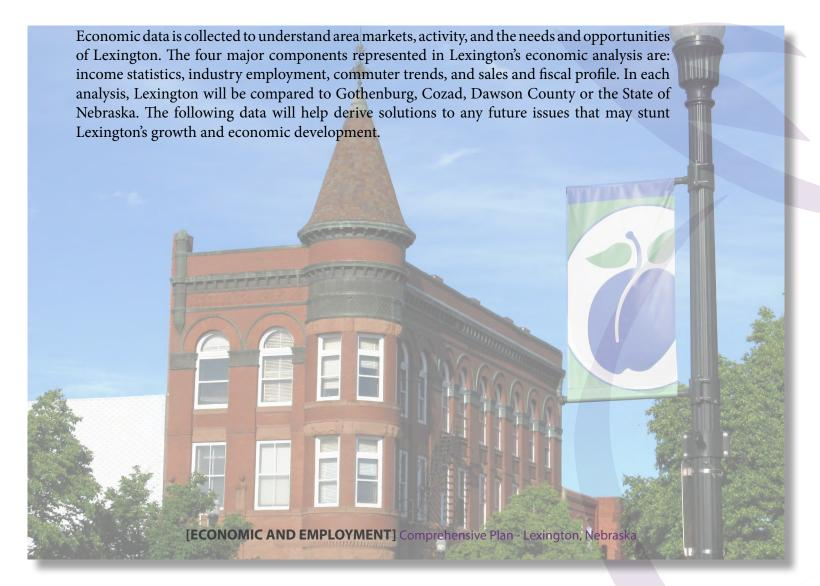
4,378

6,568

Low

[HOUSING] Comprehensive Plan - Lexington, Nebraska

PROFILE ECONOMIC AND EMPLOYMENT



Income Statistics

Median Household Income				
2011 American Community Survey				
Location 2011 Estimate				
Dawson County \$45,038				
Cozad \$44,4				
Gothenburg	\$46,250			
Lexington	\$42,540			

Table 16: Median Household Income,Lexington 2011

Income statistics for households are important for determining the earning power of households in a community. The most recent statistics available is in the form of estimates generated by the American Community Survey. Table 16 is based on the 2007 - 2011 American Community Survey. This five year survey represents estimates taken from roughly three and a half million housing units per year. It is a critical element in the Census Bureau's decennial census program.

Later in this economics section, there is more detailed sales tax information that also compares these three cities and Dawson County. Table 16 shows Lexington in comparison to median household incomes of the surrounding urban clusters of Gothenburg and Cozad.

Household Income Lexington, NE 2010			Household Income State of Nebraska 2010	
Household Income Range	Households	Percentage	Households	Percentage
Total households	3,030		711,771	
Less than \$10,000	173	6%	45,312	6%
\$10,000 to \$14,999	277	9%	41,617	6%
\$15,000 to \$24,999	511	17%	81,800	11%
\$25,000 to \$34,999	325	11%	83,307	12%
\$35,000 to \$49,999	566	19%	108,311	15%
\$50,000 to \$74,999	658	22%	146,702	21%
\$75,000 to \$99,999	317	10%	90,871	13%
\$100,000 to \$149,999	187	6%	76,556	11%
\$150,000 to \$199,999	16	1%	19,998	3%
\$200,000 or more 0		0%	17,288	2%
Median household income (dollars)\$40,216			\$49,342	
Mean household income (dollars)	\$46,724		\$62,707	

Table 17: Household Incomes, Lexington and State of Nebraska, 2010

Table 17 shows that 40% of the Lexington's incomes or 1,324 jobs received an income between \$35,000 and \$74,999 in spite of trailing Nebraska's 2010 ACS Estimates of \$49,342 per household income, the percentage of \$35,000 to \$75,000 slightly favors Lexington. The State of Nebraska recaptured this deficiency with a higher percentage of top earners despite having a large number of households with incomes less than \$10,000.

Table 18 will shows household income levels for Lexington with decennial census in comparison to the State of Nebraska. This data is reviewed to determine whether households experienced income increases at a rate comparable to that of the State of Nebraska. The following chart breaks down the household income in price ranges for further review.



"The Lex-Plan 2013"

PROFILE



Income Statistics

Table 17 show Lexington had a median income of \$40,216 in 2010. The earning brackets of Lexington's 2010 Household Incomes is found in Figure 16.

Table 18 shows a historical trend from 1990 to 2010 to show the relative increase that the state experienced. Due to inflation and the inevitable rise in cost, it is expected to have an increase in the household income. When using the inflation formula, the buying power of \$22,988 salary in 1990 is equal to \$38,352 in 2010.

Но	usehold Income Lexington, NE	Household Income Trend State of Nebraska	
	1990 to 2010	1990 to 2010	
		Median Household	
Year	Households	Income	Nebraska
1990	2,610	\$22,988	\$26,016
2000	3,101	\$38,098	\$39,250
2010	3,030	\$40,216	\$49,342
2000 to 2010	-2.34%	5.27%	20.45%
1990 to 2010	2010 13.86% 42.84%		47.27%

Table 18: Household Income Trends, Lexington and Nebraska, 1990 to 2010

[ECONOMIC AND EMPLOYMENT] Comprehensive Plan - Lexington, Nebraska

Per Capita Personal Income

A more recent increase of economic activity for Dawson County as well as the State of Nebraska can be observed with an increase toward the national average for Per Capita Income. Since the national recession began in 2008, the years of 2009 to 2011 have seen an increase for Dawson County from 75% in 2009 to more than 80% in 2011. The state of Nebraska has fared better than national average in 2011 with over 100% of the nation's average. To look at the more recent statistics, Table 19 shows 2010 and 2011.

	Per Capita Personal Income (PCPI)						
	Comparison						
Location	2010 PCPI	2011 PCPI	2011 Increase				
Dawson County	\$30,554	\$33,320	8.30%				
Nebraska	Nebraska \$39,224 \$42,450 7.60%						
U.S.	\$39,731	\$41,560	4.40%				
Source: Bureau of E	Source: Bureau of Economic Activity						

Table 19: Per Capita Income Comparison, Lexington



Table 19 reiterates the previous decade of economic growth for Dawson County and Nebraska. Between 2010 and 2011, they both surpassed the nation's compound annual growth rate. Dawson County had a compound annual growth rate of Per Capita Personal Income at 3.4 percent. Nebraska's compound annual growth rate of Per Capita Personal Income was 3.6 percent over the same time period which exceeded the national rate of 2.9%.



[ECONOMIC AND EMPLOYMENT] Comprehensive Plan - Lexington, Nebraska

PROFILE

lexington

Employment by Industry	
Lexington, NE	
2010	
INDUSTRY	People
Civilian employed population 16 years and over	4,835
Agriculture, forestry, fishing and hunting, and mining	211
Construction	287
Manufacturing	2,052
Wholesale trade	215
Retail trade	473
Transportation and warehousing, and utilities	99
Information	43
Finance and insurance, and real estate and rental and leasing	164
Professional, scientific, and management, and administrative and waste management services	161
Educational services, and health care and social assistance	400
Arts, entertainment, and recreation, and accommodation and food services	403
Other services, except public administration	279
Public administration	48

Table 20: Employment by Industry, Lexington, 2010

Industry Employment

Breaking down the employment by industry determines the key components of their labor force. This section indicates the type of industry comprising the local economy, as well as identifying particular occupations that employs Lexington's residents. Table 20 shows employment sectors and the size of each industry for Lexington.

Of the 4,835 people over the age of 16, the largest industry was manufacturing with 2,052 people, and the next largest work force is found in the Retail Trade industry with 473 people.

Top Employment Comparison

For comparison, the following lists by industry rank compares Lexington's 2010 employment per industry to that of Dawson County as well as the State in the 5-year American Community Survey taken between 2007 to 2011.

The top five employment sectors for Lexington in 2010 were: The top five employment sectors for Dawson County in 2010 were: 42.4% Manufacturing 27.8% Education services, etc 14.9% 9.8% Education services, etc Retail 10.2% 8.3% Agriculture, forestry, etc. Arts, entertainment, etc. 9.0% 8.3% Construction Construction 5.9% 7.4% **LEXINGTON DAWSON COUNTY** The top five employment sectors for State of Nebraska in 2010 were: Education services, etc 23.3% Retail 11.6% Manufacturing 10.7% Professional, scientific, etc. 8.1% Arts, entertainment, etc. 7.6% STATE OF NEBRASKA



[ECONOMIC AND EMPLOYMENT] Comprehensive Plan - Lexington, Nebraska

"The Lex-Plan 2013"

PROFILE

Lexingt	Lexington, NE					
TRAVEL TIME TO WORK	2000	Percent	*2011 ACS	Percent		
Workers that did not work at home	3,968	100.0%	4,440	100%		
Less than 10 minutes	1,929	48.6%	1,834	41.3%		
10 to 14 minutes	1,094	27.6%	1,563	35.2%		
15 to 19 minutes	324	8.2%	346	7.8%		
20 to 24 minutes	290	7.3%	151	3.4%		
25 to 29 minutes	37	0.9%	75	1.7%		
30 to 34 minutes	107	2.7%	178	4.0%		
35 to 44 minutes	45	1.1%	67	1.5%		
45 to 59 minutes	80	2.0%	102	2.3%		
60 to 89 minutes *(60 minutes or more 2011 ACS)	38	1.0%	124	2.8%		
90 or more minutes	24	0.6%	0	0.0%		
TIME LEAVING HOME TO GO TO WORK	2000	Percent	*2011 ACS	Percent		
TIME LEAVING HOME TO GO TO WORK Workers who did not work at home	2000 3,968	Percent	*2011 ACS 4,440	Percent		
		Percent		Percent 4.2%		
Workers who did not work at home		Percent 16.2%	4,440			
Workers who did not work at home 12 AM to 4:59 AM *(2011 ACS)	3,968		4,440 186	4.2%		
Workers who did not work at home 12 AM to 4:59 AM *(2011 ACS) 5:00 to 5:59 AM	3,968 642	16.2%	4,440 186 755	4.2% 17.0%		
Workers who did not work at home 12 AM to 4:59 AM *(2011 ACS) 5:00 to 5:59 AM 6:00 to 6:29 AM	3,968 642 286	16.2% 7.2%	4,440 186 755 422	4.2% 17.0% 9.5%		
Workers who did not work at home 12 AM to 4:59 AM *(2011 ACS) 5:00 to 5:59 AM 6:00 to 6:29 AM 6:30 to 6:59 AM	3,968 642 286 227	16.2% 7.2% 5.7%	4,440 186 755 422 258	4.2% 17.0% 9.5% 5.8%		
Workers who did not work at home 12 AM to 4:59 AM *(2011 ACS) 5:00 to 5:59 AM 6:00 to 6:29 AM 6:30 to 6:59 AM 7:00 to 7:29 AM	3,968 642 286 227 420	16.2% 7.2% 5.7% 10.6%	4,440 186 755 422 258 453	4.2% 17.0% 9.5% 5.8% 10.2%		
Workers who did not work at home 12 AM to 4:59 AM *(2011 ACS) 5:00 to 5:59 AM 6:00 to 6:29 AM 6:30 to 6:59 AM 7:00 to 7:29 AM 7:30 to 7:59 AM	3,968 642 286 227 420 406	16.2% 7.2% 5.7% 10.6% 10.2%	4,440 186 755 422 258 453 524	4.2% 17.0% 9.5% 5.8% 10.2% 11.8%		
Workers who did not work at home 12 AM to 4:59 AM *(2011 ACS) 5:00 to 5:59 AM 6:00 to 6:29 AM 6:30 to 6:59 AM 7:00 to 7:29 AM 7:30 to 7:59 AM 8:00 to 8:29 AM	3,968 642 286 227 420 406 322	16.2% 7.2% 5.7% 10.6% 10.2% 8.1%	4,440 186 755 422 258 453 524 404	4.2% 17.0% 9.5% 5.8% 10.2% 11.8% 9.1%		
Workers who did not work at home 12 AM to 4:59 AM *(2011 ACS) 5:00 to 5:59 AM 6:00 to 6:29 AM 6:30 to 6:59 AM 7:00 to 7:29 AM 7:30 to 7:59 AM 8:00 to 8:29 AM 8:30 to 8:59 AM	3,968 642 286 227 420 406 322 131	16.2% 7.2% 5.7% 10.6% 10.2% 8.1% 3.3%	4,440 186 755 422 258 453 524 404 53	4.2% 17.0% 9.5% 5.8% 10.2% 11.8% 9.1% 1.2%		

Commuters Trends

The majority of Lexington's labor force has a travel time to work that is less than 14 minutes. With 3,397 people or 76.5% of the population with a short drive to work, congestion does not seem to be an issue.

Longer travel times would suggest people working in other cities. The time leaving for work is busiest between 7 and 8 AM with 977 people and 22% of workers. A close second is earlier in the day between 5:00 and 6:00 AM with 755 people or 17% of the population.

The 2011 American Community Survey puts a large timeline between 9 AM and midnight which estimates that 31.4% of laborers leave for work. This would suggest the retail industry workers but also afternoon or evening shifts for manufacturing.

Source: U.S. Census 2000 and American Community Survey 2011

Table 21: Travel Time to Work, Lexington

[ECONOMIC AND EMPLOYMENT] Comprehensive Plan - Lexington, Nebraska

Commuter Trends

The means of transportation and carpooling will continue to be an important factor as Lexington continues to grow and expand its two-mile jurisdiction. Large cities must pay attention to their population and needs. There were 961 people or 32% of the 2010 total population making less than \$25,000 a year. The City of Lexington understands the importance of carpooling and alternative transportation options with the park system and bike lanes that will help the residents of Lexington save money, give the entire community an alternative transportation option, and also help the overall health of the community.

Lexington, NE				
MEANS OF TRANSPORTATION AND CARPOOLING	2000	Percent	*2011 ACS	Percent
Workers 16 and over	4,064	100.0%	4,652	100.0%
Car, Truck or Van	3,758	92.5%	4,038	86.8%
Drove Alone	2,723	67.0%	2,977	64.0%
Carpooled	1,035	25.5%	1,065	22.9%
in a 2 person carpool	718	17.7%	730	15.7%
in a 3 person carpool	230	5.7%	172	3.7%
in a 4 person carpool	87	1.4%	158	3.4%
Workers per vehicle	1.18		1.17	
Bicycle	29	0.7%	70	1.5%
Walked	68	1.7%	247	5.3%
Other means	113	2.8%	79	1.7%
Worked at home	96	2.4%	214	4.6%
Source: U.S Census and American Commur	nity Survey 201	.1		

Table 22: Means of Travel Trend, Lexington, 2000, 2011



Travel time to work is a factor to determine where the people of Lexington are employed. Travel time can be affected to congestion in traffic and families with school children. Depending on how residents answer the American Community Survey, that may or may not be added to the actual miles traveled in non-peak traffic hours.



lexington

PROFILE

Sales and Fiscal Profile

Retail trade is an important part of a local economy. Examining this allows Lexington to analyze the level of retail activity occurring within the city's corporate limits. Some of the most important economic activities for communities are transactions of goods and services, which take place between consumers and local businesses. Table 23 shows Lexington's amount of sales tax collected by the city as well as the city's pull factor. The pull factor represents its ability to attract outside sales within the city boundaries. A Pull Factor of "1.0" would represent the money spent outside of the jurisdiction is equal to the money brought into the city. If the pull factor is greater than "1.0," this means that Lexington is attracting additional outside money. Larger communities tend to create this pull factor due to offering different goods and services that may not be sustainable in smaller communities. A pull factor near "1.0" is a good sign of the community supporting the local businesses and community.

Gothenburg				
Year	Sales Tax Collected	Population estimates	Sales tax per capita	Pull Factor
2012	\$2,590,228.45	3,574	\$724.74	0.94
2011	\$2,379,740.12	3,574	\$665.85	0.88

Cozad				
Year	Sales Tax Collected	Population estimates	Sales tax per capita	Pull Factor
2012	\$2,665,747.79	3,977	\$670.29	0.87
2011	\$2,672,741.37	3,977	\$672.05	0.89
2010	\$2,526,915.81	3,977	\$635.38	0.89

DAWSON COUNTY Sales Tax Collected 2012: \$13,819,908.55 2011: \$13,618,787.16

Lexington					
Year	Sales Tax Collected	Population estimates	Sales tax per capita	Pull Factor	
2012	\$8,038,541.05	10,257	\$783.71	1.02	
2011	\$8,158,018.75	10,257	\$795.36	1.04	
2010	\$7,733,274.59	10,230	\$755.94	1.12	

Sales and Fiscal Profile

When Lexington is compared to Cozad and Gothenburg, it shows that Lexington has a greater pull for sales than its contemporaries. When Dawson County as a whole is compared to Nebraska, this pull rate lowers to roughly 0.74 compared to other counties.

In early 2013, the Nebraska Department of Revenue's monthly report stated Nebraska had increased its net taxable sales from the previous year by 4.60% at the end of November 2012.

Dawson County improved its net taxable sales from the 2011 with a 7.03% increase. Lexington and Cozad were slightly behind their correlating 2011 figures with -0.63% and -0.12% respectively. Lexington's 5.5% Sales Tax Collection is slightly behind with \$47,033.39 below the previous year's monthly reports. Gothenburg helped Dawson County's net taxable sales with a 28.00% increase. In 2011, Gothenburg generated \$33,055,858 in net taxable sales and increased to \$42,310,079 by November 2012 which at 5.5% Sales tax equals \$2,327,057.

	Lexington						
Year	Sales Tax Collected	Population estimates	Sales tax per capita	Pull Factor			
2012	8,038,541.05	10,257	\$783.71	1.02			
2011	8,158,018.75	10,257	\$795.36	1.05			
2010	7,733,274.59	10,230	\$755.94	1.06			
2009	7,471,545.25	10,164	\$735.10	1.03			
2008	7,256,381.67	10,164	\$713.93	0.96			
		Dawson Count	ÿ				
Year	Sales Tax Collected	Population estimates	Sales tax per capita	Pull Factor			
2012	13,819,908.55	24,220	\$570.60	0.74			
2011	13,618,787.16	24,326	\$559.84	0.74			
2010	12,732,282.19	24,326	\$523.40	0.74			
2009	12,395,489.36	24,789	\$500.04	0.70			
2008	12,340,999.02	24,789	\$497.84	0.67			
	State of Nebraska						
Year	Sales Tax Collected	Population estimates	Sales tax per capita				
2012	1,429,337,007.80	1,855,525	\$770.31				
2011	1,377,466,873.71	1,826,341	\$754.22				
			4				

2010 Census and 2011 ACS 5 year estimates for population

1,299,184,126.20

1,261,908,510.78

1,314,944,634.76

2010

2009

2008

Table 24: Comparison of Sales Tax Trend and Pull Factor, Lexington, Dawson County, State of Nebraska

1,826,341

1,772,124

1.772.124

\$711.36

\$712.09

\$742.02



exington PROFILE

PUBLIC FACILITIES AND UTILITIES

State and local governments provide a number of services for their citizens. The people, buildings, equipment and land utilized in the process of providing these services are referred to as public facilities.

Public facilities represent a wide range of buildings, utilities, and services that are provided and maintained by the different levels of government. These facilities are provided to ensure the safety, well-being and enjoyment of the residents of a jurisdiction. Facilities and services provide city residents with social, cultural, educational, and recreational opportunities, as well as law enforcement and fire protection services. It is important for all levels of government to anticipate the future demand for their goods and services if they are to remain strong and vital.

The first step is to evaluate the ability of the city to meet existing and future demand while determining the level of services that will need to be provided. The analyses of existing facilities as well as the future demand for services are contained in the Facilities Plan. Alternatively there are some services not provided by the local or state governments but are provided by non-governmental, private or non-profit organizations for the community. These organizations are equally important providers of services to the community and therefore should not be overlooked.

INTRODUCTION

The Community Facilities for Lexington are divided into the following categories:

Parks and Recreational Facilities

Educational Facilities

Police, Fire and Rescue

City Buildings

Communication Facilities

Health Facilities

Public Utilities

PROFILE

Community Facilities

The Community Facilities component of "*The Lex-Plan 2013*" reviews current capacities of all public and private facilities and services. This section evaluates current demands and accepted standards to determine whether capacity is adequate, as well as determine what level of service is required to meet future demands within the planning period. Finally, there are recommendations for improvements for community facilities and services that are not adequate for present or future needs.

"The Lex-Plan 2013"

[PUBLIC FACILITIES AND UTILITIES] Comprehensive Plan - Lexington, Nebraska

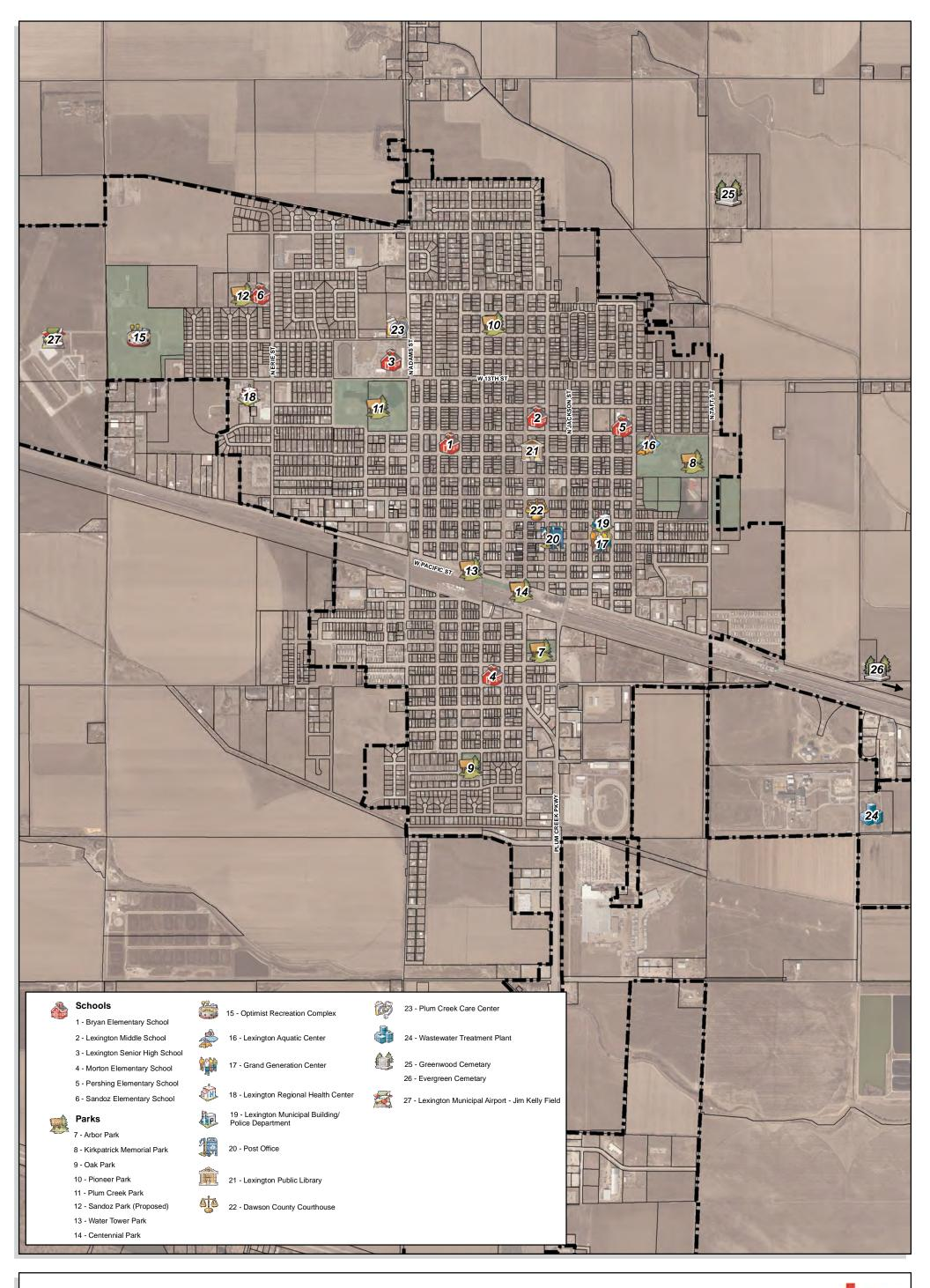
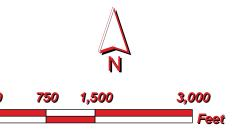


Figure 17: Public Facilities, Lexington

City of Lexington Dawson County, Nebraska Public Facilities Map



Created By: SMS Date: April 2013 Software: ArcGIS 10 File: 100999



This map was prepared using information from record drawings supplied by JEO and/or other applicable city, county, federal, or public or private entities. JEO does not guarantee the accuracy of this map or the information used to prepare this map. This is not a scaled plat.

PROFILE

Parks and Recreational Facilities

The *Profile* Section of *"The Lex-Plan 2013"* lists a short inventory of existing park and recreation facilities within Lexington and its two-mile jurisdiction. The *Achieve* Section of this plan contains a Parks and Recreation component that will serve as Lexington's Park and Recreation Master Plan for further parks, recreation and open space. This portion of the plan will evaluate the existing facilities and make recommendations for all future facilities.

Parks within Lexington and Extraterritorial Jurisdiction

There are nine parks and outdoor recreational areas in or adjacent to the City of Lexington. These facilities are maintained by the City. The following table lists the parks and the amenities they contain:



Lexington Parks				
Name	Location	Acres	Amenities	
Arbor Park	Hwy 283 and Maple	4	Skate park, picnic tables, shade, playground.	
Centennial Park	US 30 and Washington	1.5	Walking trail, benches, memorial wall.	
Kirkpatrick Memorial Park	11th and Taft	29.1	Aquatic Center (water slide, zero-depth, Olympic pool, splash pad), park shelter building, one ball field, tennis, playground, sand volleyball, picnic areas	
Oak Park	Oak and Madison	3.2	One ball field, paved basketball court, playground, picnic areas	
Optimist Recreation Complex	13th and Airport Road	35.9	Soccer, softball, legion ball, indoor hitting complex, concessions.	
Pioneer Park	15th and Lincoln	2.1	Playground, picnic shelter.	
Plum Creek Park	13th and Adams	23	Picnic shelter, tennis, playground, sand volleyball, ball field, disc golf, fishing, bocce ball, horseshoes, walking trail.	
Sandoz Park	TBD- 19th and Erie		TBD	
Water Tower Park	US 30 and Madison	0.3	Shaded picnic area, scenic flower garden.	

Table 25: Parks Information, City of Lexington

[PUBLIC FACILITIES AND UTILITIES] 44

Golf Courses

Lexington has four golf courses within 20 miles of the city.

Golf Courses	Location	Number of Holes	
Overton Golf Course	Overton, NE	9 Holes	
Lakeside Country Club	Johnson Lake, NE	18 holes	
Cozad Country Club	Cozad, NE	18 holes	
Hi-Line Golf Course	Bertrand, NE	18 holes	

Source: www.golflink.com

Table 26: Golf Courses near Lexington

The Wild Horse Golf Club in Gothenburg is 30 miles west and rated as a top-10 course in the United States.

"The Lex-Plan 2013"

PROFILE

[PUBLIC FACILITIES AND UTILITIES] Comprehensive Plan - Lexington, Nebraska

PROFILE

Educational Facilities

Public Schools

The Lexington School District currently has one pre-school, four elementary schools, one middle school and one high school.



Post Secondary Education

There are numerous educational opportunities in Nebraska for post-secondary education in just about any field of study. Table 28 lists a few of the larger enrollment institutions in close proximity of Lexington offering a wide variety of disciplines for their students.

School Name	Location	Enrollment	Capacity
Lexington High School	705 West 13th	820	950
Lexington Middle School	1100 North Washington St.	595	750
Sandoz Elementary School	1711 Erie St.	315	300
Pershing Elementary School	1104 North Tyler St.	273	350
Morton Elementary School	505 South Lincoln St.	358	500
Bryan Elementary School	1003 North Harrison St.	320	450
Early Learning Academy (pre-school)	1501 Plum Creek Parkway	230	275
Total		2,911	3,575

Table 27: 2012 -2013 School Year Enorollment, Lexington

Facility	Location	Enrollment	Miles from Lexington
Central Community College (Learning			
Center)	Lexington, NE	82	0
University of Nebraska - Kearney	Kearney, NE	7,100	35
Mid-Plains Community College	North Platte, NE	1,911	60
Central Community College (Branch Campus)	Grand Island, NE	302	82
Doane College (Branch Campus)	Grand Island, NE	192	83
Hastings College	Hastings, NE	1,112	94
Central Community College (Branch Campus)	Hastings, NE	934	98
University of Nebraska - Lincoln	Lincoln, NE	24,207	166

Table 28: Colleges and Universities in the Lexington Area

lexington

Fire and Police Protection

Fire and Rescue

The Lexington Fire Hall is located at 606 North Tyler Street. This facility is the home for the Lexington Volunteer Fire Department, and is shared with the Lexington Rural Fire District.

The LVFD currently has 40 volunteers, and operates 11 fire and rescue vehicles. The services offered include fire suppression and medical rescue operations to both city and rural calls for service. Along with the LRFD, the service area currently is 455 square miles.



Law Enforcement

The Lexington Police Department is located at City Hall at 406 East 7th Street. Office hours are Monday through Friday, 8:00 a.m. to 5:00 p.m., and officers are on call 24 hours a day, seven days a week. The Lexington Police Department is currently budgeted to fund 18 sworn officers.

Officers are actively deployed among the city to ensure citizens are aware of their presence. Officers often drop by area schools throughout the day and attend after school functions such as sporting events in the evening to ensure the safety of all participants.

Officers leverage their numbers along with technology to better serve the citizens of Lexington. The department recently purchased iPads to better serve the public as these devices allow officers the opportunity to communicate with citizens whose primary language is not English. Aside from this, the iPads allow officers better flexibility while interacting with the public and conducting training.



[PUBLIC FACILITIES AND UTILITIES] Comprehensive Plan - Lexington, Nebraska

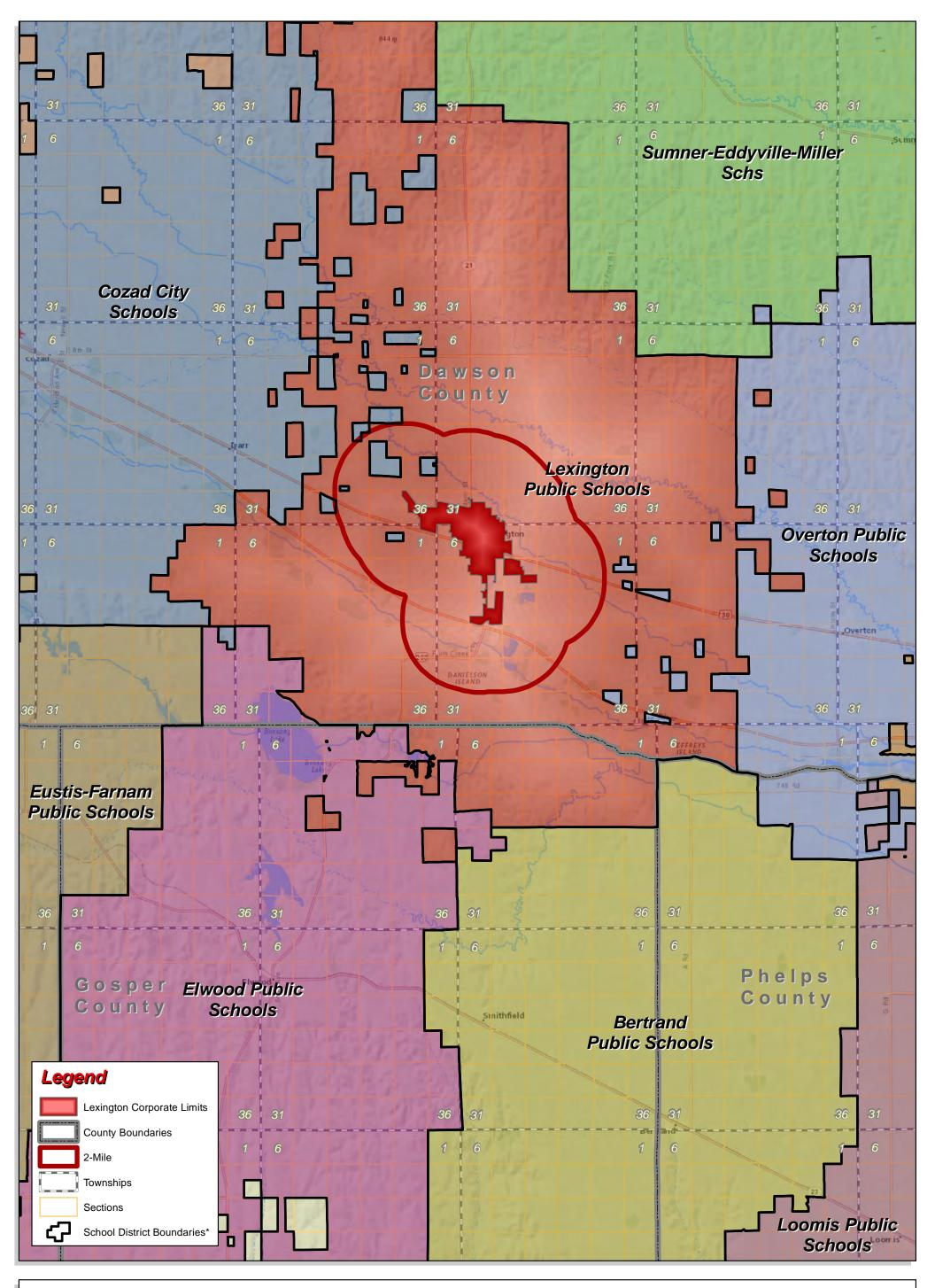
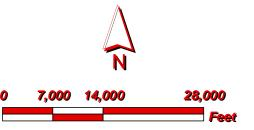


Figure 18: School Districts, Lexington area

City of Lexington Dawson County, Nebraska

Area School Districts Map



Created By: SMS Date: April 2013 Software: ArcGIS 10 File: 100999



This map was prepared using information from record drawings supplied by JEO and/or other applicable city, county, federal, or public or private entities. JEO does not guarantee the accuracy of this map or the information used to prepare this map. This is not a scaled plat.



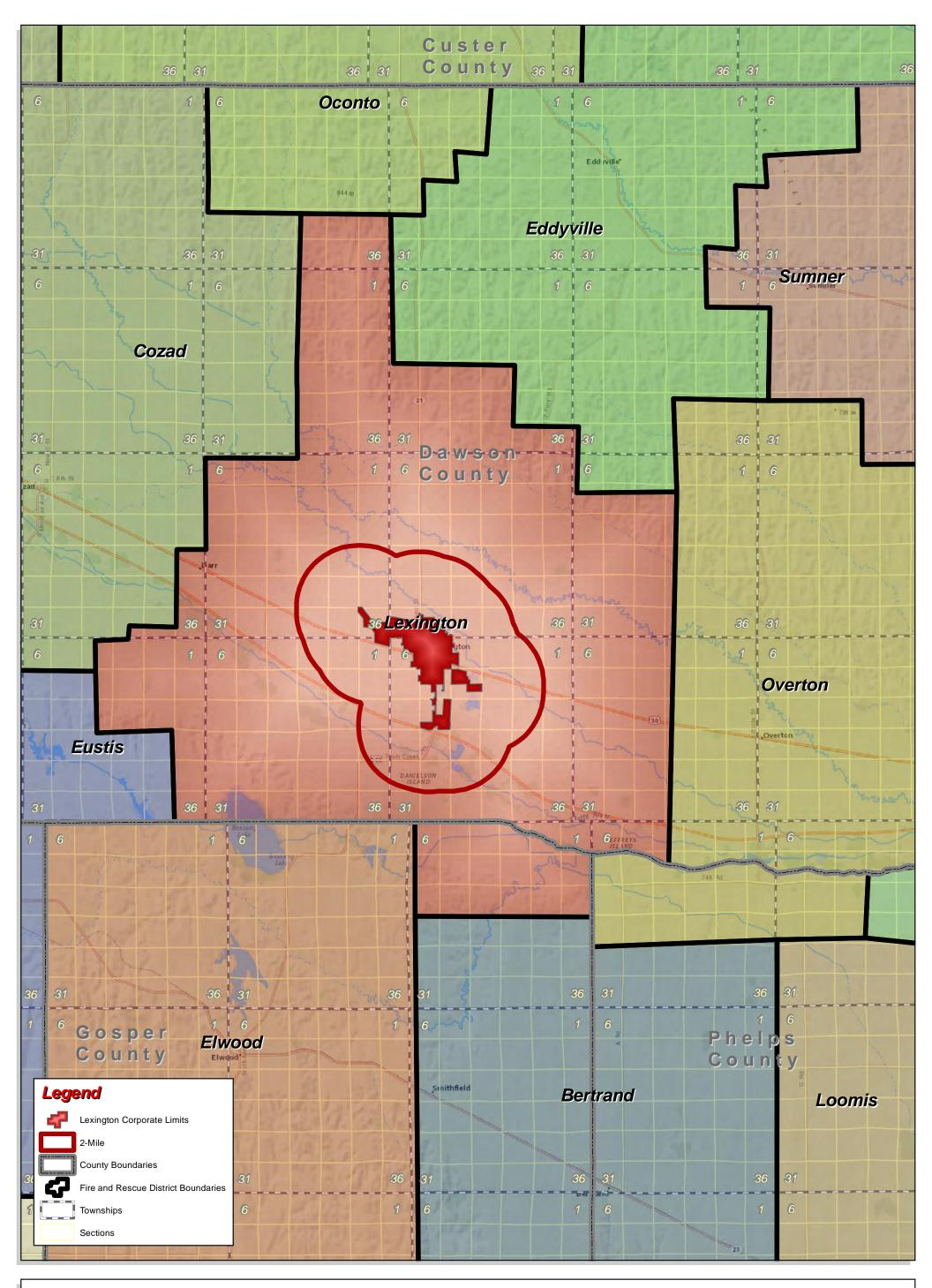
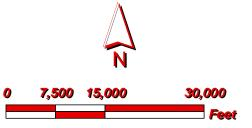


Figure 19: Fire and Rescue Districts, Lexington area

City of Lexington Dawson County, Nebraska

Fire and Rescue Districts Map



Created By: SMS Date: April 2013 Software: ArcGIS 10 File: 100999



This map was prepared using information from record drawings supplied by JEO and/or other applicable city, county, federal, or public or private entities. JEO does not guarantee the accuracy of this map or the information used to prepare this map. This is not a scaled plat.



City Buildings

Public Library

Street. This 18,500 sq. ft. facility was built in 2005 application software such as word processing, and the use of the national Interlibrary Loan and comprises stacks, study rooms, and two large and a number of on-line databases/resources. conference rooms. The library is open daily for a total of 68 hours each week. The library provides The Lexington Public Library provides a number four part-time employees.

Library Commission. Digital services include the Volunteer Income Tax Assistance (VITA) The library is located at 907 N. Washington on-line catalog access, internet access, general program, book delivery for the home-bound,

service to the residents of Lexington and by of services directed toward special populations The Lexington Public Library is operated contract to nonresident borrowers from rural and interests. Children's services include two and supported by tax funds as well as private Dawson County for a \$5 membership fee. The story time groups; one designed specifically for contributions with the mission to "extend library staff includes five full-time employees and home-schooled students. Teens are offered a quality service to area residents." There is a distinctive collection of reading materials targeted five member Library Board of Directors that to their interests. One very unique offering provides oversight for the operations of the In the 2010-2011 statistical report, the Library's is its collection of cake pans. These variously Library. The library works with the "Friends of collections included 36,647 books, 107 periodical shaped cake pans are made available for patrons the Library" group, which provides volunteer subscriptions, and many media items. The to check out and return when finished. Their time and fundraising assistance. Donations library has twenty-four public access computers collection is both extensive and varied. Several are managed by the Lexington Community for public use. These computers were provided in other programs offered by the library include a Foundation and are used to enhance the part through a grant provided by the Nebraska monthly book club, tax forms and help through collection and other specialized programs.

program. The library is also the meeting place for the Lexington Genealogical Society.

LEXINGTON [PUBLIC FACILITIES AND UTILITIES] Comprehensive Plan - Lexington, Nebraska

PROFILE

City Hall

Lexington City Hall is located at 406 E 7th Street and was originally constructed in 1969. There was recently an addition to the building completed in 2010. In addition to the Police Department, offices located at City Hall include the City Manager's Office, City Clerk, Building and Zoning Department, and the Utilities Department.

City Maintenance Facilities

The Lexington Community Services Building is located at 801 West Vine Street. This facility houses the Public Works department for the city which manages the installation, repair and maintenance of the City's 170 lane miles of streets, water and sewer systems, eight parks and two cemeteries. This site is also where citizens of Lexington can obtain wood chips and compost.

Communication Facilities

Service Providers

Service Providers	Cable/Satellite Television	Telephone	Internet	
Charter	X	X	Х	
Direct TV	X			
Dish Network	X			
CenturyLink		X	X	

Table 29: Private Service Providers, Lexington Nebraska

Newspaper

Listed below are the various newspapers serving the residents of Lexington:

<i>Lexington Clipper-Herald</i> (bi-weekly)
Kearney Hub
North Platte Telegraph
Tri-City Tribune (weekly)
<i>Que Pasa</i> (monthly)

Television

KNOP – NBC Station (Channel 2)	KGIN – CBS Station (Channel 11)
KLNE – PBS Station (Channel 3)	KHGI – ABC Station (Channel 13)
KHAS – NBC Station (Channel 5)	KTVG – FOX Station (Channel 17)
KWNB – ABC Station (Channel 6)	

Source: www.dtv.gov

Table 30: Lexington Television Stations

Radio

KLNE 88.7 FM	KSYZ 107.7 FM	KCNI 1280 AM
KRVN 93.1 FM	KFRM 550 AM	KBRL 1300 AM
KLIQ 94.5 FM	KXSP 590 AM	KGFW 1340 AM
KBBN 95.3 FM	KMMJ 750 AM	KNGN 1360 AM
KMTY 97.7 FM	KXXX 790 AM	KUVR 1380 AM
KKPR 98.9 FM	KRVN 880 AM	KOOQ 1410 AM
KHZY 99.3 FM	KOGA 930 AM	KRGI 1430 AM
KROR 101.5 FM	KJLT 970 AM	KXPN 1460 AM
KRNY 102.3 FM	KMMQ 1020 AM	KKAN 1490 AM
KKJK 103.1 FM	KNLV 1060 AM	KQNK 1530 AM
KCVN 104.5 FM	KHAS 1230 AM	KAMI 1580 AM
KQKY 105.9 FM	KODY 1240 AM	

Source: www.radio-locator.com

Table 31: Lexington Radio Stations

PROFILE

[PUBLIC FACILITIES AND UTILITIES] Comprehensive Plan - Lexington, Nebraska

lexington

PROFILE

Health Facilities

Hospital

Lexington Regional Health Center

This facility, serving the community since 1976, has continued to expand and grow since its beginnings. It now holds the state trauma designation and is considered a Critical Access Hospital by the state of Nebraska. This hospital serves the city of Lexington and the region around it through its many specialty departments and services. The varied types of services include; obstetrics, radiology, physical rehabilitation services, occupational and speech therapy, and emergency services. Another specialty service offered by the hospital is its visiting physicians program. Physicians from area cities visit the hospital on a weekly, bi-weekly, or monthly schedule. The specialties represented include; cardiology, endocrinology, general surgery, neurology, oncology, and orthopedics.



Clinics

Urgent Care

This urgent care clinic is owned and operated by the Lexington Regional Health Center. It was built adjacent to the hospital and provides a lower cost alternative to emergency room visits. This facility treats common conditions including; cuts, burns, common colds and infections, and physicals.

Plum Creek Medical Group

This family clinic is located near the Lexington Regional Health Center at 1103 Buffalo Bend. Within this facility, they also provide outpatient behavioral health services to children and adolescents with a variety of behavioral health concerns.



Independent and Assisted Living Centers



Park Avenue Estates

This Assisted and Independent living facility offers 53 assisted and 23 independent living apartments. One and two bedroom apartments are available along with restaurant style dining. This facility has been in operation for 20 years and has become a part of the local community by providing avenues where residents interact with members of the community. This facility accepts Medicaid and private pay.

Plum Creek Care Center

This Skilled Nursing and Assisted Living facility has been in operation for more than 35 years. It consists of 66 skilled nursing rooms and 29 assisted living rooms. It accepts Medicaid, Medicare and private pay. Some of the additional assets of this facility are; adult daycare, in-house therapy, respite care, and an Alzheimer's support group.

Shackley Retirement Village

Among other benefits, this Independent Living facility boasts close proximity to the Lexington Regional Health Center. It offers 18 one and two bedroom apartments. Along with housing, residents of the Shackley community receive memberships to the community health and fitness center. Other services offered includes laundry services, garage rental and full housekeeping services.



PROFILE

[PUBLIC FACILITIES AND UTILITIES] Comprehensive Plan - Lexington, Nebraska

"The Lex-Plan 2013"

Public Utilities

PROFILE

The City of Lexington currently provides the following public utilities services to its residents:

Water System

The City of Lexington's water system consists of more than 48 miles of 2" to 12" diameter water mains, one 400,000 gallon and one 1,000,000 gallon elevated water storage tanks, and twelve municipal wells. The combined production from the 15 wells is 9,000 gpm. The water distribution system is comprised primarily of cast iron and ductile iron mains with a small quantity of PVC mains. There are approximately 12.6 miles of 10", 12", and 16" diameter ductile iron mains that provide the distribution network for the smaller 4", 6", and 8" diameter interior mains. The system presently serves approximately 3,700 customers both inside and outside the corporate limits.

Wastewater Collection and Treatment

The City of Lexington's sanitary sewer collection Trash service is coordinated by the city and is consists of 6" diameter pipe all the way up to 42" diameter sewer pipes. There are presently five The city then outsources this service to Dan's sewage pumping stations within the collection Sanitation, a private sector contractor. system that lead to a trickling filter sewage treatment system. Planned improvements are to Electric Power upgrade the current system to an activated sludge system.

Solid Waste Collection

billed to customers along with electric services.

The City of Lexington operates its distribution system, sells electricity at retail, and purchases wholesale from Nebraska Public Power District.



[PUBLIC FACILITIES AND UTILITIES] Comprehensive Plan - Lexington, Nebraska

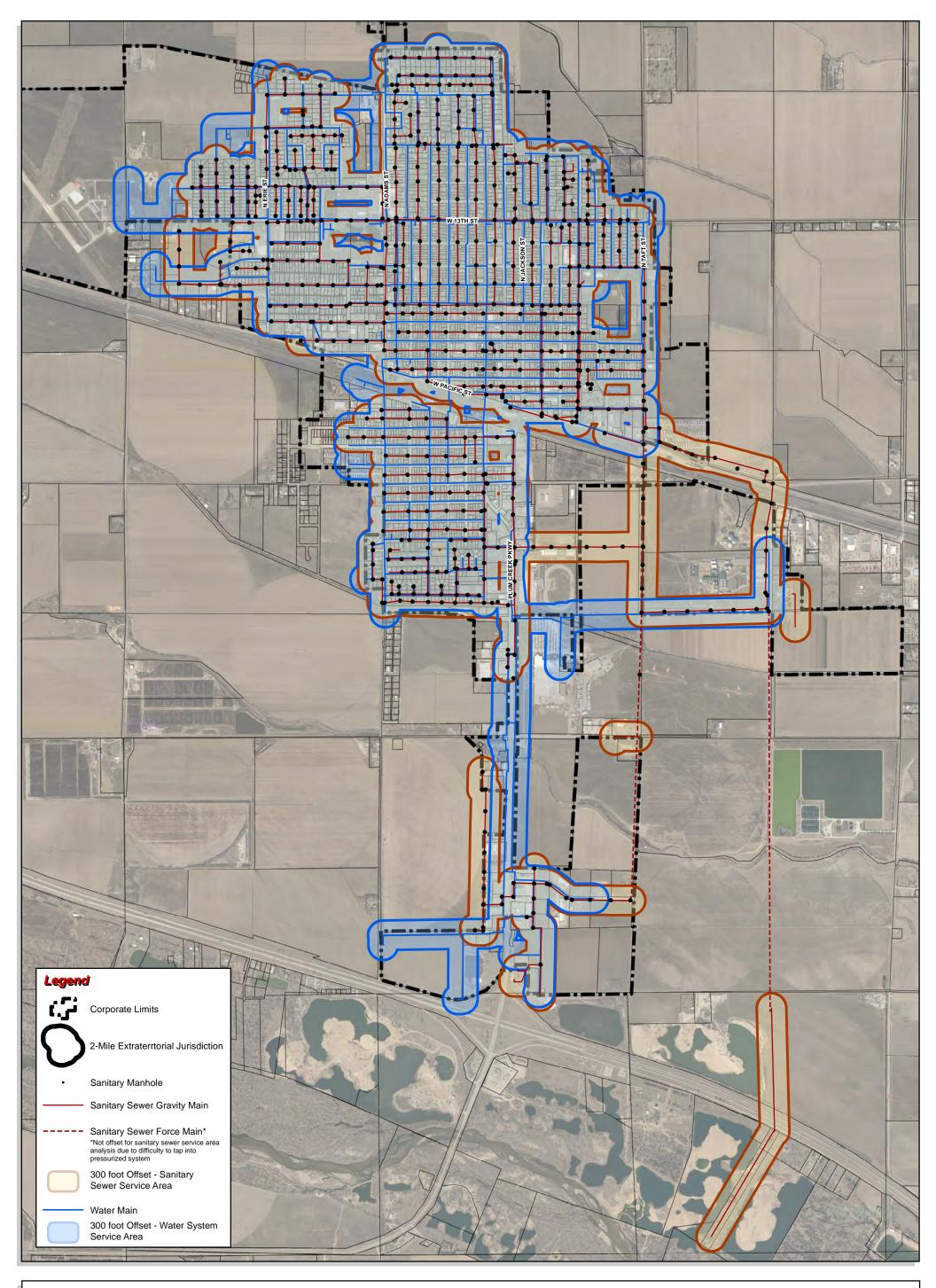



Figure 20: Utility Service, Lexington

City of Lexington Dawson County, Nebraska Utility Service Area Map



Created By: SMS Date: April 2013 Software: ArcGIS 10 File: 100999

This map was prepared using information from record drawings supplied by JEO and/or other applicable city, county, federal, or public or private entities. JEO does not guarantee the accuracy of this map or the information used to prepare this map. This is not a scaled plat.



PROFILE

City of Lexington

Energy Element

The purpose of an energy component within comprehensive plans allows the opportunity to prepare Lexington for future energy needs. Nebraska Legislation LB997 states that public jurisdictions are required to include an energy component into their comprehensive plans by January 2015. It allows residents to be informed of its energy use, costs, and consequences. This document will be added as the Energy Element for Lexington's obligation for its completed Comprehensive Plan.



Source: www.nppd.com; Canaday Station

Legislation

Nebraska Legislation LB997

According to LB997, there are three main components. These three components include the following:

1. Energy infrastructure and energy use by sector, including residential, commercial, and industrial sectors.

Energy infrastructure and energy use by sector for Lexington is found in the statistics section of the Energy Element document.

2. Utilization of renewable energy sources.

Energy source statistics are not available for Lexington, however there is a list found in the Renewable Energy Sources section of this document that shows what is possible in Nebraska.

3. Energy conservation measures that benefit the community.

Energy Codes – Under §§81-1608 to 81-1616, the State of Nebraska has adopted the International Energy Conservation Code as the Nebraska Energy Code. Any community or county may adopt and enforce the Nebraska Energy Code or an equivalent energy code. If a community or county does not adopt an energy code, the Nebraska Energy Office will enforce the Nebraska Energy Code in the jurisdiction.

The purpose of the Code, under §81-1608, is to ensure that newly built houses or buildings meet uniform energy efficiency standards. The statute finds:

that there is a need to adopt the . . . International Energy Conservation Code in order (1) to ensure that a minimum energy efficiency standard is maintained throughout the state, (2) to harmonize and clarify energy building code statutory references, (3) to ensure compliance with the National Energy Policy Act of 1992, (4) to increase energy savings for all Nebraska consumers, especially low-income Nebraskans, (5) to reduce the cost of state programs that provide assistance to low-income Nebraskans, (6) to reduce the amount of money expended to import energy, (7) to reduce the growth of energy consumption, (8) to lessen the need for new power plants, and (9) to provide training for local code officials and residential and commercial builders who implement the . . . International Energy Conservation Code.

The Code applies to all new buildings, or renovations of or additions to any existing buildings. Only those renovations that will cost more than 50 percent of the replacement cost of the building must comply with the Code. As of early 2013, Lexington has not adopted an energy code.

Nebraska Legislation LB436 - Net Metering

The Nebraska Legislature passed LB436 which allows for net metering and gives citizens the opportunity to generate their own energy. It is found to be in the public interest because it encourages customer-owned renewable energy resources. It also can simulate economic growth, encourage diversification of energy resources, and maintain low-cost, reliable electric service for the State of Nebraska. By supplementing electric bills through "credits" for energy purchased back from the utility company, the citizens of Lexington can save money and reduce pressure on the utility grid.

According to their website, NPPD has offered net metering since 2008. As of December 31, 2011, NPPD had 16 net metering qualified facilities with total generating capacity of 66.9 kilowatts. The total estimated amount of energy produced by these customer generators in 2011 was 82,151 kilowatt-hours, and the net kWh received from them was 2,015 kilowatt-hours. As of October 12, 2012, NPPD has 27 net meter installations for a total installed capacity of 117.7 kWh.

The City of Lexington is willing to work with residents who are looking to take advantage of this opportunity.

PROFILE

[ENERGY ELEMENT] Comprehensive Plan - Lexington, Nebraska

lexington

PROFILE

Energy Usage Statistics

Consumption by Source

In the Electric Power Sector, Nebraska's Energy Consumption in 2009 consisted of mainly two sources. 68.61% (242.326 trillion Btu) of consumption came from coal while the second highest use was 27.94% (3.326 TBtu) generated by Nuclear Electric Power.

According to the 2009 EIA State-Level Energy Consumption statistics, Nebraska was ranked 34th in total consumption with 759.1 trillion Btu. This consumption per person in Nebraska is 9th highest with 422.9 Million Btu. The upper Midwest Region is represented poorly for consumption per person with Wyoming, North Dakota, Iowa, South Dakota, Nebraska, and Montana in the top ten. This is due to the rural and agricultural nature of these states. Most of these states are found in the top ten of lowest prices for Dollars spent per Million Btu.

The agricultural economies and cheap prices lead to high energy consumption per person as well as less urgency to conserve these resources. It becomes a way of life and hard to change course with both isolated farmers as well as urban citizens who have low and affordable public prices. For example, the average monthly bill in Nebraska in 2007 was roughly \$78. In 2010 it rose to \$94. Nebraska's energy consumption by source as it compares to the United States in 2010 is shown in Table 30.

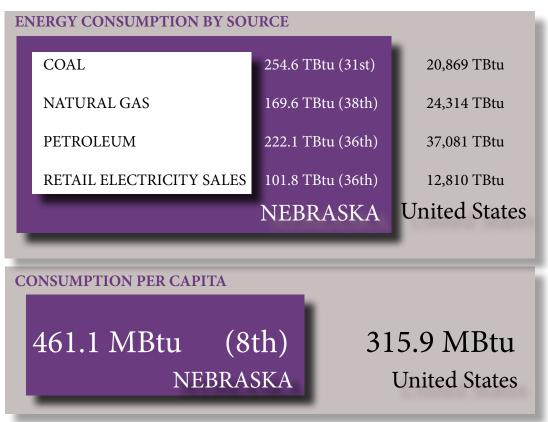


Table 32: Energy Consumption By Source and Per Capita

The consumption by source for Lexington is difficult to determine. Typically, this information is not at the city scale but on system-wide scales. Purchasing outside energy from third parties also compounds this task for verifying information and therefore left at the state level.

Consumption by End User

In 2007, the Nebraska Energy Office compiled statewide statistics on energy consumption in the sectors of Residential, Commercial and Industrial.

2007 Residential Sector

- 1) Natural Gas: 47.5%
- 2) Electricity: 40.2%
- 3) Petroleum: 7.7%
- 4) Renewable Energy: 4.64%
- (wood 4.38; geothermal 0.22; solar 0.04)
- 5) Coal: less than 1%

2007 Commercial Sector

- 1) Electricity: 48.06%
- 2) Natural Gas: 45.88%
- 3) Petroleum: 4.1%

(diesel fuel 1.65; propane 1.58; motor gasoline 0.88; kerosene 0.01)

- 4) Renewable Energy: 1.79%
- 5) *geothermal* 0.92; *wood* 0.85; *ethanol* 0.02
- 6) Coal: Less than 1%

2007 Industrial Sector (including the transportation sector)

- 1) Natural Gas: 38.13%
- 2) (*Petroleum*) Diesel Fuel: 22.66%
- 3) Electricity: 19.77%
- 4) Petroleum: 10.88%

(*asphalt and road oil 3.82; propane 3.51; motor gasoline 2.33; residual fuel 0.19; lubricants 0.14; kerosene 0.01; other petroleum 0.88*)

- 5) Coal: 5.13%
- 6) Renewable Energy: 3.44% (*wood/wood waste 3.38; ethanol 0.06*)

Nebraska's energy consumption by end-user sector as it compares to the United States in 2010 is shown in Table 33. This information was compiled by the United States Energy Information Administration (EIA).

Energy Consumption by End-Use Sector

Nebraska 2010

	Jebraska TRILLION BTU	U.S. TRILLION BTU
Residential	165.4 (#36)	21,836.2
Commercial	143.8 (#35)	18,040.1
Industrial	352.4 (#27)	30,390.6
Transportation	182.2 (#38)	27,443.8
Total Consumption	843.8 (#33)	97,710.6

PROFILE

Table 33: Energy Consumption by End-Use Sector, 2010

PROFILE | PROFILE |

Local Utility Provider

The City of Lexington serves its citizens affordable utilities by purchasing wholesale energy from Nebraska Public Power District (NPPD). The Electric Rebate Incentive program is available for Lexington residents and commercial customers for high efficiency heat pump purchases. It relates to new, conversion, or upgrade installations with electric back-up heating only.

The first step of the Electric Rebate Incentive is for the citizen or the hired contractor to fill out two applications. One is the City of Lexington Electric Rebate Program Application with basic information. The High Efficiency Heat Pump Program application is the second form that has more detailed questions. The second step of the rebate program is for the contractor to provide a Certificate of Product Rating Form from AHRI. The final step is to bring these required forms to the City Inspection Department to schedule an inspection for verification of properly installed equipment.

Both Lexington and NPPD contribute to the rebate incentives. It is a good investment to improve the efficiency of heat pumps but research must be done to verify that the upfront cost with the benefit of rebates will pay off in the long term. There are also incentives for improving efficiency in lighting, insulation, cooling systems, irrigation and industrial motors. For more information and the various incentives, visit the City of Lexington's or NPPD's websites or contact the city inspection or utilities department.

The City of Lexington's utilities department works on a fiscal year from October to September. The following table represents the electricity used per year and is measured in kilowatt hours. Also note, Commercial-Large includes downtown, churches, parks, and schools.

City of Lexington Utilities	2006 - 2007	2007 - 2008	2008 - 2009	2009 - 2010	2010 - 2011	2011 - 2012
Units in kWh						
Basic Residential	25,014,318	24,381,972	24,156,847	26,101,893	26,221,017	24,021,853
Commercial - Small	12,628,440	12,891,876	12,117,482	12,847,381	12,351,211	11,895,223
Commercial - Large	17,041,780	17,089,608	17,517,144	17,642,229	17,003,078	18,555,386
Industrial	118,049,933	112,902,831	116,836,278	124,924,181	124,869,734	119,737,332

Table 34: Energy Usage Trend, City of Lexington, 2006 - 2012

[ENERGY ELEMENT] Comprehensive Plan - Lexington, Nebraska

Renewable Energy Sources

According to the U.S. Energy Information Administration, The nation as a whole used a higher percentage of renewable energy than Nebraska. In 2008, 7% of the energy consumption in the United States was from renewable sources. That year the sources of energy for the nation were petroleum (37%), natural gas (24%), coal (23%), nuclear electric power (8%), and renewable energy (7%). The sources of renewable energy were solar (0.07%), geothermal (0.35%), wind (0.49%), hydropower (2.38%), and biomass (3.71%).

According to the Nebraska Energy Office, it is reported that in 2007, three percent of Nebraska's energy consumption was from renewable energy sources. The sources of energy for Nebraska in 2007 were petroleum (33%), coal (31%), natural gas (21%), nuclear power (17%) and renewable energy (3%). The renewable sources were biomass (1.48%), conventional hydroelectric power (0.496%), ethanol (0.379%), wind (0.309%), geothermal energy (0.115%), and solar (0.005%).

Most renewable energy systems are used as a supplemental energy source. Even on a small scale, it can help alleviate pressure on the local energy grid during the peak hours of demand. Technology continues to advance in creating more available options to the typical household consumer. Not all renewable energy sources will be a perfect match for Lexington, but some energy options will make sense to investigate in a cost analysis for the homes, businesses, or public investment. Renewable energy systems in Nebraska include wind power, hydro power, biofuels, and solar power.

Wind Power

In the Environmental Information Administration's (EIA) 2011 Profile for the State of Nebraska, the National Renewable Energy Laboratory estimates that 92 percent of Nebraska has suitable conditions for wind-powered electricity. Community-scale wind projects of 50 meters high are a popular height and size.

The Nebraska Power Association reported that 195 MW of wind projects are committed resources and projected to be on line by the end of 2012 as well as available for the 2013 summer peak. The only downside to wind power is the effectiveness of systems during daytime peak hours since higher winds are recorded at nighttime when there is less demand.

Biofuels

Biomass is from plants or animals, and can be converted in biofuels for energy production. Examples of this fuel include algae, fly ash (a byproduct of coal and concrete products), manure, crop residue on the surface of fields, and the burning of woody mass in pellet form.

Waste-to-energy, also known as energy from garbage municipal solid waste (MSW) include items such as paper, cardboard, food scraps, grass clippings, leaves, wood, leather products, and other non-biomass combustible material plastics made from petroleum.

Biogas includes methane gas collection and natural gas production from landfills. This seems to be the more practical approach to renewable energy as a collective *county*-wide decision. The Nebraska Power Association concluded their Statewide Coordinated Long Range Power Supply Study in July 2012.



"The Lex-Plan 2013"

PROFILE

Solar Power

Solar Power (photovoltaic and other options) can benefit individual households as well as businesses. There should a concerted effort to increase interest in what solar systems can do for a business's bottom line. The front-up cost may seem daunting but the rate of return may surprise people. There are ways to help finance the initial amount of investment, and incentives may be available. Nebraska Energy Office is a great resource to look for funding options such as low interest loans. Communities and their business leaders should consider their options when it purchasing new units.

From a commercial standpoint, the top five businesses that would benefit from solar energy would be laundromats (heating the water), breweries (nonstop operation, heating and cooling ingredients), data storage facilities (non-stop running of computers in the "server farm"), restaurants (air-conditioning and lighting), and manufacturing facilities (typically large machines that need high amount of energy). Solar Power would usually be available during peak hours.

On a much larger scale, the CSP or Concentrated Solar Power could be helpful to support or supplement the local utility grid for isolated communities and farmers. They could use the energy source for supplementing energy consumption of a community, irrigation purposes, and other farming needs. **Biogas Example**: Lincoln Electric System (LES) has a committed landfill gas generator project for the 2013 summer peak period. This generator will add 4 MW of capacity and will bring the total amount to roughly 10 MW of landfill gas. The advantage is that Biogas is usually part of the system that is already in place.

Hydro Power

There are a number of hydro plants throughout Nebraska, including water and waste water treatment for treatment for various communities and subdivisions. The proposed national renewable portfolio standards do not allow for existing hydro units to count toward renewable energy goals.

Nebraska is divided into various watersheds and corresponding Natural Resource Districts (NRDs) that deal with ground and surface water. Through the assistance of the NRDs and other state agencies, and because of Nebraska's many rivers and streams, it makes sense to plan for and invest in new hydro plants.

Awareness of the area's watershed(s) can help a community make appropriate waterrelated environmental decisions. There are a number of practices residents can employ to help prevent runoff. A great beginning– to-intermediate source for citizens interested in preventing or reusing stormwater runoff is the City of Lincoln's Alternative Stormwater "Best Management Practices Guidelines" for watershed management. As for public treatment of water and wastewater, cost-saving efforts include co-locating anaerobic digesters. Algae-wheel systems can be harvested and used as a renewable feedstock for biofuels.

Additional Energy Information and Documentation

Recycling

Recycling in Lexington is promoted through local service organizations, youth organizations, and Keep Lexington Beautiful. Citizens are encouraged to support these efforts and recycle whatever consumables they can.

Nebraska's Energy Plan

In 2011, the Nebraska Energy Office released the Nebraska Energy Plan which provides strategies for the state to consider in meeting their three objectives:

- Ensure access to affordable and reliable energy for Nebraskans to use responsibly
- Advance implementation and innovation of renewable energy in the state
- Reduce petroleum consumption in Nebraska's transportation sector

This short and information-packed document is full of examples and future plans of how the State of Nebraska is advancing our diversity of energy sources while maintaining low-cost and reliable energy to its citizens. http://www.neo.ne.gov/Energyplan2011.pdf

Energy Saving Tips

The Nebraska Energy Office has listed ways to save money on energy bills for the home, farm, business, and vehicles. Options for energy savings can be found on the Office's web site at http://www.neo.ne.gov/tips/tips.htm. Lexington residents and businesses are encouraged to learn more and take advantage of these conservation measures.

On their homepage, www.nppd.com, Nebraska Public Power District has a "Save Energy Section" which has more informational energy tips and incentives for your home and business. There is also information on renewable energy and net metering. NPPD operates in almost every county in Nebraska and is a great resource to use.



City of Lexington PROFILE

NATURAL AND ENVIRONMENTAL CONDITIONS

Introduction

This chapter of the *Profile* Lexington section is intended to provide the City of Lexington with underlying environmental data and any potential concerns for future planning and decision-making. The information contained in this section is important because it develops key concepts and policies with "*The Lex-Plan 2013*" and especially the *Achieve* Lexington section.

This chapter will review the different natural and environmental issues that provide opportunities and constraints upon future development for Lexington. The following constraints are reviewed in this section:

Soil Associations Floodplain Wellhead Protection Program

Each of these issues has some impact on potential future development for Lexington. Most of the issues are related directly to soils found within the extraterritorial jurisdiction. These issues, as well as others, are reviewed and analyzed to determine the best possible types and locations for future development.

Soil Associations

The soils in and around Lexington are classified into five soil groups, or associations, each with a broad range of characteristics. The Generalized Soils Association Map (see Figure 21) displays this simplified version of what soils exist within Lexington's extraterritorial jurisdiction. The U.S. Department of Agriculture, Natural Resources Conservation Service conducted the field soils survey and developed the boundaries of the soil types found on Figure 21. The five soil associations found in the Lexington area are the Cozad-Hord, Wood River-Rusco-Cozad, Gosper-Cozad-Silver Creek, Lex-Lawet-Gibbon, and Gothenburg-Platte. The report that describes and explains soil limitations was published by the United States Department of Agriculture, Soil Conservation Service, in cooperation with the University of Nebraska Conservation Survey Division.

SILTY SOILS ON STREAM TERRACES AND FOOT SLOPES

COZAD-HORD ASSOCIATION (Lime Green in Figure 21)

Along the northern most portion of Lexington's Corporate Limits, as well as the northern third of the extraterritorial jurisdiction are comprised of the Cozad-Hord Association. Individual soils are generally described as, "deep, nearly level to gently sloping, well drained, silty soils on stream terraces and foot slopes." Farms in this association are some of the most intensively farmed throughout Dawson County.

Development limitations for Cozad soils are primarily related to slopes when greater than seven percent. Bearing capacity for foundations has moderate limitations when slopes are less than 15 percent. Hord Soils contain slight limitations for septic tanks, moderate permeability rates for sewage lagoons and moderate bearing capacity for foundations due to frost actions.

WOOD RIVER-RUSCO-COZAD ASSOCIATION (Combined into Lime Green area in Figure 21)

The soils of Wood River-Rusco-Cozad intermingle with Cozad-Hord Association on the northern third of the extraterritorial jurisdiction of Lexington. Therefore, Figure 21 shows one solid lime green section that represents both associations. Wood River-Rusco-Cozad Association are described as "deep, nearly level, moderately well drained, silty soils on stream terraces."

PROFILE

[NATURAL AND ENVIRONMENTAL] Comprehensive Plan - Lexington, Nebraska

lexington

LOAMY AND SILTY SOILS ON STREAM TERRACES

GOSPER-COZAD-SILVER CREEK ASSOCIATION (Teal area in Figure 21)

Nearly the entire area within Lexington's corporate limits, as well as the central third of the two-mile planning jurisdiction, is included in the Gosper-Cozad-Silver Creek Association. Soils of this Association are described as "deep, nearly level, somewhat poorly drained to well drained, silty and loamy soils on the stream terraces."

Limitations for dwellings with or without basements are stated as moderate due to shrink-swell potential and seasonal high water table at a depth of four to five feet for Gosper soils. The soil composition comprises the majority of Lexington's developed residential neighborhoods. Dwelling limitations for Cozad Soils are moderate for slightly sloping lands and severe where slopes are greater than 15 percent. Silver Creek Soils are concentrated south of the Highway 30 corridor and have severe limitations for dwellings due to high shrink-swell potential, frost action and seasonal high water table at a depth of two to five feet.

Sewage lagoons are impacted by severe limitations for seasonal high water table at two to five feet depths in Silver Creek soil. Gosper soil also has severe limitations for sewage lagoons due to seepage below four feet depths and water table depths of four to five feet. Cozad soil is rated severe due to moderate permeability and water table depths of three to four feet on seasonal basis.

LOAMY, SILTY, AND SANDY SOILS ON BOTTOM LAND

LEX-LAWET-GIBBON ASSOCIATION (Darker Blue surrounding Platte River in Figure 21)

Lands within the extraterritorial jurisdiction, along either side of the Platte River, are comprised the Lex-Lawet-Gibbon Association. This Association is generally described as "deep and moderately deep over sand and gravel, nearly level, somewhat poorly drained and poorly drained, loamy and silty soils on bottom land."

All of these Associations of Lex, Lawet, and Gibbon are severely limited for development of dwellings, septic tanks, and absorption fields and sewage lagoons.

GOTHENBURG-PLATTE ASSOCIATION (Light Blue within Platte River in Figure 21)

The bottom lands of the Platte River, along the southern portion of Lexington's planning jurisdiction, are associated with the Gothenburg-Platte Association. Ground water is from six inches to five feet below the surface. River bottom soils, such as these, understandably have severe limitations for development.

Sewer lagoons, septic tanks and absorption fields and foundations of buildings are severely impacted by soils conditions in this Association.

[NATURAL AND ENVIRONMENTAL] Comprehensive Plan - Lexington, Nebraska

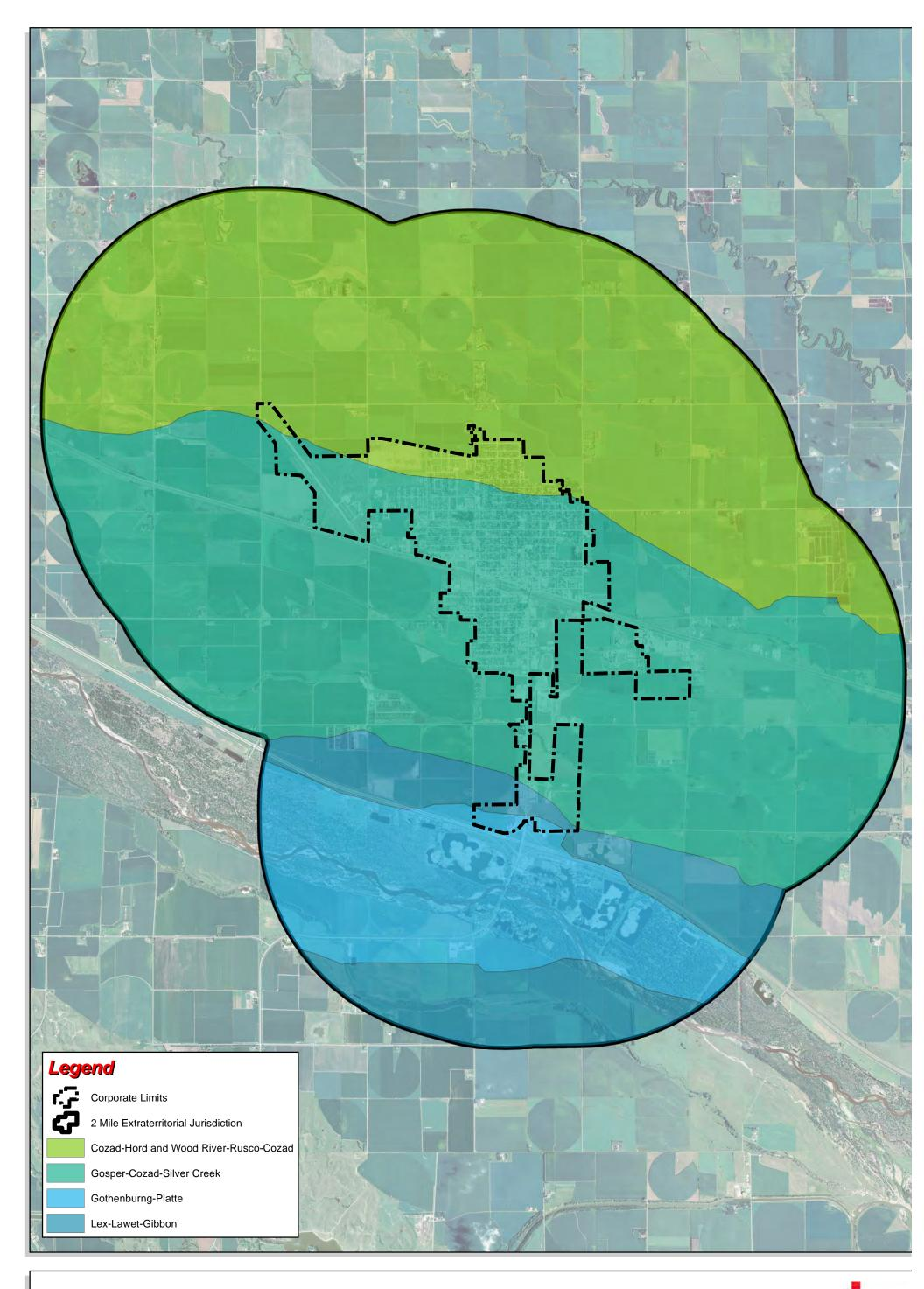



Figure 21: Generalized Soils Association, Lexington

City of Lexington Dawson County, Nebraska

Generalized Soils Association




Created By: SMS Date: April 2013 Software: ArcGIS 10 File: 100999



This map was prepared using information from record drawings supplied by JEO and/or other applicable city, county, federal, or public or private entities. JEO does not guarantee the accuracy of this map or the information used to prepare this map. This is not a scaled plat.

"The Lex-Plan 2013"



PROFILE

lexington

For more detailed information can be found on individual parcels of land. The previous map, Figure 21, is meant to give a broad understanding of the general soil capabilities. Contacting an expert to test the soil is highly recommended. As shown in Figure 23, it displays that the extraterritorial jurisdiction may have very different soil types near one another. Again, it is recommended to contact United States Department of Agriculture's (USDA's) National Resources Conservation Service (NRCS) for more details and limitations on acquiring land and land uses for. The decisions made on behalf of Lexington should be made with the most current and accurate information available. Figure 22 details the large legend of Lexington soils.



Figure 22: Detailed Legend for for Individual Soil Unit Map

[NATURAL AND ENVIRONMENTAL] Comprehensive Plan - Lexington, Nebraska

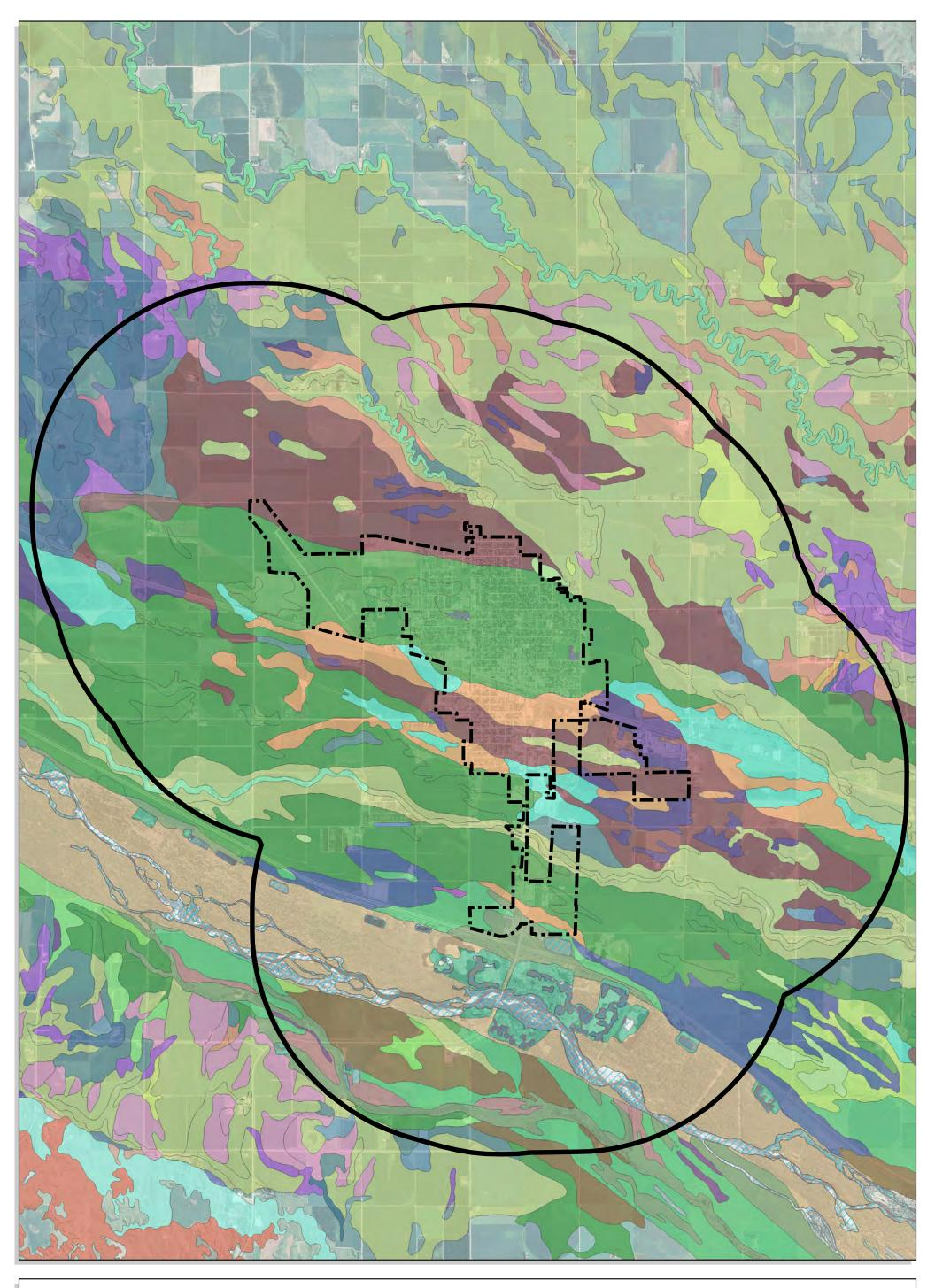
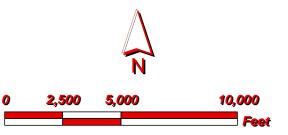


Figure 23: Individual Soil Unit, Lexington

City of Lexington Dawson County, Nebraska Soils Unit Map Name



Created By: SMS Date: April 2013 Software: ArcGIS 10 File: 100999



This map was prepared using information from record drawings supplied by JEO and/or other applicable city, county, federal, or public or private entities. JEO does not guarantee the accuracy of this map or the information used to prepare this map. This is not a scaled plat.



Floodplain

The topography and terrain of Lexington and the two mile extraterritorial jurisdiction are varied. The natural landscape has been formed by wind and water erosion and deposits creating areas of nearly level lands on stream terraces. The slope within Lexington's corporate limits is generally nearly level and rests just above the Platte River bottom lands. Lands slope from developed areas of Lexington south easterly carrying stormwater runoff to Spring Creek and other drainage ways prior to converging with the Platte River.

In May of 1984, the U.S. Department of Housing and Urban Development, Federal Insurance Administration commissioned the "Flood Insurance Study" for the City of Lexington "to investigate the existence and severity of flood hazards." The study consists of detailed engineering graphics, tables and text. The City of Lexington should refer to this study for official hydraulic analysis.

The study outlined the floodplain management applications to guide future land uses and floodplain ordinance, which regulates building in areas declared as the 100-Year Flood Hazard Zone. Floodway, 100 year flood event, and 500 year flood event are shown in Environmental Constraints (Figure 24). No flood protection structures exist or are planned. As Lexington continues to grow, future development within the floodway and floodplain should be discouraged and only allowed through strict adherence to the local flood plain regulations.

The citizen's protection against natural hazards is the responsibility of the local government and its officials. The effect of high water or flooding can be lessened by planning open space within the designated flood plain, continued maintenance of the floodway, and through the application of design standards to reduce water runoff.

Surface drainage and streams account for a small percentage of the water resources in the Lexington extraterritorial jurisdiction. The City of Lexington relies upon the Platte River to recharge the underground aquifer which supplies water to 14 municipal wells located throughout the community.

The underground water supply for Lexington is part of an abundant aquifer which flows across the majority of Nebraska. Since World War II, a large increase in irrigation practices throughout the Nebraska has drastically lowered the water table. However, the depth to the water table in Dawson County and the Lexington has not significantly changed. The average depth of Lexington's municipal wells vary from 60 to 350 feet. Private agricultural and domestic wells average from 140 to 160 feet in depth in the uplands and from 15 to 30 feet deep in the Platte River Valley. The surface water in drainage ways and depression seeps into the aquifer to recharge it. Thus, the surface and ground water are part of one interactive system which cannot be separated.

Securing the quality of drinking water from private wells in the rural areas of Lexington's extraterritorial jurisdiction is very important. A minimum lot size of three acres is recommended for residences in agriculturally zoned areas. This standard generally ensures that adjacent households do not contaminate each other's drinking water.

Lot sizes less than three acres would locate rural residences close to one another. Rural dwellings typically have septic tanks and possibly leach fields. If located too close to each other, contamination might occur.

Wellhead Protection Program

The Nebraska Department of Environmental Quality (NDEQ) regulates groundwater quality and quantity. To assist local municipalities with protecting their drinking water supply, the NDEQ developed the Nebraska Wellhead Protection (WHP) Program. The Nebraska Wellhead Protection Areas are shown on Figure 24.

The Wellhead Protection (WHP) Program provides the following in accordance with federal laws:

- 1. Duties of the governmental entities and utility districts
- 2. Determines protection area
- 3. Identifies contamination sources
- 4. Develop a contaminant source management program
- 5. Develop an alternative drinking water plan
- 6. Review contaminated sources in future wellhead areas
- 7. Involve the public



The approaches of Nebraska's Wellhead Protection (WHP) Program are to:

Prevent the location of new contamination sources in wellhead protection areas through planning.

Minimize the hazard of existing sources through management.

Provide early warning of existing contamination through ground water monitoring.

The Wellhead Protection Area is a region with restrictive land use regulations to prevent potential contaminants from locating in the sensitive area. The boundaries are delineated by a time of travel cylindrical displacement calculation. The boundary is mapped by the Nebraska Department of Environmental Quality (NEDQ) so communities can apply zoning regulations to the district. The City of Lexington plans to regulate the wellhead districts with a specific wellhead protection zone.

PROFILE

[NATURAL AND ENVIRONMENT] Comprehensive Plan - Lexington, Nebraska

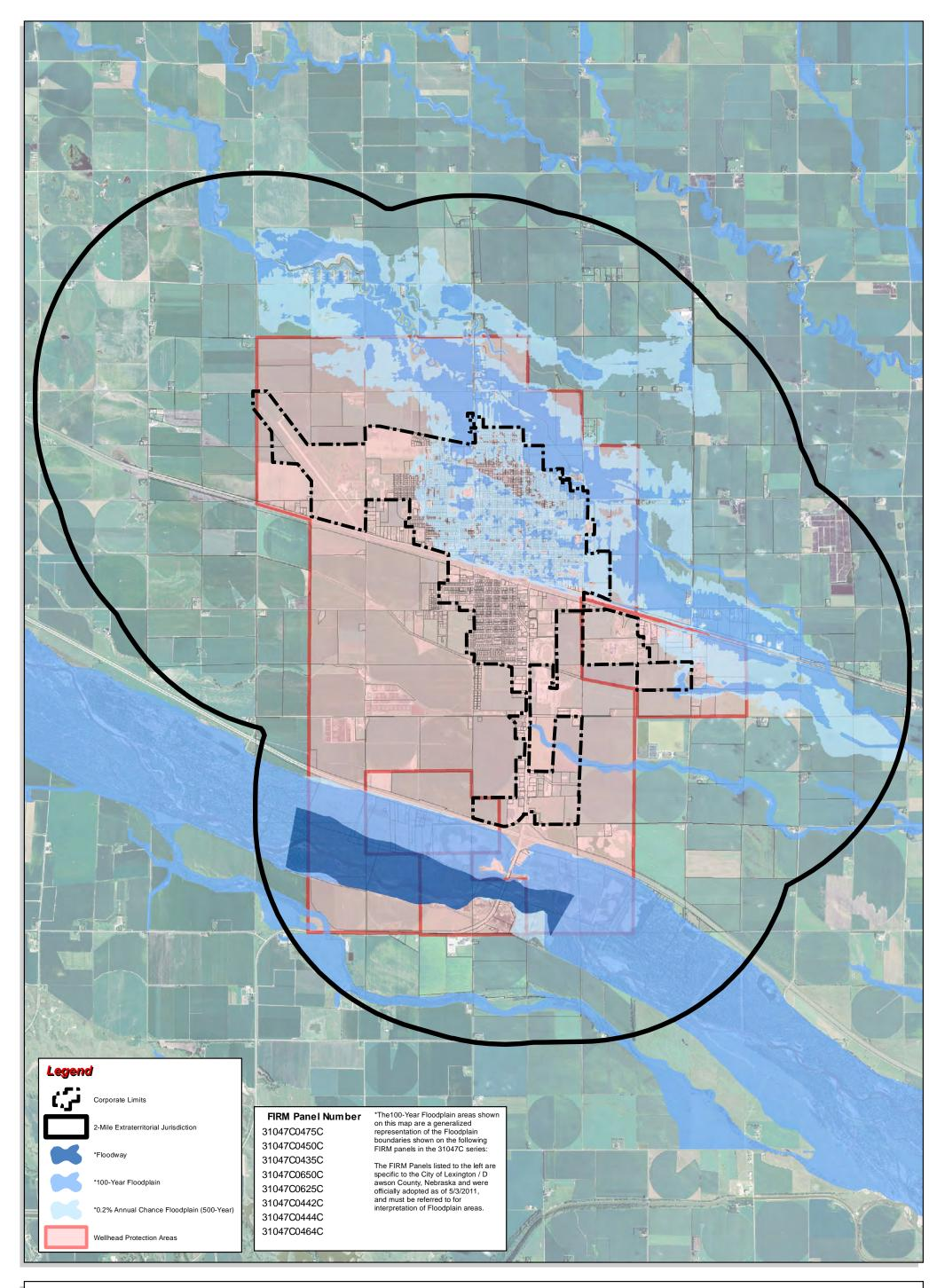



Figure 24: Environmental Constraints, Lexington

City of Lexington Dawson County, Nebraska

Environmental Constraints Map



Created By: SMS Date: April 2013 Software: ArcGIS 10 File: 100999



This map was prepared using information from record drawings supplied by JEO and/or other applicable city, county, federal, or public or private entities. JEO does not guarantee the accuracy of this map or the information used to prepare this map. This is not a scaled plat.



PROFILE

"The Lex-Plan 2013"

EXISTING LAND USE

In order for a community to plan for future land uses and land use changes, knowledge of existing land uses must be established. The purpose of this section of the Plan is to establish an inventory and evaluation of the existing land uses found within the Lexington planning area. This does not take into account future land use or land ownership.

Land use categories that will be used to plan for future development areas are general statements about how the underlying property is being used. These are generally described with broad labels such as residential, commercial, and industrial, as well as an identification of vacant or open spaces being used for cropland, recreational areas, and any under- or non-developed land. In order to fully explain the variety of uses currently found, the description used in this section will include more detailed statements.

Land uses and properties do not have to be arranged in a 1:1 ratio with one land use per parcel. Uses are often mingled within a development, and can be stacked on each other, such as in a Downtown building that is used for residential uses on upper floors and commercial uses on the ground floor. The number and type of land uses found in a vibrant community is constantly changing to meet the needs and desires of residents, which can produce a number of impacts that either benefit or detract from the overall sense of community and quality of life. Because of this, the success and sustainability of a community is directly influenced by the manner in which available resources are utilized given the constraints the city faces during the course of the planning period.

Typically, older Midwest communities exhibit a fixed pattern of land use that is fairly consistent with a rural setting's relaxed pace. Lexington, however, is experiencing increasing levels of growth and development pressures, and has seen its surroundings transform from the more common rural setting found throughout Nebraska to an urbanizing extension. The proximity to I-80 and Highway 30, as well as its location along Highway 21, provide Lexington with many more opportunities than would be found in a typical town of the same size. The opportunities that result from such external forces create impacts upon the community and its residents, which can drastically affect the land use in and around the Lexington area and will significantly impact how and where Lexington grows in the future.

Existing Land Use Categories

Land uses are generally best described in terms of specific categories that provide broad descriptions into which numerous businesses, institutions, and structures are grouped.

Lexington's existing land use categories are more specific to allow for a more detailed evaluation of each use. For the purposes of *"The Lex-Plan 2013,*" the following land use classifications are used:

PROFILE

Agriculture / Open Space – A parcel of land that is not intended for development and is currently used for low intensity agriculture uses, such as pasturing, or contains open spaces such as woodlands or flood plain.

Developing Residential – A parcel of land that is currently undeveloped and not proposed for development. This may be subdivided and undergo preparations for residential development. This land is generally found to be open and minimally maintained.

Single-Family Residential – A parcel of land where each residential structure is occupied by one family, such as a traditional home on its own lot, surrounded by yards on all sides.

Multi-Family Residential – A parcel of land containing a structure being utilized by two or more families within a same structure.

Residential Mobile Home – A parcel of land containing a factory-built, single-family structure. These uses are Single-Family Residential in nature, but identified separately.

Commercial – A parcel of land containing a commercial use which may sell a good, but mostly provides a service, such as automotive repair, hair salon, and includes the Downtown.

Industrial – A parcel of land containing a commercial use involved in manufacturing or packing, storage, or assembly of products, which does not have a major external effect on surrounding properties or uses.

Parks and Recreation – A parcel of land containing public or private land available for recreational, educational, cultural, or aesthetic use.

Public/Quasi-Public – A parcel of land owned or maintained by a federal, state, or a local governmental entity and open for enjoyment by public, or a parcel of land containing a use that is generally under the control of a private, religious, or non-profit entity, that provides social benefit to the community as a whole.

lexington

lexington

PROFILE

Existing Land Use Analysis

Lexington's existing land uses were evaluated and tabulated, showing the quantity of uses found within the corporate limits as well as within the entire planning jurisdiction. The data was arranged using total acres of each type of Land Use displayed in Table 35.

Not surprisingly, the majority of developed land within Lexington is used for single family residential purposes. In 2013, nearly one-half of all developed property in Lexington was used for single-family dwellings. In terms of total acres, single-family uses in 2013 accounted for 598.87 acres. The remaining components of residential uses represented much smaller portions of the land use picture. Residential uses with two or more units accounted for 2.6 percent of all developed land within Lexington in 2013. There are a number of contiguous residential developments surrounding Lexington which give the community the potential to alter the residential land use figures if these areas were to be annexed in the future.

Type of Land Use	Land Use Counts	Acres	
Agriculture / Open Space	48	537.82	
Commercial	318	195.86	
Developing Residential	147	143.88	
Industrial	101	171.04	
Multi-Family Residential	42	46.41	
Parks and Recreation	18	99.08	
Public / Quasi Public	73	532.65	
Residential Mobile Home	52	50.65	
Single Family Residential	2563	598.87	
Total		2376.25	
Streets/Railroads		540.75	
Corp Limits Acres 2917.00 Source: 2013 Comprehensive Development Plan, JEO Consulting Group, Inc			

Table 35: Land Use within Corporate Limits, Lexington, 2013

Overall, commercial uses in 2013 covered just over 195.86 acres, or nearly 12 percent of all developed land. Total acres put to industrial uses nearly equaled those put to commercial use, and accounted for approximately 10 percent of all developed land in 2012.

Public and quasi-public land uses accounted for nearly 30 percent of all developed land in 2013, second only to single-family residential. Parks and recreation acres accounted for the third smallest acreage, covering just over 99 acres in 2013.

Transportation uses, which include rights-of-way, railroads, and roadway systems, accounted for 18.6 acres of undeveloped land and 0.8 percent of total acreage in 2013. Undeveloped land, including transportation, agricultural uses, open space, and developing residential property accounted for 30 percent of all land within Lexington, compared to 70 percent for developed land.

Land Use Type	Land Use Count	Acres Of Extraterritorial Jurisdiction
Agricultural/Industrial	5	344.55
Commercial	11	78.11
Developing Residential	5	91.24
Industrial	16	838.31
Parks and Recreation	5	100.04
Public/Quasi Public	9	147.7
Residential	127	500.26
Single Family	112	438.04
Multifamily	1	3.25
Mobile Home	14	58.97
Agriculture/Open Space		24,180.72

Source: 2013 Comprehensive Development Plan, JEO Consulting Group, Inc.

Table 36: Extraterritorial Jurisdiction Land Use, Lexington, 2013

Lexington currently exercises its statutory authority to enforce planning jurisdiction within two miles of the corporate boundary. An evaluation of land uses within this extraterritorial jurisdiction (ETJ) is important for future development and planning activities. The land uses found outside of the corporate limits are mostly agriculture, agricultural residential, and singlefamily residential, especially to the east of the community. Due to external and internal development pressures, as well as the proximity of major transportation routes, the percentage of residential uses found within the Lexington ETJ is higher than would be typical for a Midwestern community of this size.

In addition, all land uses that are found within Lexington are also found within the ETJ. This pattern is also influenced by the urban nature of the area, as well as the land use policies Lexington has held over time. The presence of all the same land use types in the ETJ will encourage greater development activity, which in turn can influence Lexington's ability to annex and grow at an increased rate over communities located in more rural settings.



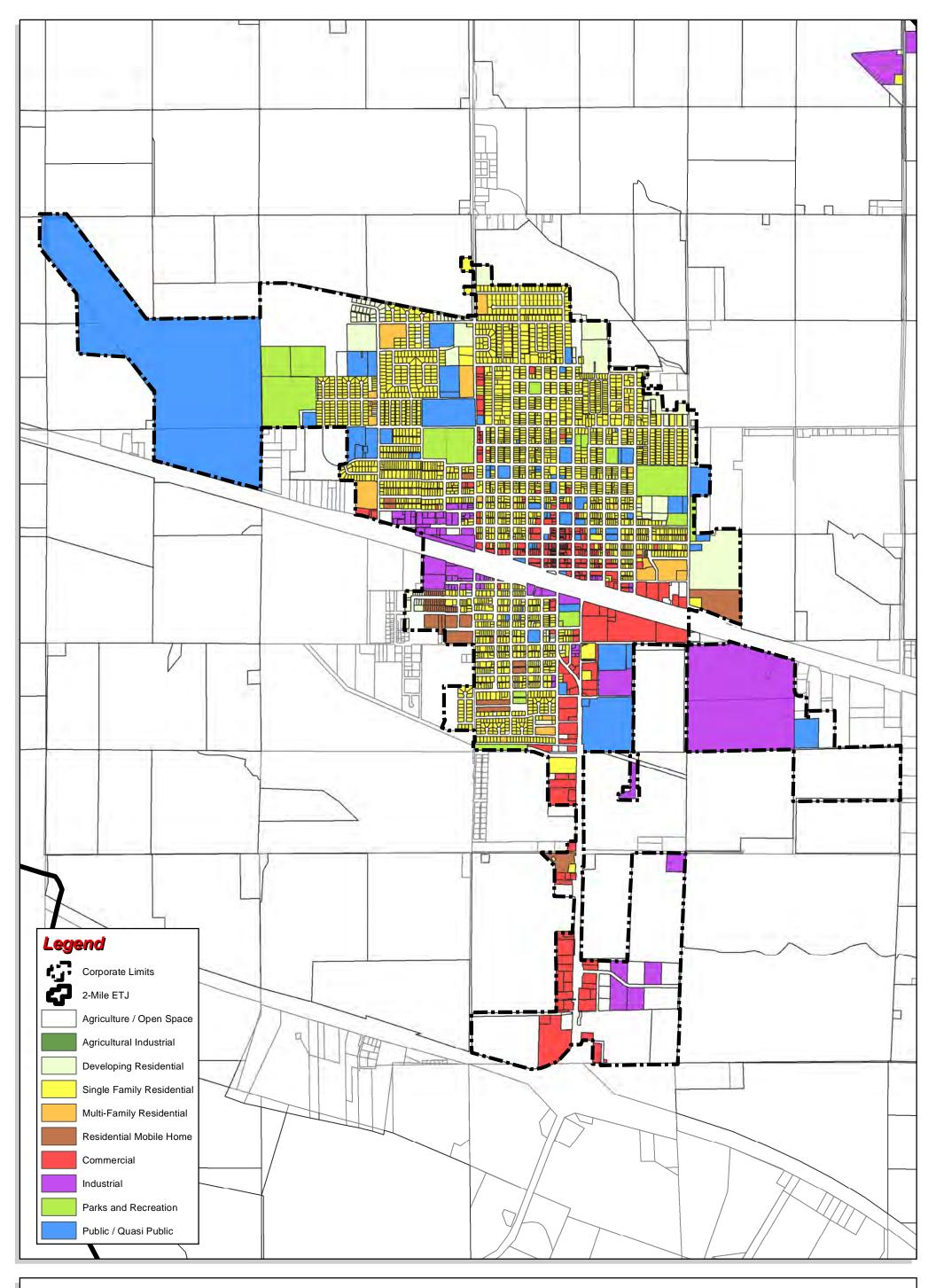
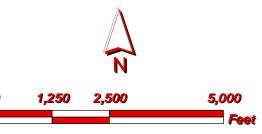


Figure 25: Existing Land Use within Corporate Limits

City of Lexington Dawson County, Nebraska

Existing Land Use Map Corporate Limits



Created By: SMS Date: April 2013 Software: ArcGIS 10 File: 100999



This map was prepared using information from record drawings supplied by JEO and/or other applicable city, county, federal, or public or private entities. JEO does not guarantee the accuracy of this map or the information used to prepare this map. This is not a scaled plat.

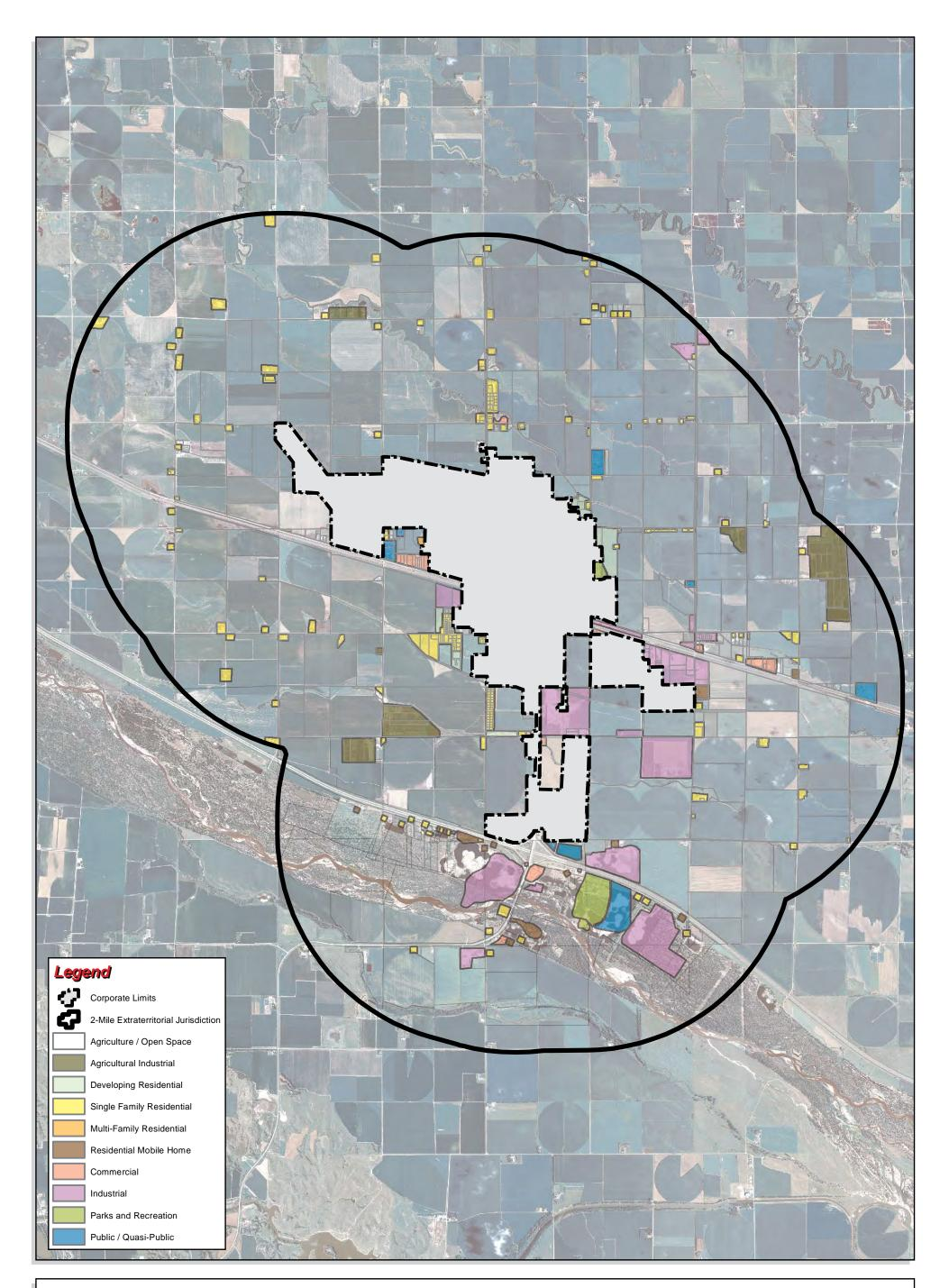


Figure 25b: Existing Land Use, Extraterritorial Jurisdiction **City of Lexington Dawson County, Nebraska**

Existing Land Use Map Extraterritorial Jurisdiction



0

Created By: SMS Date: April 2013 Software: ArcGIS 10 File: 100999 JEO CONSULTING GROUP INC

This map was prepared using information from record drawings supplied by JEO and/or other applicable city, county, federal, or public or private entities. JEO does not guarantee the accuracy of this map or the information used to prepare this map. This is not a scaled plat.

PROFILE

"The Lex-Plan 2013"

AIRPORT OVERLAY



Lexington's Jim Kelly Field Airport (KLXN) is a regional airport that began in 1946 and currently covers 275 acres two miles northwest of Lexington. The facility is open to the public and services the Lexington residents and surrounding community. It is owned by the Lexington Airport Authority. As for its yearly functions, statistics show that between June 2008 and June 2009, Jim Kelly Field Airport had 4,000 Air Taxi Operations, 2,100 Itinerant Operations, 8,100 Local Operations and 40 Military Operations. That averages to more than 38 operations per day.

According to the Federal Aviation Administration glossary, Local Operations are those operations performed by aircraft that remain in the local traffic pattern, execute simulated instrument approaches or low passes at the airport, and the operations to or from the airport and a designated practice area within a 20-mile radius of the tower. Itinerant Operations are performed by an aircraft that lands at an airport, arriving from outside the airport area, or departs an airport and leaves the airport area. This is important because the historical traffic at the Jim Kelly Field Airport has reverted back to operations similar to operations prior to 1996. From 1996 to 2007, the Jim Kelly Airport increased its yearly Itinerant Operations from 2,400 in 1995 to remain steady at about 3,800 yearly. These Itinerant Operations then declined to a yearly average of 2,100 in 2008 and 2009. The Local Operations have shared the opposite effect. After experiencing high yearly Local Operations of 8,100 from 1990 to 1995, it decreased to around 2,300 in 1996. This continued until 2008 when the Local Operations increased to its prior yearly average of 8,100 in 2008 and 2009.

The safety of the Lexington residents and passengers on aircraft are of the utmost importance to the City. Construction height limits would be most restrictive in the Inner Area. This affects the southwestern edge of Lexington.

[AIRPORT OVERLAY] Comprehensive Plan - Lexington, Nebraska

Nebraska Airport Act

The Nebraska Airport Act is a combination of three Acts. These Acts are:

State Aeronautics Department Act: 3-101 to 3-154

Revised Airports Act: 3-201 to 3-238 and 18-1502

Extraterritorial Airports Act: 3-240 to 3-244

The Nebraska Airport Act is in Nebraska Revised Statute 3-301 to 3-333. For example, if Lexington would like to expand its airport, Nebraska Revised Statute 3-203 states property needed for an airport or restricted landing area may be purchased if all parties involved agree on the terms of the acquisition. The Act further states that municipalities have eminent domain options to ensure the safety and well-being of local residents.

For further aeronautics information, Nebraska Revised Statutes 3-401 to 3-806 contain a wider range of topics such as Airport authority, property and structures, bonds, and legal matters. Lexington's decision makers should continue to refer to the above statutes and search for updated data when approving building permits in the future.

The following map, Figure 27, illustrates Lexington and the surrounding region. The largest area on the Airport Zoning Map is the Approach Zone and Turning Zone. These zones illustrate a critical distance to the airport and the angle of approach. The Lexington Airport has increased its Local Operations which include low passes at the airport. An aircraft will depart and turn for its flight path which is outlined and labeled Turning Zone. The checked paths represent the aircraft approaching the ground for a landing at the airport northwest of Lexington. It is critical and a safety requirement to restrict construction heights within these boundaries of Lexington, its extraterritorial jurisdiction, and the outlying property outside of Lexington's jurisdiction. Depending upon the location, Lexington and surrounding Dawson County landowners may be affected. The Approach Zone may restrict the height for construction of communication towers or wind turbines.



PROFILE

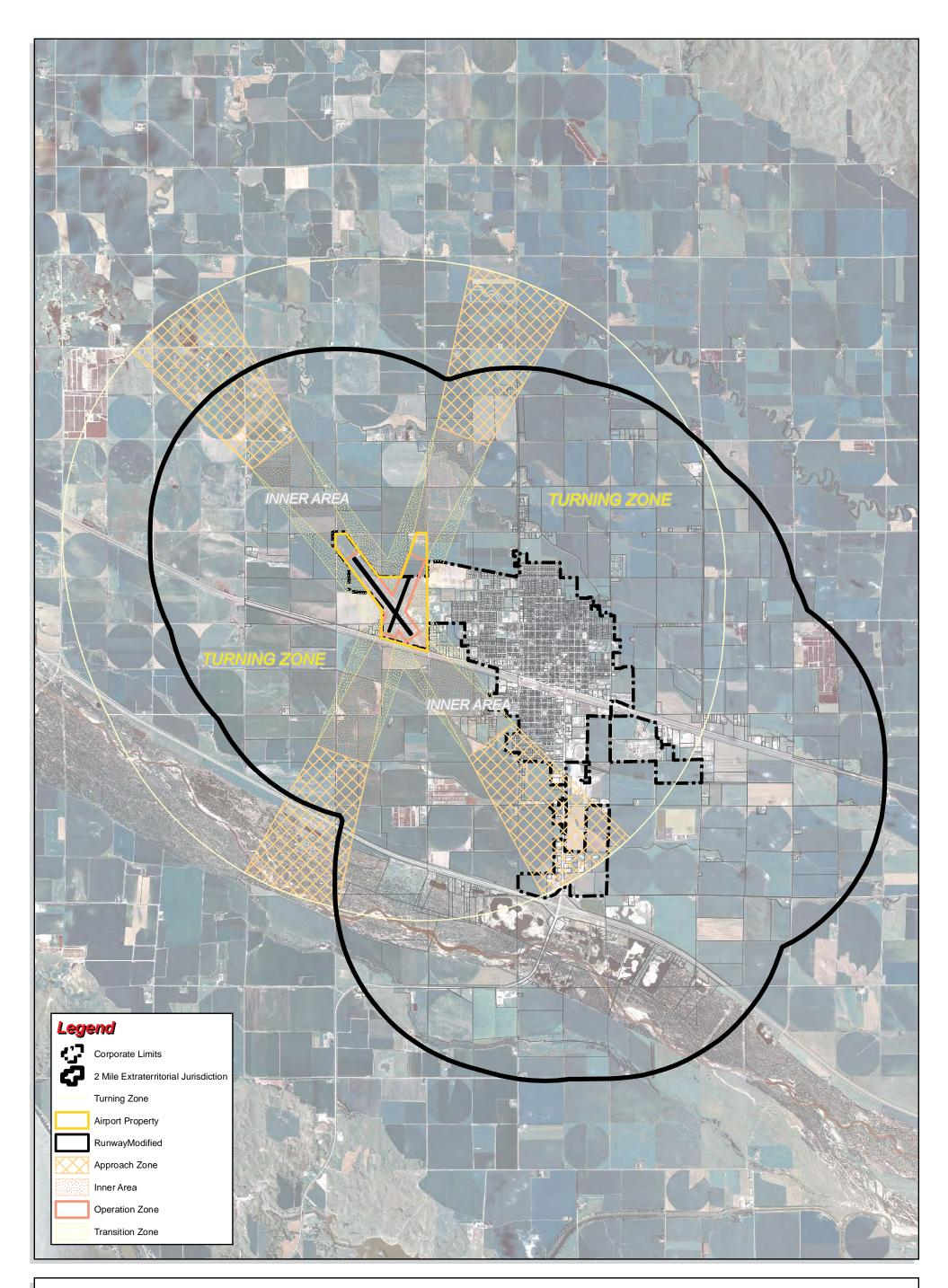
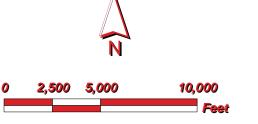


Figure 26: Jim Kelly Field Airport Overlay

City of Lexington Dawson County, Nebraska Airport Zoning



Created By: SMS Date: April 2013 Software: ArcGIS 10 File: 100999



This map was prepared using information from record drawings supplied by JEO and/or other applicable city, county, federal, or public or private entities. JEO does not guarantee the accuracy of this map or the information used to prepare this map. This is not a scaled plat.

"The Lex-Plan 2013"

INTRODUCTION

PUBLIC PARTICIPATION PROGRAM

Design Charrette MindMixer Results Focus Group Meetings Town Hall Meetings

VISIONING

Vision Statement

GOALS, OBJECTIVES, AND POLICIES

Community Goals Community Image Land Use Development Housing Public Facilities, Infrastructure, and Transportation Community and Economic Development Plan Maintenance and Implementation



Introduction

The City of Lexington committed to a process to update its Comprehensive Plan into "*The Lex-Plan 2013*" that will describe and guide the future development of the city and identify land uses in the designated growth areas within Lexington's extraterritorial jurisdiction. The process of preparing this comprehensive plan update and land use designations for the future of a community is an on-going process of goal setting and problem solving aimed at encouraging and enhancing better communities through a higher quality of life. The planning process focuses upon ways of solving existing problems within the community, and providing a management tool enabling citizens to achieve their vision for the future.

The *Envision* Lexington section of the comprehensive plan update describes how Lexington sees itself in the future. It provides both a graphic and textual forecast of changes and improvements that community leaders and residents desire to see. In order to develop these desires, community leaders, stakeholders, and residents took part in town hall meetings, focus group meetings, online input, and a design charrette. The visioning process resulted in meaningful public dialogue and the creation of preferred images of Lexington's future.

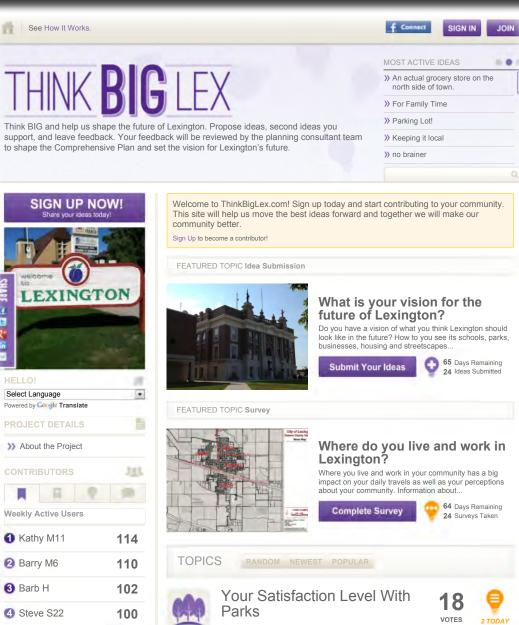
lexington

ENVISION

Public Participation Program

The public participation program for "*The Lex-Plan* 2013" was a way of obtaining community information and opinions and engaging the participants in exercises to develop visions for the community. This public input included several elements designed to create a partnership between community leaders, stakeholders, citizens, and the consultant. Public participation, input, and review are critical to the success of this project and support for this comprehensive plan update. Key components of the public participation program include:





[Public Participation Program] Comprehensive Plan - Lexington, Nebraska

"The Lex-Plan 2013"

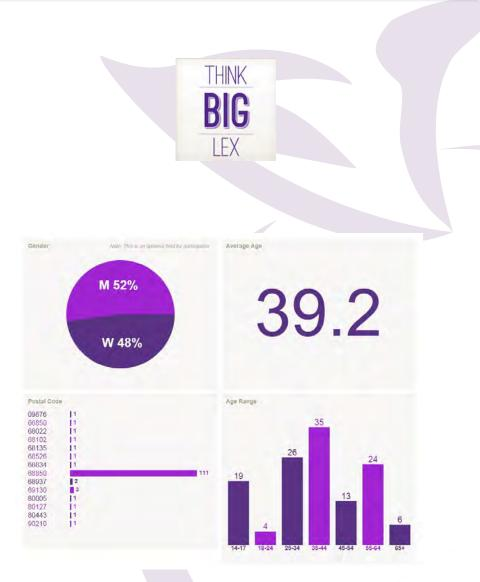
ENVISION

Design Charrette (October 24th and 25th)

A two day design charrette in which several planners, architects, and landscape architects present met with the Planning Commission, toured the community, asked questions, worked with the public, took pictures, and created sketches that represent what Lexington could look like in the future depending on how development is carried out. At the end of the charrette, the group came together and presented the various ideas and concepts that came out of the process to the general public at the second Town Hall Meeting and asked for their feedback both in person and via MindMixer site, www.ThinkBigLex.com. The team then modified sketches to reflect the desires for the public input and integrated them results into the goals and objectives for the community.

MindMixer Results (online participation)

The MindMixer site, www.ThinkBigLex.Com, is an online public forum to supplement the traditional planning process by turning over community innovation traditionally performed in conventional public meetings to the multitude of Internet users. The web platform operates as a safe, easy-to-use area where citizens can participate in community projects from the comfort of their home in the language of their choice. The site served as a virtual town hall, whereby users could generate ideas, help others evolve their ideas, and ultimately vote and prioritize the best ideas in the community. The results of the website proved to be a huge success with over 770 unique visitors participating with their comments and a total of 12,317 views, or people that looked at the site but did not register or comment.



lexington

Focus Group Meetings (September 20th, October 24th and 25th)

Focus group meetings were used to gather input from specifically identified and invited city staff, stakeholders, and residents. There were six focus group meetings with specifically identified and invited residents or stakeholder groups. Participants were identified because of their ability to provide specific information on a given topic of interest. These meetings were held on September 20, 2012, and October 24-25, 2012. The meetings generally started with a set of specific questions tailored to the particular groups, but were allowed to progress in a more conversational manner. Participants were encouraged to speak freely and answer questions completely in the hope of identify major issues facing Lexington. Since each group had specific areas of knowledge, the information gathered varied between them. The following is a summary of the strengths and issues raised by the participants in the focus group meetings:

Greatest Strengths:

Proximity to Interstate 80 The Railroad Pro-business policies of the City The Opportunity Center Quality of Life Quality and quantity of the water supply Diverse workforce with strong work ethics Available land for development Caring and generous citizenry Public School System Regional Hospital

Most Pressing Issues:

Housing More skilled laborers Image of Lexington Entryway aesthetics Odors Immigrant populations Over 17 different language spoken in Lexington Lack of Downtown Shopping Need for Residential Parking Downtown Public Transportation and/or Taxi Service

"The Lex-Plan 2013"

Town Hall Meetings (September 20th and October 25th)

Two town hall meetings were held in the evening hours on September 20 and October 25 at in the Opportunity Center for public input. The purpose of the meetings was to gather input on issues (both positive and negative) facing Lexington from the residents' perspective. At the meetings, the attendees were asked to identify various issues and come up with some strategies to address those issues. Once all responses were recorded, participants were invited to identify the issues on aerial photography/maps, if applicable.

Input was gathered through the use of a modified opportunities analysis. Participants were asked eleven questions about their perceptions of Lexington. The questions were presented in an open-ended style, designed to encourage multiple answers and group discussion. All responses were recorded. It should be noted that individual residents will vary as to their views about Lexington as it exists today and how it should exist in the future. By asking questions in a public format such as this, participants work to form a consensus-based list that identifies and prioritizes the most commonly held views. This process allows all views to be shared with the community, so that no view is left out.

Visioning

"The Lex-Plan 2013" visioning process took what was learned in the public participation component and combined it with the city demographics and existing conditions found in the Profile chapter of this update. This combination led to the development of a vision, goals, objectives, and policies that will aid decision makers as development occurs within Lexington's extraterritorial jurisdiction.

Visioning is a process of evaluating present conditions, identifying problem areas, and bringing about consensus on how to overcome the concerns and existing problems to manage the growth and change of the City of Lexington. By determining the strengths and weaknesses, Lexington can decide its desires of the future and how to achieve those aspirations. By developing a realistic path for decision making matters, Lexington can fulfill its vision for the future.

Change in demographics and continual growth in population have shaped Lexington over the past twenty years. The community has embraced its future and determined its goals through the public input of its residents. This shared vision of Lexington includes everyone and decisions will be made with its residents in mind for a vibrant future. Key components to "*The Lex Plan 2013*" are the forward thinking model of how Lexington will develop in the next twenty years.

Vision Statement

A vision statement for Lexington was created based upon various meetings, charrette process, and interactions throughout the planning process of updating the Comprehensive Plan. This vision statement and a series of guiding principles create the foundation of developing the goals, objective, and polices. In turn, these elements also define the Future Land Use Plan.

Lexington is a diverse and family oriented community bound together by shared values and a commitment to excellence where citizens, businesses and civic leaders are partners in building a quality environment to live, learn, and work.

ENVISION

lexington

Goals, Objectives and Policies

The vision of Lexington can be translated into broad based goals and objectives that will be used to guide, direct, and base future decisions on growth and development in Lexington and its 2 mile extraterritorial jurisdiction. The goals will help show the broader view for the decision makers to evaluate and consider its decision based upon the growth of the entire city and not just one small land transaction of Lexington. The objectives in this update will create consistency in decision making to help make smooth transitions as the Lexington grows and redevelops. Goals, objectives, and policies also reiterate the residents of Lexington and their input of how they prefer to see the city grow.

The goals and objectives are further developed into policies with action plans. This chapter aims to provide the kind of "day-to-day" direction and monitoring that will be useful in implementing "*The Lex-Plan 2013*" and realizing its vision. Consensus on "what is good land use?" and "how to manage change in order to provide the greatest benefit to the city and its residents?" is formed. Lexington's goals, objectives and policies attempt to address various issues, regarding the question of "how" to plan for Lexington's future.

"The Lex-Plan 2013"

Categories of Goals, Objectives and Policies

"The Lex-Plan 2013" topics to be addressed:

Community Image

Land Use and Development

Housing

Public Facilities, Infrastructure, and Transportation

Communnity and Economic Development

Plan Maintentence and Implementation

"A broad-stroke comment or aspiration"

Goals are the desires and projected state of affairs which the community intends to achieve. Goals are the most general statement of future preferences and outcomes, and set a broad framework for objectives and policies. Goals should be established in a manner that is clearly understood and allows them to be accomplished. It is noted that the goals may need to be modified or changed from time to time to continue to reflect community preferences.

"What is the desired outcome?"

Objectives provide the intermediate steps that guide the community in its future decisions. Objectives provide direction and benchmarks that can be used to monitor progress. Objectives also help maintain support and interest in Plan implementation by providing tangible actions that provide perceptible results. By actually observing and participating Plan activities and their results, community residents are allowed to involve themselves in the evolution of their community, which enhances their support for the Plan and instills excitement for continued involvement.

"How to make it happen or what needs to be done"

Policies give more detail and describe the actions needed to achieve the desired goal of the community. Policies are part of the value system linking goals with action. Policies represent plans of action that guide decisions in order to achieve rational outcomes, and are concerned with defining and implementing the goals and objectives of "*The Lex Plan 2013*." The adopted policies synthesize the information from the existing growth condition and responses from the public input process in order to develop solutions or actions that will achieve the various goals. Policies are a means to achieving the goals established by the community and they imply a clear commitment to the city's future development.

The following represent general Community Goals for Lexington:

- 1. Strive to improve the quality of life and sense of community for all residents of Lexington.
- 2. Foster the value of family in Lexington. Encourage the development of local action to preserve and strengthen families, while emphasizing Lexington's cultural diversity.
- 3. Implement appropriate community and economic developments to achieve an increase in the population of Lexington by an estimated 1.2 percent per year for the next 20 years, or 2,603 people, requiring up to 821 net additional housing units, by 2033.
- 4. Provide all residents with access to a variety of safe, decent, sanitary housing types, including elderly households and persons with disabilities.
- 5. Stabilize and diversify the economic base in Lexington to create and expand employment opportunities and better the job situation for existing and incoming households.
- 6. Preserve and improve the physical appearance and character of Lexington, including the Downtown and the Highway 283, 21, and 30 corridors.
- 7. Update and maintain the community land use plan and zoning and subdivision regulations.
- 8. Maintain a community and economic development program with a process capable of providing both job stability and growth. Improved jobs for youth and young adults should be given top priority. Community development activities should include both development and redevelopment initiatives.
- 9. Maintain a modern utility system. Future public facilities, services and transportation systems will need to be both updated and expanded during the planning period.
- **10.** Encourage an ongoing forum for citizen participation to build consensus for local action associated with improved economic and social conditions in Lexington.
- 11. Include the Community's citizens in the ongoing update of the Lexington Comprehensive Plan.



[Goals, Objectives and Policies] Comprehensive Plan - Lexington, Nebraska

Community Image

Goal 1

Establish Community Initiatives supportive of population growth and improved economic conditions for the Lexington citizenry.

Objective 1.1 Increase the population in Lexington by 1.2 percent annually.

Policy 1.1.1

Create housing, facilities and services to maintain the older adult population of Lexington. Attempt to attract seniors living in rural Dawson County to retire in Lexington.

"The Lex-Plan 2013"

Policy 1.1.2

Plan and implement programs to higher density infill redevelopment.

Policy 1.1.3

Maintain and improve both public and private services, business and industry in Lexington, in an effort to increase and diversify employment opportunities.

Policy 1.1.4

Housing initiatives should be coupled with job creation activities.

Policy 1.1.5

Promote Lexington as a great place to live, work, raise a family and retire.

[Goals, Objectives And Policies] Comprehensive Plan - Lexington, Nebraska



Community Image

Goal 1 (con't.)

Objective 1.2 Improve and beautify Lexington.

Policy 1.2.1 Remove dilapidated buildings. Promote infill developments on vacant land areas.

Policy 1.2.2

Encourage the planting of landscapes and the maintenance and preservation of trees.

Policy 1.2.3

Improve streetscapes in Lexington, by fully implementing the Community Tree Program and enhancing Plum Creek Parkway and Highway 30.

Policy 1.2.4

Implement the downtown revitalization plan, including greenery, landscape and façade restoration.

Policy 1.2.5

Build upon recent efforts to enhance the overall physical appearance of the City.

Goal 2

Secure resources for the future betterment of Lexington.

Objective 2.1

Create and implement a program of securing both public and private funding to finance improved living conditions and job creation in Lexington.

Policy 2.1.1

Create public / private partnerships for the development and redevelopment of residential, commercial and industrial areas in Lexington.

Policy 2.1.2

Maintain a program of actively pursuing federal, state and local funds, to preserve and improve the community.

"The Lex-Plan 2013"

Land Use and Development

Goal 1

Adopt a land use plan capable of fulfilling the residential, recreational, social, shopping, and employment needs of the Lexington community citizenry through the year 2033.

Objective 1.1 Maximize the existing land areas presently served by municipal infrastructure.

Policy 1.1.1

Designate between 350 to 425 acres of land area for future residential development.

Policy 1.1.2

Increase residential land use density in established neighborhoods having redevelopment potential. Focus efforts on residential neighborhoods included in the five designated redevelopment areas within the City of Lexington.

Policy 1.1.3 Conduct infill residential development activities.

Policy 1.1.4

Locate future higher density residential developments to buffer commercial and industrial areas from lower density single family and duplex developments.

Objective 1.2

Designate future commercial land areas that provide greatest access for both locals and highway travelers.

Policy 1.2.1

Maintain existing and expand all general commercial and service land uses in the Downtown and existing Highway 283, 21, and 30 corridors.

[Goals, Objectives And Policies] Comprehensive Plan - Lexington, Nebraska

lexington

Land Use and Development

Goal 1 (con't.)

Policy 1.2.2

Future highway commercial land areas should be concentrated along the existing Highway 283 and 30 corridors with neighborhood commercial uses along portions of north and south Adams Street.

Policy 1.2.3

The Adams Street Corridor should be utilized, in conjunction with Prospect Road, as a heavy vehicle route to prevent trucks from using Jackson Street as a north / south route. This new route would temporarily help alleviate traffic congestion in Downtown Lexington until the proposed east truck by-pass is constructed.

Policy 1.2.4

Large scale commercial development, big box retailers, motel / hotel and fast food outlets are planned to continue to develop along the Plum Creek Parkway (Highway 283) commercial corridor. These uses are ideally located to attract Interstate 80 travelers and serve Lexington residents.

Objective 1.3

Designate up to 1,200 acres for industrial land use. Developments should be compatible with neighboring land uses, while optimizing the ability to attract new and appropriate industrial types to Lexington, throughout the 25-year planning period.

Policy 1.3.1

Future industrial areas should be located along the Union Pacific Railroad corridor where railway spurs exist, in the southeast portion of the community, and in areas along the east truck by-pass.

Objective 1.4

Encourage increased planned open spaces / recreational areas in Lexington. Focus should be on additional athletic fields and linear trails connecting individual parks, schools and other public facilities.

Policy 1.4.1

Continue efforts to fully develop the new park facilities in conjunction with future development of residential growth areas identified in the north / northeast and southwest portion of the City. Concurrently, existing parks and recreational facilities are in need of rehabilitation, as well as upgraded playground equipment to accommodate the needs of persons with disabilities.

"The Lex-Plan 2013"

Land Use and Development

Goal 1 (con't.)

Policy 1.4.2

Maintain a program of sufficient open spaces and parklands in Lexington at such locations as is necessary to provide outdoor recreation, to conserve natural resources and to preserve historical sites and as a means of giving the Community a sense of identity.

Policy 1.4.3

Encourage the development of a trails system in Lexington that serves the residents of the Community and provides connections to planned regional trail systems between North Platte and Grand Island and identified as the Platte Canyons and the Big Bend Trails Development Plans, part of the "Nebraska Network of Discovery" trails plan.

Policy 1.4.4

Explore opportunities with Dawson County and the Natural Resources District to develop a trail connecting Johnson Lake to the community.

Objective 1.5

Maintain proper land use development ordinances and regulations in Lexington.

Policy 1.5.1

Adopt revised zoning and subdivision regulations, while maintaining appropriate building codes, all which conform to the future land use plan of the City and are compatible with current development trends and local attitudes.

Policy 1.5.2

Utilize both voluntary and involuntary annexation policies in conformance with Nebraska State Statutes. These policies should serve as a guide to integrate residential, commercial and industrial growth areas.

ENVISION

lexington

Land Use and Development

Goal 2

Adopt a land use plan supportive of redevelopment efforts in Lexington.

Objective 2.1

Prioritize redevelopment efforts to address areas of greatest needs for renovation and restoration.

Policy 2.1.1

Areas of greatest redevelopment need in Lexington include the Downtown and adjacent residential neighborhoods, the existing industrial and residential areas along the Railway corridor, Adams Street and redevelopment areas abutting the Plum Creek Parkway (Highway 283 corridor).

Policy 2.1.2

Continue to conduct blight / substandard determination studies and redevelopment plans in areas of greatest redevelopment need and opportunity.

Objective 2.2

Create programs of redevelopment that combine selected residential uses with neighborhood (local) commercial land uses.

Policy 2.2.1

Emphasize mixed land uses in the Downtown which promote general commercial, service, public and residential activities.

Objective 2.3

Utilize both public and private resources to finance redevelopment efforts in Lexington. This would include the use of local, state and federal funding sources to aid in financing redevelopment programs.

Policy 2.3.1

Utilize all available public programs of financing to aid in funding redevelopment programs including, but not limited to HOME funds, tax increment financing, community development block grants, Moving Ahead for Progress in the 21st Century (MAP-21), Nebraska Housing Trust Fund, etc.

Policy 2.3.2

Continue to support the redevelopment budget to assist in financing both redevelopment planning and implementation programs.

"The Lex-Plan 2013"

Land Use and Development

Goal 3

Adopt a land use plan that encourages the preservation and protection of environmental resources.

Objective 3.1

Future development should be encouraged to locate in areas which are free of environmental problems related to ground and surface water features, soil and topographic slope. As an example, identified residential growth areas northeast of the community are not located within 100-year flood plain areas.

Policy 3.1.1

Preserve unique and sensitive or critical natural areas within the extraterritorial jurisdiction of Lexington from adverse development. These areas include bodies of water, unique scenic vistas, and unique natural habitats, associated with the Platte River environs.

Policy 3.1.2

Restrict intensive agricultural developments, such as large scale feedlot operations, to develop or expand within the two-mile extraterritorial jurisdiction of Lexington.

Policy 3.1.3

Future development and redevelopment activities should be supported by a modern infrastructure system of public and private utilities.

Policy 3.1.4

All future, major developments in Lexington should be accompanied with a stormwater drainage plan. Usage fees should provide the necessary funding to develop the City-wide stormwater drainage system.

Policy 3.1.5

All new development / redevelopment activities should include a safe and sanitary environment, free of air, water and noise pollution.

[GOALS, OBJECTIVES AND POLICIES] Comprehensive Plan - Lexington, Nebraska

lexington

Housing

Goal 1 Provide all Lexington residents with access to a variety of safe, affordable and sanitary housing types.

Objective 1.1

Establish a plan of action for the development of residential options for residents of all ages and income levels.

Policy 1.1.1

Develop up to 821 units of housing in Lexington during the next 20 years. Plan for both rental and owner housing units for all income levels, age sectors, and family types / sizes in the Community.

Policy 1.1.2

Plan housing for a) new households, b) the replacement of up to 40 percent of substandard housing units and c) affordable units for local households with a housing cost burden status.

Policy 1.1.3

Provide additional housing in Lexington to eliminate the pent-up demand for housing for the current citizens of the community, especially families and retirees and non-traditional households.

Policy 1.1.4

Develop housing programs and projects to alleviate any housing vacancy deficiency that might occur in Lexington, during the planning period.

Policy 1.1.5

Plan for a continuum of residential options for retirees and other older adults in Lexington and Dawson County.

Policy 1.1.6

Produce housing for special populations, including both owner and rental options for persons with a disability. Participate in the state-wide "home modification" program for persons with disabilities and the elderly.

[GOALS, OBJECTIVES AND POLICIES] Comprehensive Plan - Lexington, Nebraska

"The Lex-Plan 2013"

Housing

Goal 1 (con't.)

Policy 1.1.7

Actively pursue affordable housing programs available from local, state and federal agencies / departments.

Policy 1.1.8

Maintain a minimum community housing vacancy rate of seven percent for modern, marketable housing stock.

Policy 1.1.9

Encourage future residential development which is compatible and complements existing neighborhoods.

Objective 1.2

Protect and preserve both existing and future neighborhoods through programs that support best building practices.

Policy 1.2.1

Rehabilitate up to 30 housing units, annually, in Lexington, by 2033.

Policy 1.2.2

Remove and replace up to 80 units of housing that are substantially deteriorated, by 2033.

Policy 1.2.3

Enforce existing building, plumbing, electrical, and fire codes for all residential developments, to ensure Lexington residents live in sound, decent, affordable housing.

Policy 1.2.4

Promote maximum energy efficient housing standards and provide incentives for implementation.

Policy 1.2.5

All new residential development should be served by a modern municipal utility system.

lexington

Housing

Goal 2

Coordinate housing programs with economic development efforts and available public and private funding sources.

Objective 2.1

Maximize local public and private resources and organizations to assist in the promotion and development of housing opportunities.

Policy 2.1.1

Secure grants and other financial assistance to develop owner and renter housing rehabilitation / repair programs for low-and moderate income households to upgrade their homes to minimum housing quality standards.

Policy 2.1.2

Coordinate the development of affordable housing needs of Lexington with related educational, health and social services programs, both public and private.

Policy 2.1.3

Support and utilize the State of Nebraska Consolidated Housing Plan to create affordable housing opportunities in Lexington.

Policy 2.1.4

Promote housing opportunities in and around the Downtown, by either replacing the substantially deteriorated structures or converting the upper floors of commercial buildings to residential use.

Policy 2.1.5

Develop and adopt regulations which encourage development of affordable housing subdivisions.

[GOALS, OBJECTIVES AND POLICIES] Comprehensive Plan - Lexington, Nebraska

"The Lex-Plan 2013"

Public Facilities, Infrastructure and Transportation

Goal 1

Maintain and improve the existing public facilities and utilities in Lexington and develop, as needed, new facilities and services to reflect the community's needs and demands.

Objective 1.1

Provide public services and education in an efficient and economic manner in order to protect and enhance the safety and welfare of Lexington residents.

Policy 1.1.1

Ensure public services are expanded to keep pace with population growth.

Policy 1.1.2

Continue to maintain and improve school facilities to encourage and support excellence in education.

Policy 1.1.3

Reinforce and develop continuing education programs to address current and future needs of youths, new families, adults and senior citizens. Continue to develop such continuing education opportunities such as English as a Second Language and Spanish Language classes for local adults and professionals desiring to learn a second language.

Policy 1.1.4

Provide adequate law enforcement and fire protection services, with increased emphasis on community relations as well as adequate civil defense and emergency service. Ensure facilities necessary to support such services are available throughout the Community and promote the coordination of these services among the various governmental and quasi-governmental entities.

lexington

Public Facilities, Infrastructure and Transportation

Goal 1 (con't.)

Objective 1.2

Preserve and expand existing parks and open spaces throughout the community to provide improved recreational opportunities in Lexington.

Policy 1.2.1

Provide and improve recreation programs for the youth, elderly, persons with disabilities and families.

Policy 1.2.2

Implement a linear hike / biker trails plan to connect existing City parks and buffer varied land uses throughout the Community.

Policy 1.2.3

The City of Lexington should strive to apply for Federal and State programs such as MAP-21 grants to develop linear trails for expanded recreational opportunities for current and future residents.

Objective 1.3

Maintain the provision of facilities and services necessary to prevent pollution of the environment. Provide sewage treatment; refuse collection and disposal, street cleaning, flood control, and similar environmental control processes.

Policy 1.3.1

Provide adequate, efficient and appropriate utilities and services throughout the community of Lexington to existing and future residential, recreational, commercial and industrial areas.

ENVISION

Public Facilities, Infrastructure and Transportation

Goal 1 (con't.)

Policy 1.3.2

Maintain an adequate supply of potable water and expanded distribution system suitable for present and future consumption and fire protection within Lexington.

Policy 1.3.3

Educate developers and the general public on solid waste management and the recycling of materials.

Policy 1.3.4

Coordinate developments with the future land use plan to target the portions of the community ideally suited for development, where all appropriate infrastructures can be extended in a cost effective manner.

Goal 2

Provide an efficient transportation system throughout Lexington for the safe and efficient movement of people, goods and services.

Objective 2.1

Maintain and adopt a coordinated plan for maintenance, improvement, and future location of all streets, roads, and highways in the community, including paving, curbs, gutters, and street lighting.

Policy 2.1.1

Maintain design standards and policies for various classes of streets, roads and highways to enhance the function and safety of the roadway and street system in Lexington.

Policy 2.1.2

Coordinate the future land use plan and the One- and Six Year Street Improvements Plans, to prepare the City of Lexington for future growth and development.

Policy 2.1.3

New residential developments in Lexington should have appropriate and adequate streets, curbs, gutters and sidewalks. [GOALS, OBJECTIVES AND POLICIES] Comprehensive Plan - Lexington, Nebraska

lexington

ENVISION

Public Facilities, Infrastructure and Transportation

Goal 2 (con't.)

Objective 2.2

Downtown Lexington serves as a hub of retail commerce, government, public services and social activities. As such, a renewed emphasis on landscaping and pedestrian movement is recommended.

Policy 2.2.1

Reinforce recent Downtown revitalization efforts by implementing redevelopment techniques such as tax increment financing, historic preservation tax credits and CDBG projects in Downtown Lexington.

Policy 2.2.2

Concentrate efforts within the Downtown to alleviate conflicts between pedestrians and motorized vehicles, particularly along Jackson Street.

Policy 2.2.3

Partially "screen" parking areas with shrubbery and flowering plants to enhance the appearance of the Downtown.

Community & Economic Development

Goal 1

Utilize the Lexington Comprehensive Plan as a community and economic development resource and guide.

Objective 1.1

Maximize economic opportunities for all residents by fostering increased employment and business types in Lexington.

Policy 1.1.1

Foster creation of up to 1,000 new jobs in Lexington, by 2033.

[GOALS, OBJECTIVES AND POLICIES] Comprehensive Plan - Lexington, Nebraska

"The Lex-Plan 2013"

Community & Economic Development

Goal 1 (con't.)

Policy 1.1.2

Focus efforts of business and industrial development to attract new companies that diversify Lexington's employment opportunities.

Policy 1.1.3

Create a business stewardship program to ensure the continuation of well established businesses in Lexington.

Policy 1.1.4

Provide incentives to encourage former residents of the community to move back to Lexington to start their own businesses in order to provide a broader selection of services and employment options to the citizens of Lexington.

Policy 1.1.5

Utilize local technical and financial resources to assist existing and future businesses and industries to exist, develop and grow.

Policy 1.1.6

Continue and improve working relationships with Regional and State organizations / agencies, to promote economic development in Lexington.

Policy 1.1.7

Encourage the development of industries that will utilize local resources.

Policy 1.1.8

Promote the development and continuation of industrial businesses that are "light and heavy manufacturing" in nature, and / or do not produce products and pollutants detrimental to the health, safety and welfare of the community.

Policy 1.1.9

Provide infrastructure and needed amenities to support future growth of commercial, industrial and residential tracts.

Policy 1.1.10

Utilize Federal, State and Local governmental incentives to recruit and retain job opportunities.

[GOALS, OBJECTIVES AND POLICIES] Comprehensive Plan - Lexington, Nebraska

ENVISION

lexington

Community & Economic Development

Goal 2

Community and economic development practices should strive to both stabilize and improve the Lexington economy.

Objective 2.1

Proper renovation, adaptive reuse, additions and new construction activities should be an objective in Lexington.

Policy 1.2.1

Encourage local reinvestment in Lexington by both the private sector and the City.

Policy 1.2.2

Encourage the revitalization or removal of vacant and substantially deteriorated commercial / industrial buildings in Lexington.

Policy 1.2.3

Enhance the attractiveness of the business and industrial areas in Lexington through revitalization and beautification efforts.

Policy 1.2.4

Expand shopping facilities, thus opportunities to attract non-local businesses.

Policy 1.2.5

Promote the existence and development of commercial / business types that will maximize the opportunity for job creation and future job quantity and quality.

Policy 1.2.6

Utilize the potential of the Lexington Area Chamber of Commerce, Dawson Area Development, Lexington Foundation, Community Redevelopment Authority (CRA), Greater Lexington Corporation, state and city government, local public power companies and other existing and potential organizations or special committees for technical and financial assistance for securing new economic development activities.

[GOALS, OBJECTIVES AND POLICIES] Comprehensive Plan - Lexington, Nebraska

ENVISION

"The Lex-Plan 2013"

Plan Maintenance and Implementation

Goal 1

Maintain a current and modern comprehensive plan and regulatory ordinances.

Objective 1.1

Update the Lexington Comprehensive Plan annually.

Policy 1.1.1

Establish an annual review process of the Comprehensive Plan and associated zoning and subdivision regulations. Elected officials and local governmental volunteers and community and economic development groups should be involved in this review.



"The Lex-Plan 2013" ACHIEVE



ACHIEVE

"The Lex-Plan 2013"

ACHIEVE LEXINGTON

The *Achieve* Section of "*The Lex-Plan 2013*" builds upon the previous chapters by describing the various plan elements that will be used to manage *future* growth and development. Using the vision, goals, objectives and policies previously established, this section will help readers understand how and where Lexington will grow as the result of the community's future vision. Managing and guiding future change can be accomplished in many ways, with varying degrees of public and private influence. This chapter aims to develop an understanding that provides appropriate public guidance that encourages and facilitates intelligent and sustainable growth patterns with enough flexibility to allow the market to fluctuate and respond to its changing demands and influences.

The process of achieving the shared vision for the community depends upon the realization of several components. Each component, by itself, represents and identifies improvements or changes that will differentiate Lexington in twenty years. The various components can be separated based upon the following ideas:

INTRODUCTION

POPULATION PROJECTIONS

FUTURE LAND USE Future Land Use Map Land Use Designations

URBAN DESIGN

Corridor Enhancement Greenfield Development Infill Development Redevelopment

PARK AND RECREATION PLAN

Inventory and Existing Conditions Park System Analysis and Service Areas Recommendations Park Land Dedication

TRANSPORTATION SYSTEM PLAN

Existing Transportation Profile Future Transporation Plan



[INTRODUCTION] Comprehensive Plan - Lexington, Nebraska


Population Projections

For a complete analysis of population projections please refer back to the *Profile Section* of this plan. The following projections show a realistic population growth from the modest growth of the past decade to the more robust growth spurt experienced in the 1990's.

Due to the uncertainty of economics and the unknown future, these indicate different scenarios that may be encountered in Lexington through the year 2030.

The population projections for Lexington are as follows:

ACHIEVE



Population Projection] Comprehensive Plan - Lexington, Nebraska

ACHIEVE

"The Lex-Plan 2013"

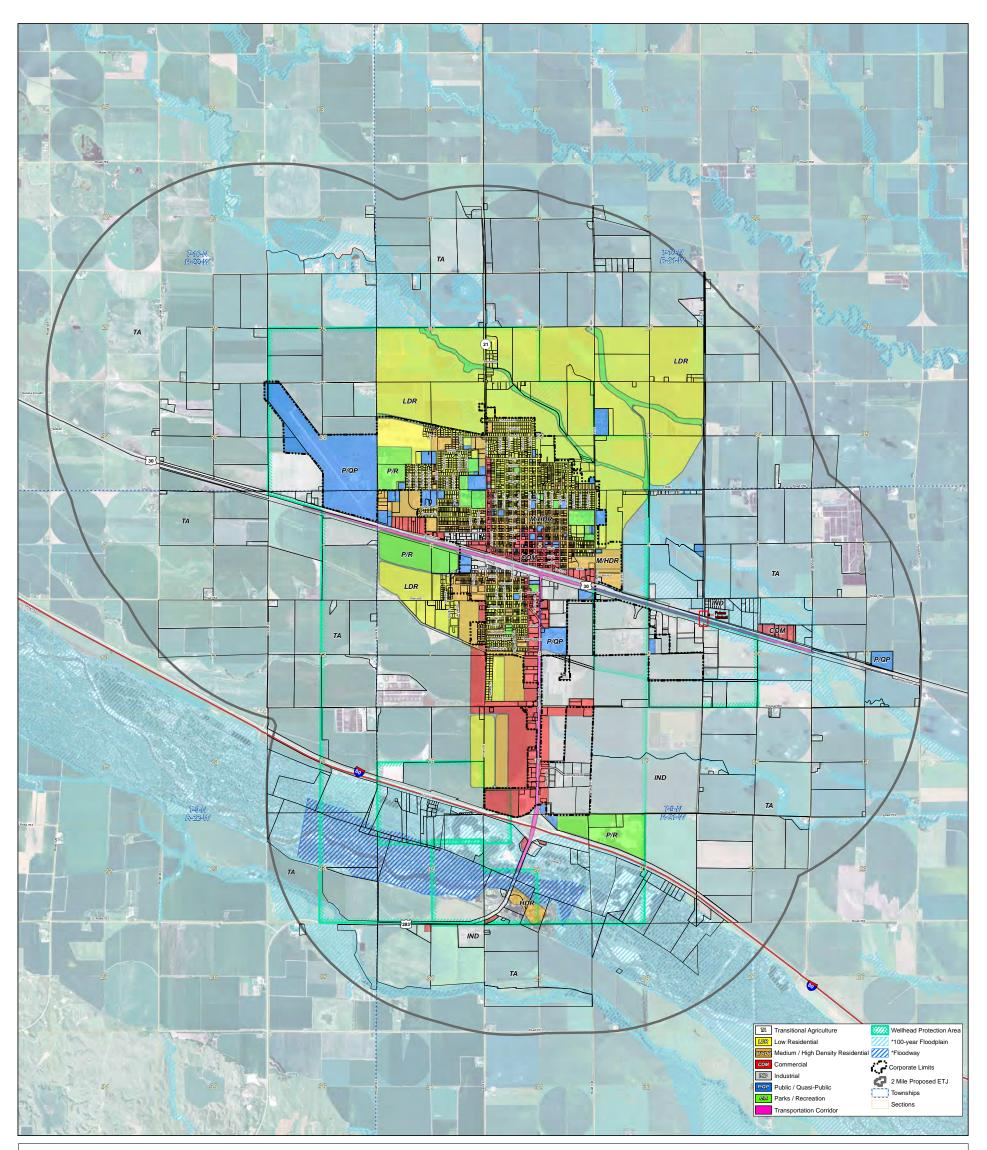
Future Land Use


The component focuses on the development of Lexington as it expands and redevelops within the corporate limit as well as its extraterritorial jurisdiction. The existing land use conditions and analysis were covered in the previous *Profile Section* of "*The Lex-Plan 2013*".



ACHIEVE

lexington







"The Lex-Plan 2013"



ACHIEVE

lexington

Land Use Designations

A. Transitional Agriculture (TA)

The Transitional Agriculture land use area is intended to accommodate continued agriculture uses, while allowing for residential development. These areas are located outside the corporate limits where transition is appropriate between existing agriculture uses and more dense development. Characteristics of the TA category include:

Location in areas outside the corporate limits where City services (water and sanitary sewer) will be difficult and/or costly to provide.

Location in areas outside the corporate limits determined to have unique or sensitive natural areas, including stream corridors, tree stands, floodplain, wetlands, and natural habitat areas.

Accessory buildings are at a scale between typical suburban development and farm buildings.

Uses within this area include agricultural uses (except livestock feeding operations), wineries, single-family residential, churches, parks/recreation/ open space, and associated accessory uses.

B. Low Density Residential (LDR)

The Low Density Residential land use area is intended for typical suburban scale residential development densities. This category represents one of the most common residential land use types, and is located throughout town and in the one-mile zoning jurisdiction. Characteristics of the LDR category include:

Locations throughout town to provide convenient access to transportation routes, commercial areas, jobs, schools, parks and recreation areas, and public services.

Accessory structures should be limited in size to reinforce the pedestrian scale of neighborhoods.

Pedestrian connectivity will be important; the public sidewalk and trail system should provide adequate opportunities for residents to walk t o destinations or for enjoyment.

The area will include densities ranging from one to four dwelling units per acre.

Uses within this area include single- and two-family residential dwellings, public and quasi-public uses, parks, group homes, and home occupations.

Land Use Designations

C. Medium Density Residential (MDR)

The Medium Density Residential land use area is intended to provide higher residential densities than LDR, but still commonly found within urban neighborhoods. This area will also have a significant role as a transitional use between most commercial areas and lower density residential development. Characteristics of the MDR category include:

Locations throughout town where uses can serve as transitions that buffer and/or screen lower density residential uses from commercial uses and major streets.

All areas should provide a mixture of housing styles, types, and occupancy levels in order to meet the housing needs and socio-economic abilities of all residents.

Neighborhood parks and open spaces should be included in all new developments and provided with access to the City's Trail System.

Pedestrian connectivity will be important; the public sidewalk system should provide adequate opportunities for residents to walk to destinations or for enjoyment.

The area will include densities ranging from three to 10 dwelling units per acre.

Uses within this area include single- and two-family residential dwellings, public and quasi-public uses, group homes, and home occupations.

e X I

D. High Density Residential (HDR)

The High Density Residential land use area is intended to accommodate denser residential development. This area would support apartment complex-types development, or a mixture of townhomes and apartments. The location of this area is intended to act as a buffer between more intensive commercial uses and lower density residential uses. Characteristics of the HDR category include:

Location where uses can serve as a transition between lower density residential areas and commercial uses.

Location in areas adequately served by transportation facilities, and near abundant employment opportunities.

Opportunities for outdoor recreation and open space will be an important design element.

Pedestrian connectivity with and between developments shall be required through use of the public sidewalk and trail systems, such pedestrian opportunities will compensate for the density of development.

The area will include densities ranging from nine to 15 dwelling units per acre.

Residential alternatives should be allowed, including units with varying numbers of bedrooms, and live/work units.

Uses within the area include single-, two-, and multi-family dwellings, with a focus on group homes, multiple-family and multiple-story structures.

ACHIE

UTURE LAND USE] Comprehensive Plan - Lexington, Nebraska

ACHIEVE

"The Lex-Plan 2013"

E. Commercial (COM)

The Commercial land use includes the community's downtown and other areas that encompass all retail, office and service uses. Commercial uses may vary widely in their intensity of use and impact, varying from low intensity offices, specialty shops, and indoor storage to more intensive uses such as gas stations, restaurants, grocery stores, sales and service, or automobile repair. The lots in the downtown area are usually small and the area offers higher pedestrian access. Parking in the downtown area is handled by on-street parking while other commercial areas have parking lots that are often shared by adjacent uses.

Each area designated as commercial in the land use plan may not be appropriate for every commercial zoning district. The appropriateness of a commercial district for a particular piece of property will depend on a review of all the elements of the Comprehensive Plan. The Commercial land use includes the Central Business District, General Commercial, and Highway Commercial.

Characteristics of the COM category include:

Central Business District

General Commercial

Highway Commercial

Central Business District

Located in original downtown, the intensity of particular uses suited to the character of the surrounding area.

Neighborhood should be served by small-scale commercial developments, providing uses that serve the convenience and daily needs of nearby residents, while offering a destination cultural flare.

Pedestrian scale and orientation will be an important design consideration for commercial businesses of all types. Pedestrian linkage of this area to other neighborhoods shall be incorporated through sidewalk and trail connections.

The design and exterior surface treatments should reinforce existing development patterns consistent with the character of the area and of Lexington.

Landscaping, fences, and walkways should be used to screen and buffer commercial uses from residential uses; the scale of which should be appropriate to the relationship between the uses.

Uses within this area do not include those generally associated with big box stores, large open parking lots, or industrial uses, such as warehousing/distribution, manufacturing and production, etc.

E. Commercial (COM)

General Commercial

Located throughout town, the intensity of particular uses suited to the character of the surrounding area.

Larger, more intense commercial developments located nearer to major streets.

Neighborhoods should be served by small-scale commercial developments, providing uses that serve the convenience and daily needs of nearby residents.

Pedestrian scale and orientation will be an important design consideration for commercial projects of all sizes. Commercial areas shall be connected by residential neighborhoods through sidewalks and/or community trails.

The design and exterior surface treatments should reinforce existing development patterns; in newly developing areas design themes should strengthen the overall image of the development consistent with the character of Lexington.

Landscaping, berms, fences, and setbacks should be used to screen and buffer commercial uses from residential uses; the scale of which should be appropriate to the relationship between the uses.

Uses within this area do not include those generally associated with big box commercial uses or industrial uses, such as storage, warehousing/ distribution, manufacturing and production, etc.

Highway Commercial

Located throughout town along major corridors, the intensity of particular uses suited to the character of the surrounding area.

Larger, more intense commercial developments located nearer to major streets.

Neighborhoods should be served by small-scale commercial developments where appropriate, providing uses that serve the convenience and daily needs of nearby residents.

Pedestrian scale and orientation will be an important design consideration for commercial projects of all sizes. Commercial areas should be connected to other neighborhoods where possible through sidewalks and/or community trails.

The design and exterior surface treatments should reinforce existing development patterns; in newly developing areas design themes should strengthen the overall image of the development consistent with the character of Lexington.

Landscaping, berms, fences, and setbacks should be used to screen and buffer commercial uses from residential uses; the scale of which should be appropriate to the relationship between the uses.

Uses within this area do not include those generally associated with industrial uses, such as warehousing/distribution, manufacturing and production, etc.

[FUTURE LAND USE] Comprehensive Plan - Lexington, Nebraska 118

ACHIEVE

F. Industrial (IND)

The Industrial land use area includes both light and heavy industrial designations. Location is important, as proximity to major streets and railroad can help ensure heavy traffic avoids residential areas and prominent pedestrian activity centers. Careful consideration shall be given before designation of any industrial uses so as not to encroach upon or conflict with less intrusive uses or destroy important new corridors. The light land use area is intended to accommodate smaller, less intensive industrial uses, compared to those that are larger and have more intensive industrial activity.

Characteristics of the IND category include:

Light Industrial

Locations that cater to the specific needs of the user, providing a level of water, sewer, and electrical capacity, closeness to major transportation routes, and lot sizes necessary to accommodate initial development and potential future expansions.

Uses shall emit a minimal amount of noise, odor, waste, and other operational byproducts.

Significant landscaping and buffering should be used to screen Light Industrial uses from view of nearby residential areas, other conflicting land uses and important view corridors.

The design and exterior surface treatments should reinforce existing development patterns; in newly developing areas design themes should strengthen the overall image of the development consistent with the character of Lexington.

Uses within this area include warehousing, distribution, light manufacturing, production companies, and employment centers.

Heavy Industrial

Locations that cater to the specific needs of the user, providing a level of water, sewer, and electrical capacity, closeness to major transportation routes, and lot sizes necessary to accommodate initial development and potential future expansions.

Uses shall emit a minimal amount of noise, odor, waste, and other operational by-products or take measures to contain such impacts in-site.

Significant landscaping and buffering should be used to screen Heavy Industrial uses from view of nearby residential areas, other conflicting land uses, important view corridors, major streets, and pedestrian activity centers; certain use components should be screened from view off-site, such as delivery and pick-up areas, outdoor storage, and trash receptacles; fences should not be used alone to provide screening.

The design and exterior surface treatments should reinforce existing development patterns; in newly developing areas design themes should strengthen the overall image of the development consistent with the character of Lexington.

Uses within this area include warehousing, distribution, manufacturing, and production companies.

G. Public/Quasi-Public (P/QP)

The Public/Quasi-Public land use areas are intended to provide easy, convenient access for residents the common activities of daily life. However, the areas identified on the map tend to be already developed with uses specific to this category. The reason for this is that speculation with respect to future public and quasi-public uses can artificially inflate the underlying land value to the detriment of the city finances and community residents. In addition, not all existing or proposed public and/or quasi-public land uses are identified by way of Public/Quasi-Public Land Use designation since these uses are typically allowed outright or by conditional use in varying residential and commercial zoning districts. Characteristics of the P/QP category include:

Locations dispersed throughout town, near activity centers and major streets.

Locations that provide an opportunity to share facilities between uses, such as library, park, community center, or post office.

Uses within this area include public facilities, municipal properties, and schools.

Structures should model appropriate architectural design elements, high quality construction techniques, and appropriate materials and finishes.

I. Transportation Corridor

ACHIEVE

The *Transportation Corridor* use area is an overlay intended to follow Highway 30 and Highway 283 through Lexington's Corporate Limits and Extraterritorial Jurisdiction. Uses in this corridor would be allowed through the underlying land use designation but building orientation, increased landscaping, design guidelines, and use of frontage roads are encouraged.

H. Parks / Recreation (P/R)

The Parks and Recreation land use area accommodates those undeveloped properties that are intended to benefit the public by remaining undeveloped as open space or parks. However, many of the areas identified tend to be already developed with uses specific to this category. The reason for this is that speculation with respect to future public and quasi-public uses can artificially inflate the underlying land value to the detriment of the city finances and community residents. In addition, not all existing or proposed parks, recreation, and open space land uses are identified by way of Parks and Recreation Land Use designation since these uses are typically allowed outright or by conditional use in varying residential and commercial zoning districts. Characteristics of the P/R category include:

Locations that are dispersed throughout the community for easy access, or are important and appropriate to the function served.

Uses within this area include parks, passive and active recreation areas, ball fields, trails, and natural areas, as well as drainage and flood control structures such as detention or retention facilities, drainage swales, and floodplain areas.

The Lex-Plan 2013"

[FUTURE LAND USE] Comprehensive Plan - Lexington, Nebraska



URBAN DESIGN

Corridor Enhancement

As the front door to a community, a corridor's first impression on visitors is crucial, as it will either draw them into a town, or encourage them to continue on their way. Usually utilitarian in appearance, these access routes are an opportunity for small towns and can be significantly improved by modest aesthetic improvements such as trees and shrub plantings, attractive lighting, and trails and sidewalks. Interstate 80 is lined with small towns similar to Lexington, but by implementing these simple improvements along key corridors, such as Plum Creek Parkway and Highway 30, Lexington can enhance its reputation for being a destination and draw travelers off the beaten path and further into the community.

Plum Creek Parkway Entrance Streetscaping

As the primary gateway into the City of Lexington, the I-80 exit for Plum Creek Parkway should provide an enjoyable experience and draw people toward the heart of the town. The first crucial step in this process will be enhancing the initial view from Interstate 80. Landscaping along the Interstate 80 corridor will help draw attention to the exit as a destination, and a sculpted and landscaped berm will provide an appealing buffer to the sand and gravel pits located just north of the interstate on the east side of the exit.

With their prominent location on Plum Creek Parkway, Walmart, NDOR, and the Military Museum will benefit from additional landscaping, dramatically increasing the 'curb' appeal to visitors and providing a sense of place and community pride. A new trail will connect the existing trail along Plum Creek Parkway to a proposed recreation area on the current site of the gravel and sand pits.

As can be seen in the image of proposed improvements to Plum Creek Parkway, the experience for pedestrians and bikers utilizing the trail could be greatly enhanced by implementing some of these modest improvements. Similar streetscape elements such as landscaping, lighting, and wayfinding will further beautify Lexington's 'front door' as visitors travel north along the corridor.

[URBAN DESIGN] Comprehensive Plan - Lexington, Nebraska

ACHIEVE

Corridor Enhancements: Plum Creek Parkway Streetscape

Native plantings, fencing, and a meandering trail along the Plum Creek Parkway create an attractive community entrance.





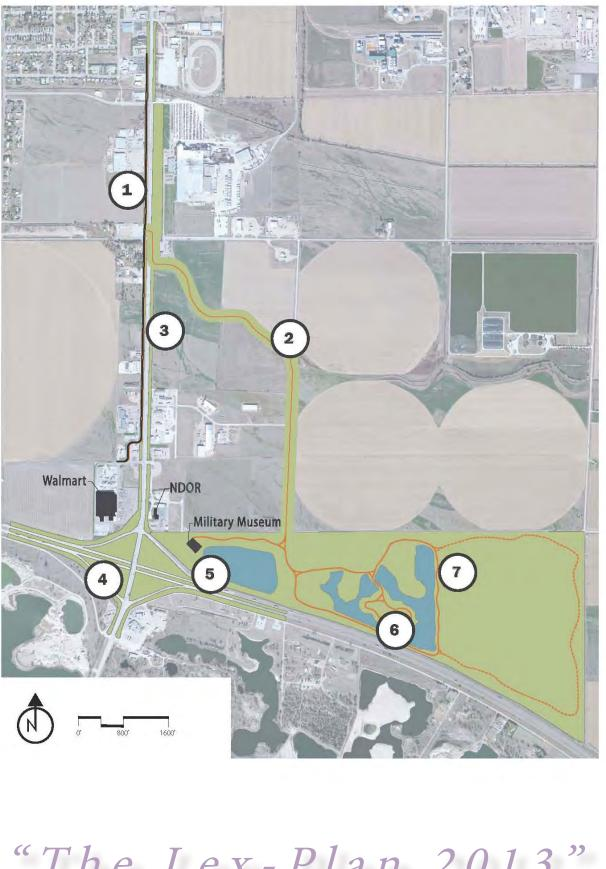
Corridor Enhancements: Plum Creek Parkway Entrance Streetscaping

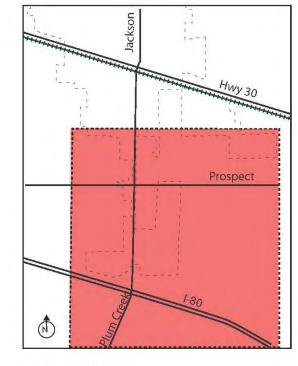


-) Existing Trail
-) New Trail



- I-80 ROW Landscaping
- Landscaped Grounds
- Sculptured and Landscaped Berm
- Future Recreation Area Phase 1 & 2





LOCATION MAP Figure 28: Plum Creek Parkway Entrance, Lexington

"The Lex-Plan 2013" ACHIEVE

Corridor Enhancements: Highway 30 Road Diet

Reducing Highway 30 to three lanes provides more space for landscaping creating a safer and more beautiful front door into downtown Lexington

ACHIEVE



Existing Conditions along Highway 30

Highway 30 Road Diet

The Highway 30 Corridor is another ideal gateway to implement streetscape enhancements in order to create a more appealing experience for visitors coming from the east and west. By implementing a 'road diet,' whereby the number of lanes is reduced, which allows for enhanced landscaping, sidewalks, and lighting along the highway, the corridor can become appealing to pedestrians and bicyclists, as well as vehicular traffic.



Proposed Improvements to Highway 30

Figure 29: Highway 30 Diet

Downtown Gateway

The viaduct over the railroad lines is a major landmark for the community. Sculptural elements, such as colored LED lights on the grain elevators and Jackson Street Bridge help establish a sense of place and could be incorporated to create an iconic gateway into Downtown Lexington.

Corridor Enhancements: Downtown Gateway

Colored LED lights on the Jackson Street bridge and grain elevators create an iconic entrance to downtown Lexington



Greenfield Development

Lexington has two areas outside of town that are ideal for new development. These developments will fit in with the existing urban fabric of the town, connecting the new growth seamlessly with the existing neighborhoods. While building on the residential character of Lexington's existing neighborhoods, they will provide new centers for their respective neighborhoods. Mixed uses, such as apartments built above retail and office space, are encouraged, as well as a diversity of housing types. The sites are also no larger than a ¹/₄ mile across, making everything in the neighborhood within a comfortable 5 minute walk.

Greenfield Development: "Aging in Place" Neighborhood Design Concept

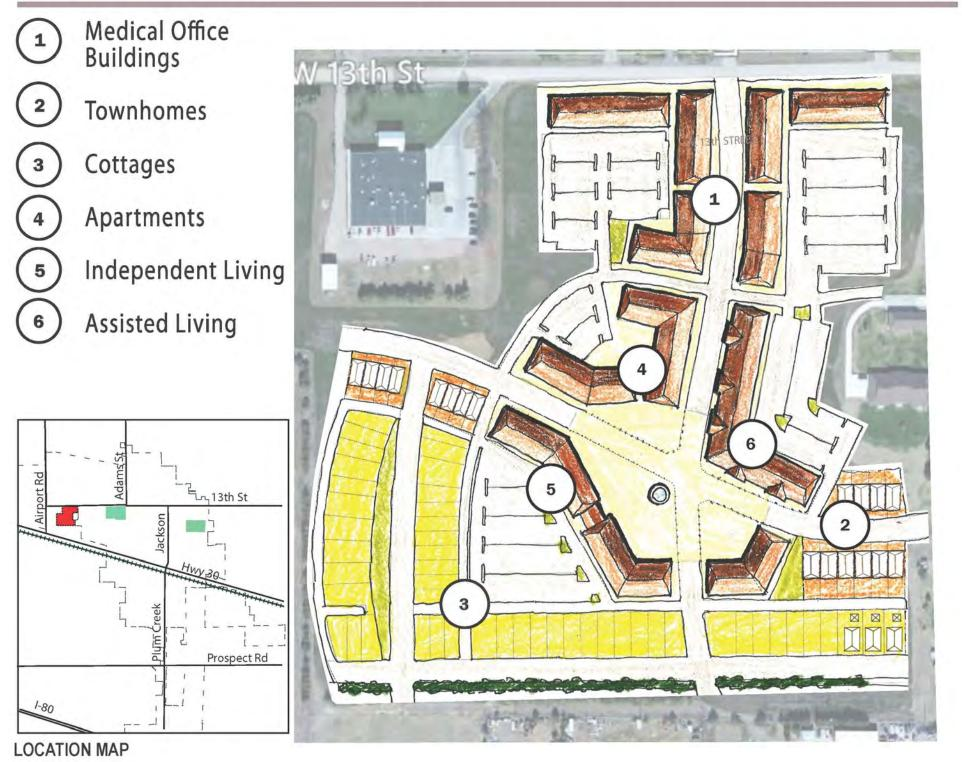


Figure 31: "Aging in Place" Neighborhood Design, Lexington

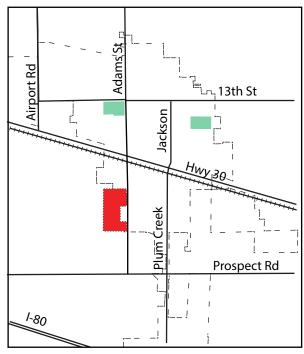
"Aging in Place" Neighborhood Design Concept

Strategically located to the west of the hospital, the northwest greenfield site provides senior residents with an entire spectrum of living options, including cottages, townhomes, apartments, independent living, and assisted living care facilities. This combination of living options allows residents to age in place, transitioning to new residential typologies as they require additional care, without having to leave their neighborhood. Medical offices on site and the new hospital facilities in close proximity provide convenient, quick access for residents' healthcare needs. The creation of a central plaza allows the residents to interact and gather, strengthening the sense of community for the entire neighborhood as they transition from one stage of life to another.

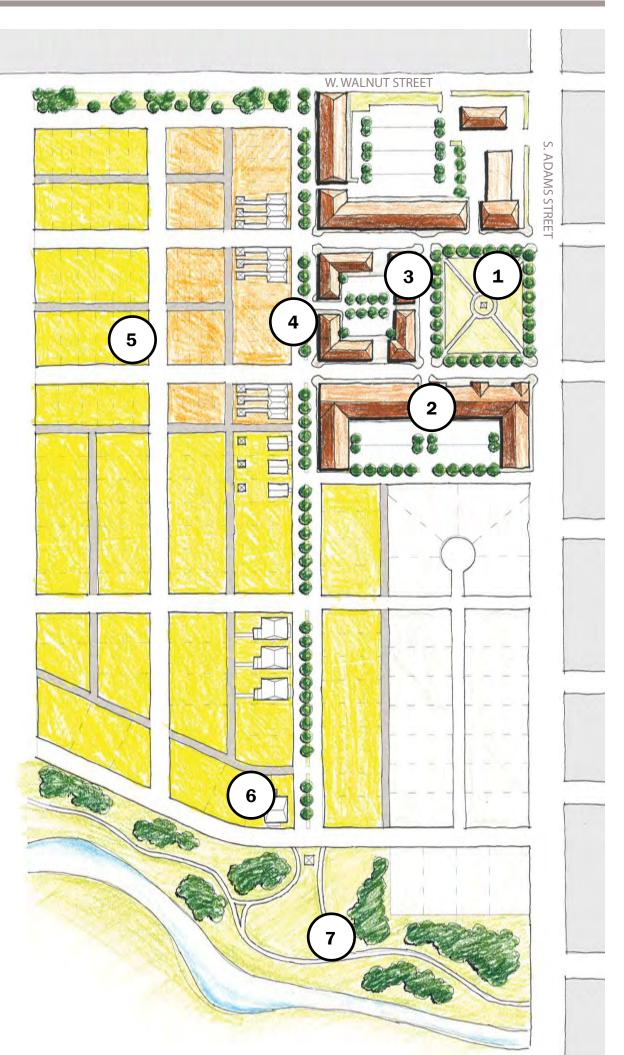
[URBAN DESIGN] Comprehensive Plan - Lexington, Nebraska

Greenfield Development: Southwest Neighborhood Design Concept

- 1 2 3 4 5 6 7
 - Neighborhood Square
 - Mixed Use Buildings
 - Apartments
 - Townhomes
 - Single Family Houses
 - Estate Homes
 - Greenway



LOCATION MAP Figure 32: Southwest Neigborhood Design, Lexington



Southwest Neighborhood Design Concept

A Traditional Neighborhood Development (TND) that implements the ideas of connectivity and walkability is proposed for an undeveloped tract of land in southwest Lexington. Framed by mixed use and apartment buildings, a public neighborhood square anchors the northeast portion of the site. The neighborhood boasts a wealth of housing typologies including townhomes, single family cottages, and larger estate lots, which are connected by a grand boulevard running north to south. The development provides access with streets to the north and east, connecting to the existing urban fabric of Lexington. A small drainage ditch runs adjacent to the southern border of the site, best suited for siting walking trails and open space for the neighborhood.

Lexington, Nebraska

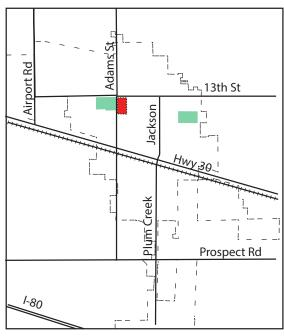
INFILL DEVELOPMENT

Lexington contains many opportunities to develop within the existing boundaries of the town. Redeveloping these areas creates an opportunity for more activity and community growth in the heart of Lexington. Additionally, infill development will occur within existing neighborhoods as the housing stock ages and homes need to be rebuilt. As infill occurs, guidance should be provided to ensure that new development is contextual with the existing neighborhood fabric.

Infill Development: Adams Street Redevelopment

Redevelopment Area

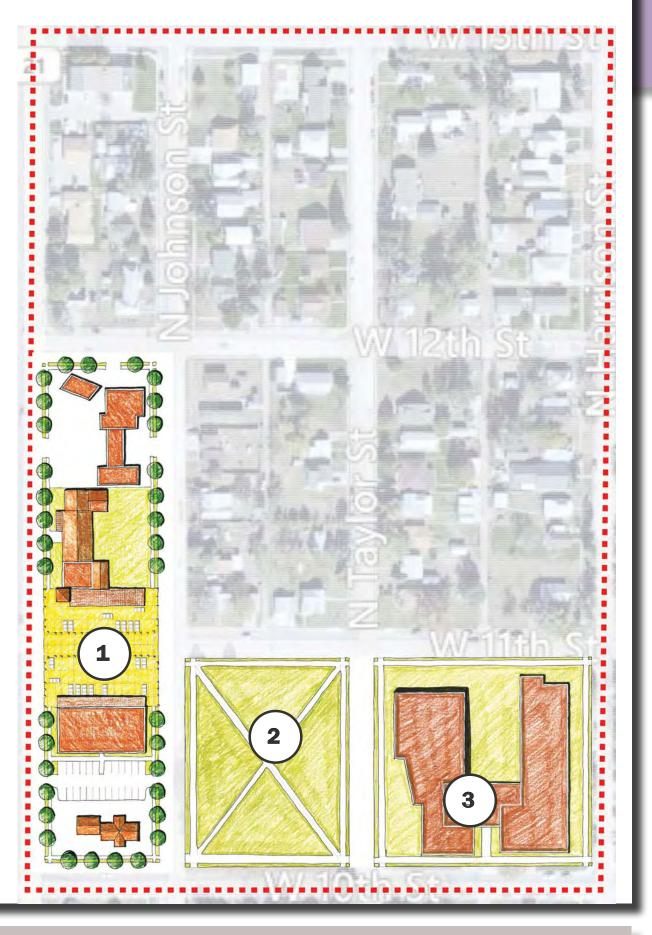
- Proposed Market Plaza New Park/Playground
-) School Additions



LOCATION MAP

lexi

Figure 33: Adams Street Redevelopment, Lexington



Adams Street Redevelopment


One area of opportunity is the Adams Street Redevelopment Area, which is bounded by 13th Street on the north, 10th Street on the south, Adams Street on the west, and Harrison Street on the east. The redevelopment area includes an expansion of Bryan Elementary School, a new joint use park, and a new plaza on 11th Street between Johnson Street and Adams Street. Eleventh Street will continue to function as a vehicular street; bollards will separate vehicular traffic from pedestrian while a different paving texture will delineate the plaza. The space will function as a 'parking plaza,' where a grid pattern on the ground plane demarcates drive aisles and parking stalls. The space can also be closed off to vehicles, allowing for street vendors, food trucks, farmers market and other programmed activities to take place on the plaza. Arcades on the buildings fronting the plaza could provide a place for temporary stores and other 'pop up' shops to set up, creating an incubator space for small businesses. A new mixed use building is proposed on the south side of the plaza, helping to define the space while fulfilling the need for more high quality apartment type housing in Lexington. Neighborhood residents will provide a critical mass of people, helping to make the plaza a vibrant, active space.

[URBAN DESIGN] Comprehensive Plan - Lexington, Nebraska

ACHIEVE

Infill Development: Market Plaza Concept





Rendering of proposed plaza

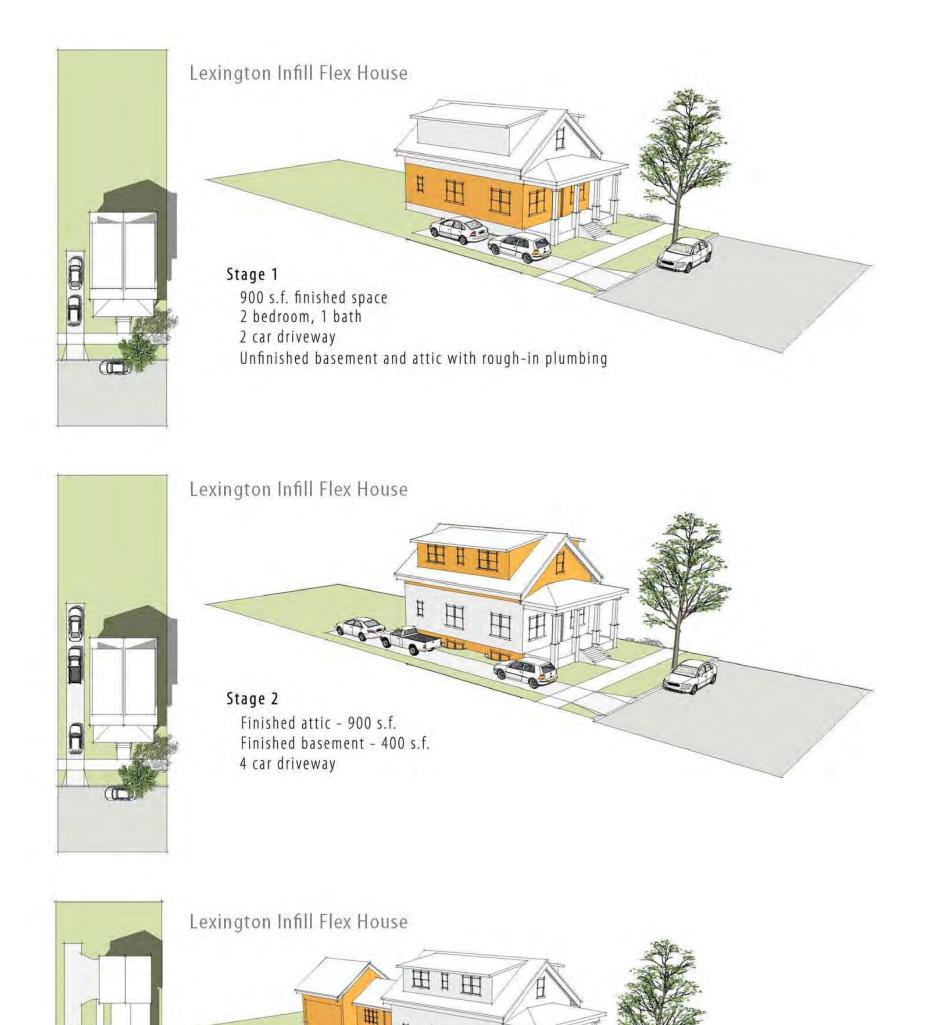
lexington

Flex House Concept

A Flex House is a single-family housing typology that provides a manageable introduction to home ownership. At initial construction, the finished living area starts at only 900 square feet, but is expandable through a series of phases to include additional living space totaling over 2000 square feet. The first stage is a typical single family dwelling consisting of two bedrooms and one bathroom. An unfinished basement and attic with plumbing, electrical, and heating and air conditioning systems roughed in provides the opportunity for easy expansion into the basement and second story during stage two. This allows for the total square footage of the house to be more than doubled as homeowner needs increase and resources become available. The final stage allows for the addition of a two car garage and two additional bedrooms.

The Flex House concept addresses several housing needs in Lexington. First and foremost, it provides affordable, owneroccupied housing. Another benefit is that they can be built on a single infill lot to replace a single dilapidated home in a stable neighborhood, or several could act as a catalyst to revitalize a troubled area, providing a versatile option for the City of Lexington.

Infill Development: Flex House Concept





Stage 3 Rear addition - 2 bedrooms 2 car garage addition

Figure 34: Flex House, Urban Design, Lexington





7

Typical City Block Redevelopment Concept

The two block area directly north of City Hall provides a 'typical' opportunity for more dense family housing. Two options serve as prototypes that could be utilized throughout the community when the opportunity for redevelopment presents itself.

Block option 1 shows multifamily housing opportunities including a courtyard apartment and an apartment building fronting onto a public park. The community green space creates a public amenity, providing a place for neighborhood activity and resident interaction.

Block option 2 focuses on single family development, ranging from higher density townhomes to flex houses and cottages fronting a pocket park. This option allows the existing church on the northeast corner to remain an active element of the community. Flex homes are an appropriate typology for these blocks because they can replace houses individually, neither displacing current residents nor requiring a major redevelopment. This model allows for incremental growth as both family size and income allow. The central pocket park provides a great central gathering space for not only cottage residents, but for the entire surrounding neighborhood.

Over time, the properties within the area will redevelop to create more activity in the community, as well as give visitors a reason to make Lexington a destination along Interstate 80. The continued change and energy will not only encourage visitors to come back, but will also help Lexington develop a sense of place and community pride.

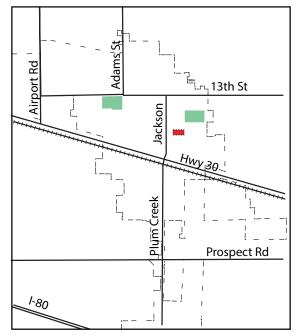
Infill Development: Typical City Block Redevelopment Concept

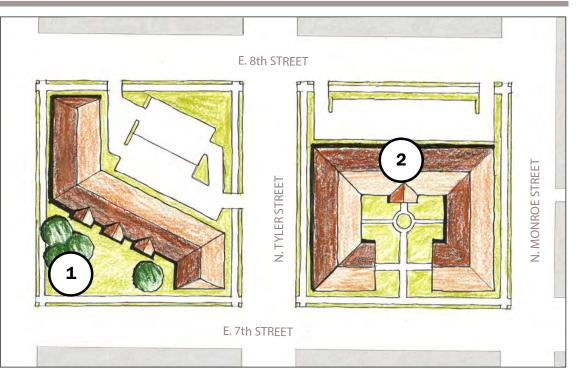
BLOCK OPTION 1

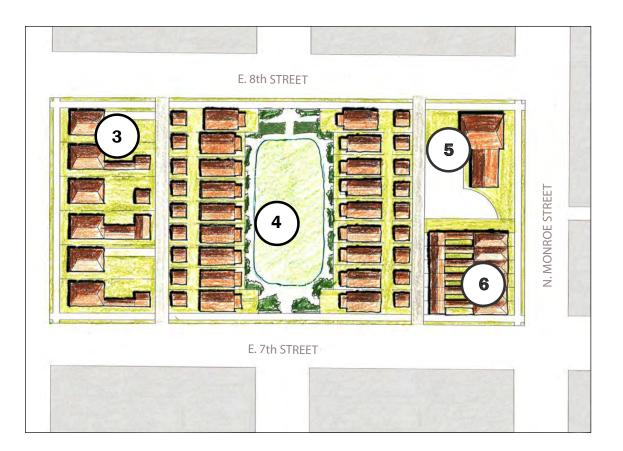
- Apartments fronting open space
- **Courtyard Apartments**

BLOCK OPTION 2

- 3) Flex Homes
 -) Cottages facing pocket park
 -) Existing Church
 - Difference Townhomes







LOCATION MAP

Figure 35: Typical City Block Redevelopment Options, Lexington

lexington **Comprehensive Plan** - Lexington, Nebraska



"The Lex-Plan 2013" ACHIEVE

PARKS AND RECREATION



"The Lex-Plan 2013"

ACHIEVE

PARK AND RECREATION PLAN

The Lexington Parks and Recreation portion of "*The Lex-Plan 2013*" will create a tool for the City for developing priorities regarding the improvement of existing facilities and the expansion of the overall parks system.

An estimated 100 acres of land in the City of Lexington are currently used for parks and recreational complexes. This acreage does not include school parks described herein but represents only 1.02 acres of park land per 100 people in the community currently. Based on the 2010 census population of 10,230, the current park land is about 50 percent less than the planning standard of two acres per 100 people. The City maintains a wide range of park types from natural reserves to dedicated parks with playground equipment and ball fields, however, an increased effort to expand park and recreation land area needs to remain a continued focus during the next 20-30 year planning period.



Throughout the planning period of this Comprehensive Plan, the City of Lexington must develop additional park and recreation facilities in conjunction with population increases and, at the same time, upgrade existing facilities. Planning Standards indicate that the City will need to develop at least 100 more acres of park and recreational land by 2030. Such parks and recreational land should be linked to each other and the various public facilities in the community by linear trails.

During the discussions about an updated Lexington Comprehensive Plan, a desire was expressed to go into greater detail regarding the park and recreation system and the City's Parks and Trails Plan. This plan was developed under the direction of the Comprehensive Development Plan Steering Committee, with the assistance of a special focus group made up of local athletic and recreation organizations, as well as the ideas and comments that came out of the Town Hall meetings, a charrette process and other various focus groups. Based upon public input, current conditions, notable deficiencies, and future growth projections of Lexington, a Park Service Area Map (Figure 45) and Trails Concept Map (Figure 52) have been created, along with a list of recommendations for each existing and proposed park and recreational facility.

Existing Park and Facility Conditions

The City of Lexington manages eight park facilities, including the skate park and family aquatic center, which are located within two of the City parks. This section has a listing of the condition and capacity of all these facilities along with photos of the facilities. Table 38 lists the nationally accepted standard criteria for how the various types of parks and recreation facilities in Lexington were classified. In addition to the park facilities, the City maintains a trail system, currently in a relatively early stage of development.



Classification	General Description	Location Criteria/ Service Area	Size Criteria
Mini-Park	Used to address limited, isolated or unique recreational needs.	Less than a ¹ / ₄ mile distance in residential setting.	Between 2500 sq. ft. and one acre in size.
Neighborhood Park	Basic unit of the park system and serves as the recreational and social focus of the neighborhood. Focus is on informal active and passive recreation.	¹ / ₄ to ¹ / ₂ mile distance and uninterrupted by non-residential roads and other physical barriers.	5 acres is considered minimum size. 5 to 10 acres is optimal.
School Park	Depending on circumstances, combining parks with school sites can fulfill the space requirements for other classes of parks, such as neighborhood, community, sports complex, and special use.	Determined by location of school district property.	Variable – depends on function.
Community Park	Serves broader purpose than neighborhood park. Focus is on meeting community-based recreation needs, as well as preserving unique landscapes and open spaces.	Determined by the quality and suitability of the site. Usually serves two or more neighborhood and ½ to 3 mile distance.	As needed to accommodate desired uses. Usually between 30 and 50 acres.
Large Urban Park	Serve a broader purpose than community parks and are used when community and neighborhood parks are not adequate to serve the needs of the community. Focus is on meeting community- based recreational needs, as well as preserving unique landscapes and open spaces.	Determined by the quality and suitability of the site. Usually serves the entire community.	As needed to accommodate desired uses. Usually a minimum of 50 acres, with 75 or more acres being optimal.
Natural Resource Areas	Lands set aside for preservation of significant natural resources, remnant landscapes, open space, and visual aesthetics/buffering.	Resource availability and opportunity.	Variable.
Greenways	Effectively tie park system components together to form a continuous park environment.	Resource availability and opportunity.	Variable.
Sports Complex	Consolidates heavily programmed athletic fields and associated facilities to larger and fewer sites strategically located throughout the community.	Strategically located community- wide facilities.	Determined by projected demand. Usually a minimum of 25 acres, with 40 to 80 acres being optimal.
Special Use	Covers a broad range of parks and recreation facilities oriented toward single-purpose use.	Variable – dependent on specific use.	Variable.
Private Park/ Recreation Facility	Parks and recreation facilities that are privately owned yet contribute to the public park and recreation system.	Variable – dependent on specific use.	Variable.

Source: Parks, Recreation, Open Space and Greenway Guidelines. A Project of the National Recreation and Park Association and the American Academy for Park and Recreation Administration. A Publication of the National Recreation and Park Association. James D. Mertes, Ph.D., CLP and James R. Hall, CLP

Table: 38: Parks and Recreation Facility Classifications

Comprehensive Plan - Lexington, Nebraska

ACHIEVE

ACHIEVE

"The Lex-Plan 2013"

EXISTING PARKS AND RECREATION



Comprehensive Plan - Lexington, Nebraska

"The Lex-Plan 2013"

MINI PARKS

CENTENNIAL PARK

Washington Street and Hwy. 30 1.5 acres



Park System Analysis and Service Area

Park Component		Condition Poor/Fair/Good			apaci	Notes		
Vegetation (Trees, shrubs, turf)			x		х	Turf dry, trees planted throughout park		
Play Areas			Х		Х	Large open green space		
Sports Fields						None at this location		
Sports Courts						None at this location		
Walks/Trails			Х		Х	Path through park		
Play Equipment						None at this location		
Structures						None at this location		
Picnic Facilities						No picnic table at this location		
Drinking Water						None at this location		
Restrooms						None at this location		
Parking						On street parking only		
Lighting			Х		Х	Lights along walkway		
Benches			Х		Х	Benches along trail		
Signage			Х		Х	Has a sign located toward east end.		
Miscellaneous			X		Х	Memorial		

Source: JEO Consulting Group, Inc., 2013

Table: 39: Centennial Park, Lexington

ACHIEVE

[PARKS AND RECREATION] Comprehensive Plan - Lexington, Nebraska

Centennial Park



lexington

MINI PARKS

Park System Analysis and Service Area

WATER TOWER PARK

Madison Street and Hwy. 30

0.25 acre

	Park Component	Condition Poor/Fair/Good		Capacity Under/At/Over			Notes	
	Vegetation (Trees, shrubs, turf)			х		х		Turf dry (non-irrigated); Medium trees; well maintained; trees identified
	Play Areas		Х				Х	Small green space for simple games
	Sports Fields							None at location
Partington	Sports Courts							None at location
A BUILDING CONTRACTOR	Walks/Trails							None at location
	Play Equipment							None at location
	Structures			Х		Х		Picnic shelter
	Picnic Facilities		Х			Х		Picnic tables at park, does have trash cans
	Drinking Water							None at location
	Restrooms							None at location
	Parking							On Street parking in commercial district, specific facilities are not needed
	Lighting							No lights other than street lights
	Benches			Х		Х		Bench in the park
	Signage							No park sign but does have City welcome sign
Source: JEO Consulting Group, Inc., 2013								

Source: JEO Consulting Group, Inc., 2013

Table: 40: Water Tower Park, Lexington

ACHIEVE

Water Tower Park

Google earth meters	200 70
LEGEND	
① Picnic Shelter	Figure 37: Water Tower Park, Lexington

[PARK AND RECREATION] Comprehensive Plan - Lexington, Nebraska

MINI PARKS

"The Lex-Plan 2013" NEIGHBORHOOD PARKS

Park System Analysis and Service Area

ARBOR PARK Maple Street and Washington Street 4.0 acres

Park Component		C onditic			Capacity Under/At/Over		Notes
Vegetation (Trees, shrubs, turf)		Х			Х		Turf dry, lots of large old growth trees
Play Areas			Х		Х		Open green space
Sports Fields							None at this location
Sports Courts			Х		Х		Basketball Court and skate park
Walks/Trails		Х		X			Sidewalk runs the perimeter
Play Equipment		Х			Х		1 Play structure, 2 swing sets, 2 climbing structures
Structures		Х			Х		1 Picnic shelter
Picnic Facilities		Х			Х		Numerous Picnic tables, grills and trash cans
Drinking Water	Х					X	Hydrant only
Restrooms		Х				Х	One portable toilet
Parking		Х				Х	Small off street parking in southeast corner of park
Lighting		X		X			Pole lights at skate park
Benches			Х		Х		At various locations around the park
Signage		Х			Х		Sign located in park

Source: JEO Consulting Group, Inc., 2013

Table: 41: Arbor Park, Lexington



Arbor Park



NEIGHBORHOOD PARKS

141

ACHIEVE

"The Lex-Plan 2013"

Park System Analysis and Service Area

OAK PARK Oak Street and Madison Street 3.2 acres



Park Component		onditi r/Fair/C		Capacity Under/At/Over		Notes
Vegetation (Trees, shrubs, turf)			X	X		Turf dry, mature trees planted near play structure and picnic areas
Play Areas			X	х		Large open greenspace
Sports Fields		х		х		1 softball/baseball field (unlighted and no dugouts), 2 portable soccer goals
Sports Courts		X		Х		2 basketball courts
Walks/Trails		Х		Х		Sidewalk around park
Play Equipment			Х	х		Large play structure, 2 swing sets, merry-go- around and jungle gym
Structures		Х			X	1 picnic shelter
Picnic Facilities		Х		Х		picnic tables, 1 grill and trash cans
Drinking Water	Х				Х	Hydrant only
Restrooms	Х			Х		1 permanent restroom and 1 portable toilet
Parking		X		Х		On-street parking only, does have bike rack
Lighting						None at location
Benches		X		Х		Benches near play structure
Signage			Х	X		Park sign on north side

Source: JEO Consulting Group, Inc., 2013

Table: 42: Oak Park, Lexington

Oak Park



NEIGHBORHOOD PARK

Park System Analysis and Service Area

PIONEER PARK 15th Street and Lincoln Street

exington

Park Component		o nditi or/Fair/C		Capacity Under/At/Over		Notes
Vegetation (Trees, shrubs, turf)			X	X		Turf dry, mature trees throughout park
Play Areas			Х	X		Large open green space
Sports Fields					П	None at location
Sports Courts		Х		X		1 basketball court
Walks/Trails						Perimeter sidewalk
Play Equipment		Х		X		Large play structure, 2 swing sets
Structures		Х		X		1 picnic shelter
Picnic Facilities		Х		Х		Picnic tables, 2 grills, trash cans
Drinking Water	Х				X	Hydrant only
Restrooms	Х			X		1 permanent restroom and 1 portable toilet
Parking						On-street parking
Lighting						None at location
Benches			X	Х		Benches at edge of the play structure
Signage			X	Х		Located in southeast corner
Miscellaneous			Х	X		Memorial

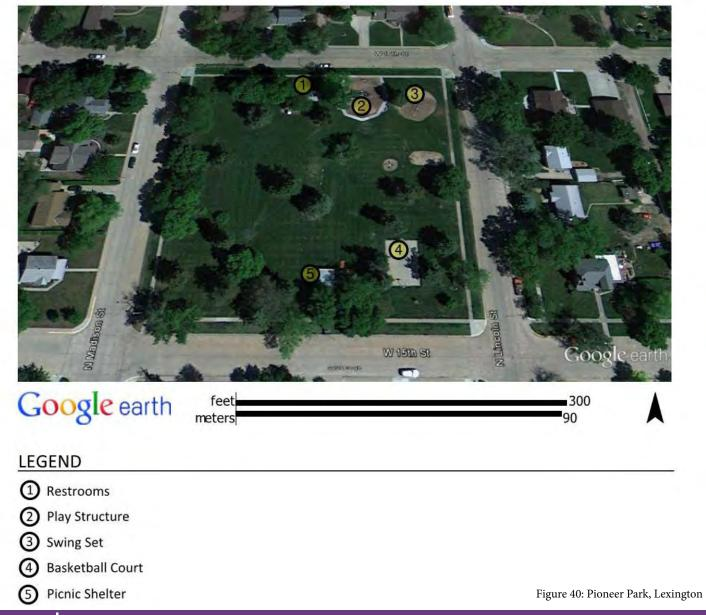
Source: JEO Consulting Group, Inc., 2013

Table: 43: Pioneer Park

ACHIEVE

[PARKS AND RECREATION] Comprehensive Plan - Lexington, Nebraska

Pioneer Park





ACHIEVE

Park System Analysis and Service Area



Kirkpatrick Memorial Park

r ark Component		or/Fair/G			nder/At/Ov		indies
Vegetation (Trees, shrubs, turf)		Х			Х		Turf dry, lots of large old trees, some new trees
Play Areas		Х			Х		Several areas of open green space
Sports Fields	Х				Х		1 lighted softball/baseball field without dugouts
Sports Courts		Х			Х		6 lighted tennis courts (3 lighted), 1 sand volleyball in Aquatic Center compound
Walks/Trails	Х			X			Gravel roadway, concrete walkways, perimeter sidewalks
Play Equipment		Х			Х		1 play structure, 1 swing set
Structures			x		X		Maintenance building, picnic shelter with restrooms, concession stand with restrooms (Tennis Assoc. building), 1 smaller picnic shelter, 1 gazebo
Picnic Facilities			Х		Х		Picnic tables, trash cans, and 1 barbeque grill
Drinking Water	Х					Х	Hydrants only
Restrooms		Х			Х		2 permanent restrooms, 3 portable toilets
Parking			Х			Х	1 large off-street parking lot
Lighting		Х			Х		Lighted parking lot, the courts and the field
Benches			Х		Х		Throughout park
Signage		Х			Х		Sign in park on east side by driveway
Miscellaneous			x		Х		Family Aquatic Center is located in the park, County museum and lake are adjacent to park

Source: JEO Consulting Group, Inc., 2013

Table: 44: Kirkpatrick Memorial Park, Lexington

exington

KIRKPATRICK MEMORIAL PARK


11th Street and Taft Street

29.1 acres

COMMUNITY PARK

Park System Analysis and Service Area

Plum Creek Park



Park Component		onditi or/Fair/G			Capacity Under/At/Over		Notes				
Vegetation (Trees, shrubs, turf)		x			х		Turf dry, lots of large old trees, some new trees				
Play Areas		Х			X		Several areas of open green space				
Sports Fields	Х				Х		1 lighted softball/baseball field without dugouts				
Sports Courts		х			X		6 lighted tennis courts (3 lighted), 1 sand volleyball in Aquatic Center compound				
Walks/Trails	х			x			Gravel roadway, concrete walkways, perimeter sidewalks				
Play Equipment		Х			X		1 play structure, 1 swing set				
Structures			x		x		Maintenance building, picnic shelter with restrooms, concession stand with restrooms (Tennis Assoc. building), 1 smaller picnic shelter, 1 gazebo				
Picnic Facilities			Х		Х		Picnic tables, trash cans, and 1 barbeque grill				
Drinking Water	х					Х	Hydrants only				
Restrooms		Х			X		2 permanent restrooms, 3 portable toilets				
Parking			Х			Х	1 large off-street parking lot				
Lighting		Х			X		Lighted parking lot, the courts and the field				
Benches			Х		Х		Throughout park				
Signage		Х			Х		Sign in park on east side by driveway				
Miscellaneous			X		х		Family Aquatic Center is located in the park, County museum and lake are adjacent to park				



Source: JEO Consulting Group, Inc., 2013

Table: 45: Plum Creek Park, Lexington

"The Lex-Plan 2013"

PLUM CREEK PARK 13th Street and Adams Street 23 acres

COMMUNITY PARK

ACHIEVE

"The Lex-Plan 2013"

SCHOOL FACILITIES PARKS AND RECREATION

Comprehensive Plan - Lexington, Nebraska

SCHOOL FACILITIES

ACHIEVE

Park System Analysis and Service Area

Elementary schools are considered neighborhood parks. The middle school and high school do not have playground equipment like the elementary schools but could be considered mini parks or sports complexes. For purposes of this plan the middle and high school will be given a condition and capacity report, however only the middle school park will be considered an existing mini-park.



Park Component	C Po	apaci der/At/C		Notes		
Vegetation (Trees, shrubs, turf)		Х		X		Turf dry
Play Areas	Х			х		Going through remodel
Sports Fields						None at this location
Sports Courts						No outdoor court
Walks/Trails						None at this location
Play Equipment			Х	х		1 large play structure
Structures						None at this location
Picnic Facilities						None at this location
Drinking Water						None at this location
Restrooms						None at this location
Parking			Х	X		Paved parking lot
Lighting						None at this location
Benches						None at this location
Signage		Х		Х		School sign

Source: JEO Consulting Group, Inc., 2013

Table: 46: Bryan Elementary School Park, Lexington

Bryan Elementary 11th Street and Harrison Street

Park System Analysis and Service Area

PERSHING ELEMENTARY 1104 North Tyler Street

Park Component	C onditic oor/Fair/Go			Capacit	Notes
Vegetation (Trees, shrubs, turf)	X			X	Turf dry
Play Areas	х			Х	Large open green space
Sports Fields	Х			Х	1 goal post, 1 backstop, shot put & discus pads
Sports Courts	X		Х		Hard surface play court
Walks/Trails					None at this location
Play Equipment		Х		Х	2 play structures
Structures					None at this location
Picnic Facilities					None at this location
Drinking Water					None at this location
Restrooms					None at this location
Parking		Х		Х	Paved parking lot
Lighting					None at this location
Benches		Х		х	Located near play structures
Signage	X			Х	School sign

Source: JEO Consulting Group, Inc., 2013

Table: 47: Pershing Elementary Park, Lexington

"" The Lex-Plan 2013" SCHOOL FACILITES

lexington

SCHOOL FACILITIES

Park System Analysis and Service Area

Morton Elementary 506 Morton Street

Park Component	C		С	apaci	ty	Notes		
	Poor/Fair/Good				Unc	ler/At/C	Over	
Vegetation (Trees, shrubs, turf)		Х				Х		Turf dry
Play Areas	х					Х		Going through remodel
Sports Fields								None at this location
Sports Courts								No outdoor court
Walks/Trails								None at this location
Play Equipment			Х			Х		1 large play structure
Structures								None at this location
Picnic Facilities								None at this location
Drinking Water								None at this location
Restrooms								None at this location
Parking			Х			Х		Paved parking lot
Lighting								None at this location
Benches								None at this location
Signage		Х				Х		School sign

Source: JEO Consulting Group, Inc., 2013

Table: 48: Morton Elementary Park, Lexington

Sandoz Elementary 1711 Erie Street

Park Component		onditi or/Fair/G		' apaci der/At/O		Notes
Vegetation (Trees, shrubs, turf)		Х		Х		Turf dry
Play Areas		Х		Х		Large open green space
Sports Fields	Х			Х		1 soccer field, 1 backstop in poor condition
Sports Courts		Х		Х		2 basketball courts
Walks/Trails	Х			Х		Dirt track
Play Equipment			Х	Х		2 play structures, tires and other playground equipment
Structures						None at this location
Picnic Facilities						None at this location
Drinking Water						None at this location
Restrooms						None at this location
Parking		Х			Х	Paved parking lot out front
Lighting						None at this location
Benches						None at this location
Signage		X		Х		School sign

Source: JEO Consulting Group, Inc., 2013

Table: 49: Sandoz Elementary Park, Lexington

"The Lex-Plan 2013"

Comprehensive Plan - Lexington, Nebraska

lexington

SCHOOL FACILITIES

LEXINGTON MIDDLE SCHOOL

1100 North Washington Street

Park Component	Condition Poor/Fair/Good			apaci der/At/O	Ť.	Notes
Vegetation (Trees, shrubs, turf)		х		х		Turf dry, irrigated sports fields
Play Areas		х			х	None other than sports fields
Sports Fields			х	Х		Track, 1 football field (lighted)
Sports Courts			X	Х		4 outside basketball courts
Walks/Trails						None at this location
Play Equipment						None at this location
Structures						None at this location
Picnic Facilities						None at this location
Drinking Water						None at this location
Restrooms						None at this location
Parking			х	Х		Paved parking lot
Lighting			Х	X		Field lighting and street lighting
Benches						None at this location
Signage			X	Х		School sign

Source: JEO Consulting Group, Inc., 2013

Table: 50: Lexington Middle School Facilities

Park System Analysis and Service Area

Lexington Senior High School 13th Street and Adams Street

Park Component	0	Conditio	n		Capacity		Notes
	Po	oor/Fair/Go	od	U	Under/At/Over		
Vegetation (Trees, shrubs, turf)			X		Х		Turf dry, irrigated sports fields
Play Areas			Х		Х		Green space/Practice fields
Sports Fields			Х		Х		Track/football stadium, track, practice fields
Sports Courts							None at this location
Walks/Trails							None at this location
Play Equipment							None at this location
Structures							None at this location
Picnic Facilities							None at this location
Drinking Water							None at this location
Restrooms							In stadium
Parking			Х		Х		Paved parking lot
Lighting			х		x		Stadium lighting and street lighting
Benches							None at this location
Signage			Х		Х		School Sign

Source: JEO Consulting Group, Inc., 2013

Table: 51: Lexington Senior High School Facilities

¹⁵⁴ "*The Lex-Plan 2013*" SCHOOL FACILITES

lexington

SPECIAL USE FACILITIES

Park System Analysis and Service Area

Park Component	onditi or/Fair/G		apaci der/At/O	Ť.	Notes
Vegetation (Trees, shrubs, turf)	Х		Х		Turf dry
Play Areas		х	Х		Open green space located in Kirkpatrick Memorial Park
Sports Fields					None at this location
Sports Courts		Х	Х		Sand volleyball court
Walks/Trails					None at this location
Play Equipment		Х	Х		Large sand box within fence
Structures		X	Х		Bath house, Concession stand
Picnic Facilities		X	Х		3 shelters with picnic tables
Drinking Water		X	X		Drinking fountain
Restrooms		X	Х		Permanent restrooms
Parking		X	Х		Paved parking lot
Lighting		X	Х		Pool area is lit
Benches		x	Х		Lounge chairs surrounding the pool
Signage	х		Х		Sign located in northwest corner

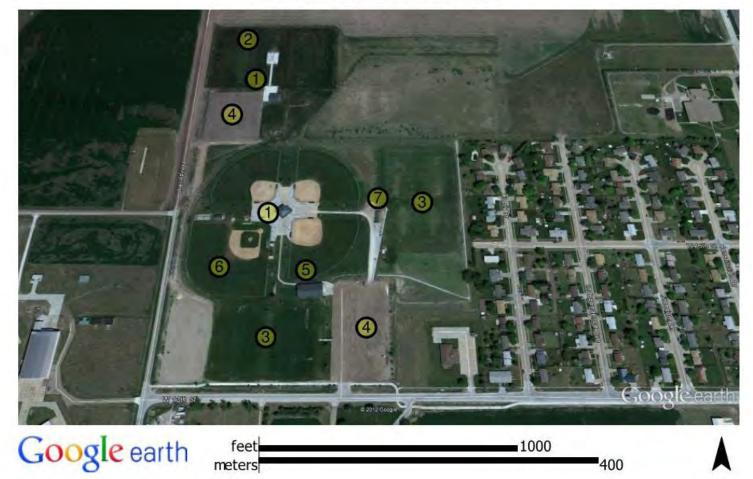
Source: JEO Consulting Group, Inc., 2013

Table: 52: Aquatic Center, Lexington

Aquatic Center 10th Street and Monroe Street

Park System Analysis and Service Area

Optimist Rec Complex



LEGEND



⑦ Maintenance Building

Figure 43: Optimist Recreational Complex, Lexington



Park Component	Condition Poor/Fair/Good		Capacity Under/At/Over			Notes			
Vegetation (Trees, shrubs, turf)	1	POOL/Pail	X	X		er	Irrigated fields		
vegetation (Trees, shrubs, turi)			Л		Λ				
Play Areas			Х	Х			Open green space		
Sports Fields			х	x			2 regulation soccer fields, 5 soccer fields of various sizes, 1 lighted baseball field, 3 lighted softball fields		
Sports Courts			Х		X		Indoor hitting facility		
Walks/Trails			Х	Х			Running through the complex		
Play Equipment		х			Х		1 structure inside ball field complex		
Structures			Х		X		Concession stands, outside batting cages, maintenance building		
Picnic Facilities							None at this location		
Drinking Water			Х		Х		Drinking fountains near restrooms		
Restrooms			х		x		3 Permanent restrooms, including one in hitting facility. Portable toilets available during play season.		
Parking		Х			Х		2 gravel parking lots		
Benches			Х		Х		Bleachers along fields		
Signage			Х		Х		Monument sign		

Optimist Recreation Complex 13th Street and Airport Road 35.9 acres

Source: JEO Consulting Group, Inc., 2013

Table: 53: Optimist Recreation Complex, Lexington

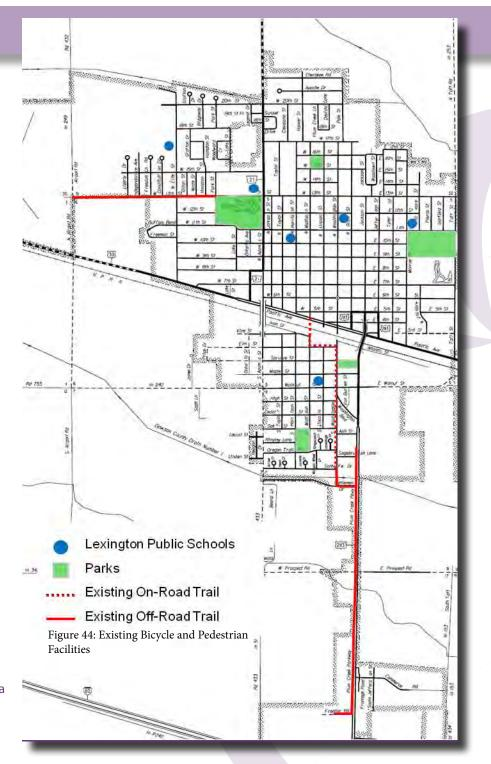


SPORTS COMPLEX

ACHIEVE

Existing Trails

There are a number of bicycle and pedestrian trails in and around the City of Lexington including sidewalks, on-road bicycle facilities and off-road paths. Existing on-street bicycle lanes connect to the northsouth, off-road bicycle and pedestrian path just south of U.S. 30 and continue over the highway by means of a grade-separated pedestrian and bicycle path. Figure 44 shows existing on-road and off-road bicycle and pedestrian facilities in the City of Lexington. Additional information on trails in Lexington is found in the Transportation Plan.



Parks and Recreation Recommendations

Recommendation for Lexington's park and recreation system are based upon a number of factors, including:

National standards

Recreational opportunities and plans

Identified needs and desires of the City of Lexington

Community input has shown that Lexington residents who attended the focus group workshops and town hall meetings are somewhat satisfied with the amount and quality of the existing facilities, programs, and activities available, but there is room for improvement and expansion. Recommendations are provided for existing and proposed parks, and additional recreation opportunities such as improvements to the lakes, expanded trails, and adding an indoor recreational facility.

These recommendations may change over time, but will provide a basis for developing individual park master plans/layouts and developing the City's Parks Action Plan. Implementing such recommendations will improve and expand park and recreation facilities and activities for all residents of the City of Lexington and the surrounding area.

The Park Service Area Map, Figure 45, shows existing and proposed parks, along with the service areas for mini-parks, neighborhood parks, community parks, and urban/regional parks. Park locations are centralized inside the service areas. Locations of the proposed parks as shown on the maps are approximate. Parks are shown in the general area where the facilities may be located. These proposed locations may shift or be altered when the planning and development of subdivisions or roadways becomes more detailed. Likewise, the type of a park may change based upon changing situations.

"The Lex-Plan 2013" ACHIEVE

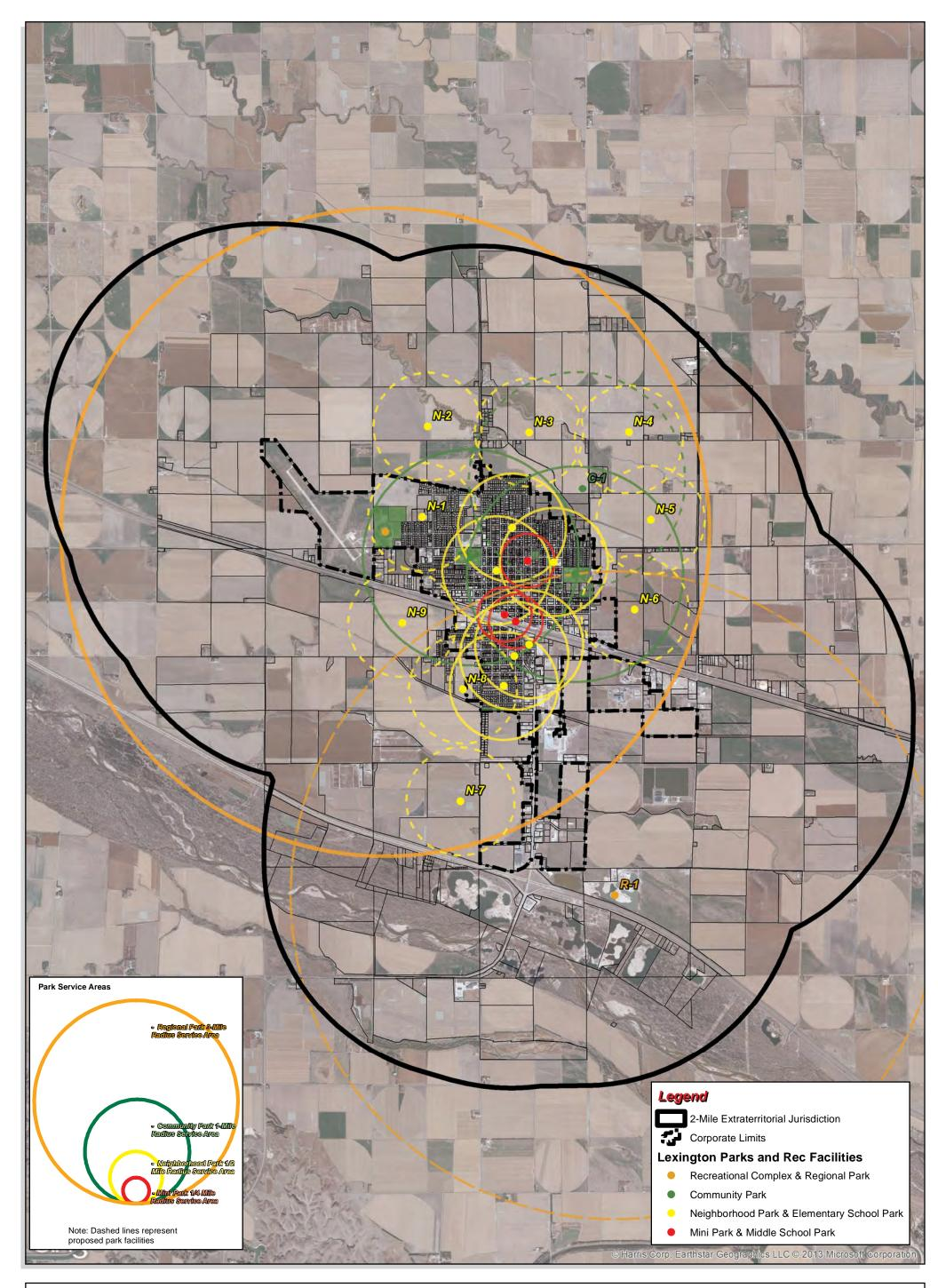



Figure 45: Park Service Area Map, Lexington

City of Lexington Dawson County, Nebraska Park Service Area Map



Created By: SMS Date: April 2013 Software: ArcGIS 10 File: 100999



This map was prepared using information from record drawings supplied by JEO and/or other applicable city, county, federal, or public or private entities. JEO does not guarantee the accuracy of this map or the information used to prepare this map. This is not a scaled plat.

ACHIEVE

"The Lex-Plan 2013"







Required and Optional Facilities, Amenities, and Services

When new development occurs and there is to be a park incorporated within the new development, this table will serve as a guide for the City as to what should be put in the park based on the type of park that is being built. These required and optional choices are displayed in the following table and are divided into three categories, including:

Park and Recreation Facilities, such as play structures and basketball courts Park and Recreation Amentities, such as security lighting and drinking fountains Park and Recreation Services, such as reservation requirements and maintence

Required and optional facilities, amenities, and services are to serve as a guide for the City of Lexington. It is the responsibility of the City to determine which facilities, amenities, and services are or are not feasible in existing and proposed parks. The required facilities are recommended for existing parks, but due to physical limitations and space constraints they may not be added. In proposed parks, future demand for certain facilities, amenities, and services and the recreational preferences of users may change over time. Therefore, these guidelines may change or be revised to respond to the future demand of Lexington residents. Each park will be looked at individually to determine the physical capacity of providing basic requirements and to determine needs and wants of residents served by that park. Each park is different and these differences will be considered when determining which facilities will be included in each park. The City shall strive to provide the basic requirements in all of its parks and careful consideration shall be given to each proposed park and trail through the City's approval of such facility.

Even though the list of facilities, amenities, and services is extensive, it is likely other items not listed will be requested to be included in the park and recreation system. Each new facility and service requested shall be analyzed according to public demand, site/location criteria, operating implications, and other relevant criteria.

Possible Facilities	Mini-Park	Neighborhood Park	Community Park	Large Urban/ Regional Park	School-Park	Special Use Facility	Sports Complex	Trail / Greenway
Park and Recreation Facilities								
Play Equipment/Structures	0	R	R	0	R	0	0	0
Open Play Area	R	R	R	R	R	0	0	0
Soccer Fields	-	0	0	0	0	0	0	-
Softball Fields	-	0	0	0	0	0	0	-
Baseball Fields	-	0	0	0	0	0	0	-
Paved Multi-use Areas	0	R	R	0	R	0	0	-
Tennis Courts	0	0	0	0	0	0	0	-
Basketball Courts	0	0	0	0	0	0	0	-
Volleyball Courts	0	0	0	0	0	0	0	-
Multi-Purpose Trails	0	R	R	R	R	0	0	0
Picnic Facilities (shelters)	R	R	R	R	0	0	0	0
Special/Unique Features	0	R	R	R	0	0	0	0
Natural Areas	0	0	0	R	0	0	0	0
Trees/Shaded Areas	R	R	R	R	R	0	R	R
Special Use Facilities	-	0	0	0	0	R	0	0
Swimming Pool		0	0	0	0	0	0	-
Aquatic Center	-	-	0	0	0	0	0	-
Wading Pool	0	0	0	0	0	0	-	-
Ice Skating Park	_	0	0	0	0	0	-	-
Amphitheater/Outdoor Gathering Area	-	0	0	0	0	0	-	0
Arboretum/Botanical Gardens	-	0	0	0	-	0	0	0
Fine Arts Facility/Public Art Displays	-	-	0	0	-	0	-	0
Community Centeror Indoor Rec.	-	0	0	0	0	0	0	-
Camping Facilities (RV facilities)	-	-	-	0	-	0	-	-
Dog Park	-	_	0	0	-	0	-	0
Horseshoes	0	0	0	0	0	0	0	-
Disc/Frisbee Golf	-	0	0	0	0	0	0	0
Roller Hockey	0	0	0	0	0	0	0	-
Football/Rugby Field	-	-	0	0	0	0	0	-
Outdoor or Exercise Circuit	-	0	0	0	0	0	0	0
Skating Facility (indoor/skateboard)	-	0	0	0	-	0	0	0
High-Risk Area	-	-	0	0	-	0	0	-
Golf Course	-	-	0	0	-	0	0	0
Youth Sports Complex	-	0	0	0	-	0	0	-
Competitive Sports Facility	-	-	0	0	-	0	0	-
Park and Recreation Amentities				U				
Security Lighting	R	R	R	R	R	R	R	O/R*
Activity Lighting	0	0	R	0	0	0	R	-
Public Telephone	0	0	R	R	R	R	R	0
Off Street Parking	0	R	R	R	R	R	R	0/R*
Bike Racks	R	R	R	R	R	R	R	O/R*
Restrooms	0	R	R	R	R	0	R	0/R*
Drinking Fountains	R	R	R	R	R	R	R	0/R*
Benches	R	R	R	R	R	R	R	R
Picnic Tables	0	R	R	R	0	0	R	0
Signage	R	R	R	R	R	R	R	R
Information Kiosks	-	-	0	0		0	0	0
ADA Accessibility	R	R	R	R	R	R	R	R
Park and Recreation Services	<u> </u>							
Security**	R	R	R	R	R	R	R	R
Emergency Telephone Service	<u>к</u> О	0	0	O R	0	O N	0	0
	0			0		0		
Reservations for Facility Use (shelters, group picnics, sportsleauges, for-profit use)	R	R	R	R	R	R	R	-
Activities/Facilities for Groups,								
Companies, Teams	-	0	R	R	0	0	R	0
Special Events (programs, concerts, fairs)		0	0	0	0	0	0	0
Facilities and Grounds Maintenance	R	R	R	R	R	R	R	R

R : Required Facility/Service

O : Optional Facility/Service

(Dashes): Not Appropriate

* : Optional for Greenway, Required for Trail

** : May include, but not listed to, police patrols, private security, neighborhood watches, park design, to eliminate hidden places, structure design and lighting, and /or location markers on trail.

Note: This does not preclude the addition of the other unlisted facilities and services as optional.

Table: 54: Required and Optional Facilities and Services.

ACHIEVE

Park and Trail Recommendations

Mini Parks

It is the goal of Lexington to provide the required facilities and services where possible in existing and proposed parks. There are two small parks within Lexington's jurisdiction and the Lexington Middle School that are classified as mini-parks. Additional mini-parks are not recommended because many new single-family homes end up offering their own play equipment and facilities that act in a similar manner as mini-parks. The following recommendations pertain to the existing mini-park.

As general guidelines, mini-parks should strive to include the following:

a site between 2,500 square feet to one acre

a service area of a maximum 1/4 mile radius

a site with a less than 4% slope

a site that takes advantage of vegetation and other natural resources of the area

a site that is located in residential areas



ACHIEVE

"The Lex-Plan 2013"

Existing Mini Parks

Centennial Park

Maintain agreement with Railroad to allow park on right-of-way.

Develop park master plan/layout through public input.

Provide additional aesthetic and identification amenities where feasible.

Provide ADA accessibility and ADA facilities where feasible.

Connect park to adjacent commercial businesses and downtown with trails.

Provide basic requirements that are feasible and optional additions that are desired (*See Table 54 on page 162*).

Water Tower Park

Develop park master plan/layout and/or planting plan through public input.

Provide additional aesthetic and identification amenities where feasible.

Provide ADA accessibility and ADA facilities where feasible.

Continue to provide basic requirements that are feasible and optional additions that are desired (*See Table 54*).

Lexington Middle School Park (See also School Parks)

Develop joint use agreements between the school district and City that would establish rules and criteria.

Work with the school district to develop park master plan/layout with public input.

Provide aesthetic and identification amenities and rules of play.

Provide ADA accessibility and ADA facilities where feasible.

Provide basic requirements that are feasible and optional additions that are desired (*See Table 54*).

Mini Parks

Park and Trail Recommendations

Neighborhood Parks

It is the goal of the City of Lexington to provide the required facilities and services where possible in existing and proposed neighborhood parks. There are nine proposed neighborhood parks and these are to be built as they are needed due to the expansion of the City. Neighborhood parks should be the backbone for the City's park and recreation system comprising the vast majority of park space within the City.

As general guidelines, neighborhood parks should strive to have the following:

a site of approximately five to ten acres

a service area with a maximum $\frac{1}{2}$ mile radius

not more than 50% of the site should have a slope greater than 4%

a site that takes advantage of vegetation and other natural resources of the area

a site located in primarily residential areas

Arbor Park

Develop park master plan/layout through public input.

Provide aesthetic and identification amenities.

Provide ADA accessibility and ADA facilities where feasible.

Connect park to adjacent commercial businesses and residential neighborhoods with trails.

Provide basic feasible requirements and desired optional additions (*See Table 54 on page 162*).

Pioneer Park

Develop park master plan/layout through public input.

Replace or make improvements to existing restrooms.

Provide aesthetic and identification amenities.

Provide ADA accessibility and ADA facilities where feasible.

Connect park to adjacent residential neighborhoods with trails.

Provide basic feasible requirements and desired optional additions (*See Table 54*).

Existing Neighborhood Parks

Oak Park

Develop park master plan/layout through public input.

Replace or make improvements to existing restrooms.

Provide aesthetic and identification amenities.

Provide ADA accessibility and ADA facilities where feasible.

Connect park to adjacent residential neighborhoods with trails.

Provide basic feasible requirements and desired optional additions (*See Table 54*).

Neighborhood

Park and Trail Recommendations

Existing Neighborhood Parks

Bryan Elementary School Park (See also School Parks)

Develop joint use agreements between the school district and City that would establish rules and criteria.

Work with the school district to develop park master plan/layout with public input.

Provide aesthetic and identification amenities and rules of play.

Provide ADA accessibility and ADA facilities where feasible.

Provide basic requirements that are feasible and optional additions that are desired (*See Table 54 on page 162*).

Morton Elementary School Park (See also School Parks)

Develop joint use agreements between the school district and City that would establish rules and criteria.

Work with the school district to develop park master plan/layout with public input.

Provide aesthetic and identification amenities and rules of play.

Provide ADA accessibility and ADA facilities where feasible.

Provide basic requirements that are feasible and optional additions that are desired (*See Table 54*).

Pershing Elementary School Park (See also School-Parks)

Develop joint use agreements between the school district and City that would establish rules and criteria.

Work with the school district to develop park master plan/layout with public input.

Provide aesthetic and identification amenities and rules of play.

Provide ADA accessibility and ADA facilities where feasible.

Provide basic requirements that are feasible and optional additions that are desired (*See Table 54*).

Sandoz Elementary School Park (See also School Parks)

Develop joint use agreements between the school district and City that would establish rules and criteria for equipment and facilities on school grounds.

Work with the school district to develop park master plan/layout with public input.

Provide aesthetic and identification amenities and rules of play.

Provide ADA accessibility and ADA facilities where feasible.

Provide basic requirements that are feasible and optional additions that are desired (*See Table 54*).

Proposed Neighborhood Parks

The following proposed Neighborhood Parks will be labeled starting with N.

The fitting name for the first Neighborhood Park is N-1.



N-1 (Sandoz Park)

Park to be located next to Sandoz Elementary School.

Approve proposed master plan shown in Figures 46 and 47 and includes the following amenities and changes:

Construct an outdoor classroom Incorporate trails throughout park Build a climbing hill Establish areas of native grasses and trees for education, screening and windbreak purposes. Construct a gazebo for shade and shelter and locate benches

Develop a planting/tree plan for the park.

Provide additional aesthetic and identification amenities.

Provide ADA accessibility and ADA facilities where feasible.

Connect park with adjacent residential development with trails.

Provide basic requirements that are feasible and optional additions that are desired (See Table 54 on page 162).



"The Lex-Plan 2013"

ACHIEVE



Figure 46: Sandoz Park Proposed Master Plan, Lexington



Figure 47: Sandoz Park Proposed Master Plan, Lexington



Proposed Neighborhood Parks

The following proposed neighborhood parks are labeled on the Park Service Area Map and have dashed yellow boundaries (*See Figure 45 on page 159*).

N-2; N-3; N-4; N-5; N-6; N-7; N-8; N-9

Develop park master plan/layout through public input.

Provide aesthetic and identification amenities.


Provide ADA accessibility and ADA facilities where feasible.

Connect park with adjacent residential development with trails.

Provide basic requirements that are feasible and optional additions that are desired (*See Table 54 on page 162*).



Community Parks





Community Parks

As previously stated it is the goal of the City of Lexington to provide the required facilities and services where possible in existing and proposed parks. Plum Creek Park and Kirkpatrick Memorial Park are the only existing community parks and there is only one additional park of this size recommended at this time.



ACHIEVE

Kirkpatrick Memorial Park

Approve proposed master plan shown in Figures 48 and 49 and includes the following amenities and changes:

Increase the size of the main parking lot, locate a second parking lot off of East 7th Street, and provide for on-street parking.

Change loop road to a wide trail for walking and function deliveries and eliminate vehicular access from street.

Eliminate east/west service road and access relocated maintenance facility through parking lot.

Locate large and small dog parks.

Provide access to the adjacent lake with pier and paddle boat dock amenities.

Locate a basketball court east of the large parking lot.

Remove the ball field.

Construct a climbing hill that will be large enough and accessible for a sledding hill.

Provide areas for native grass and plant interpretation or arboretum.

Provide area for a disc golf course (relocate from Plum Creek Park).

Construct trails throughout park to connect amenities.

Provide a play structure for children 2-5 years old and complement the existing play equipment and those found at the neighboring elementary school.

Locate additional picnic shelters and more shade trees throughout park.

Develop a planting/tree plan for the park.

Provide additional aesthetic and identification amenities where feasible.

Provide ADA accessibility and ADA facilities where feasible.

Connect park to adjacent residential neighborhoods with trails.

Make improvements to tennis courts as needed.

Consider utilizing water reuse from pool to irrigate park ground and supplement water to lake.

Develop joint use agreements between the County Historical Society and City that would establish rules and criteria for the use of the lake.

Provide basic requirements that are feasible and optional additions that are desired (*See Table 54 on page 162*).

ACHIEVE

"The Lex-Plan 2013"

Kirkpatrick Memorial Park



Figure 48: Kirkpatrick Memorial Park proposed Master Plan, Lexington



Kirkpatrick Memorial Park

 $\boldsymbol{\mathcal{C}}$



Figure 49: Kirkpatrick Memorial Park proposed Master Plan Lexington

Plum Creek Park

Approve proposed master plan shown in Figures 50 and 51 and includes the following amenities and changes:

Eliminate horseshoe pits and RV parking.

Increase size of main parking area.

Remove disc golf (relocated to Kirkpatrick Memorial Park).

Increase size of play structure and include a separate structure for children 2-5 years of age with poured rubber for surfacing.

Make improvements to the lake, including bank stabilization, angler access pads, opening two north areas up through use of a bridge or culvert, beach, and ADA access. Also look at small dock for paddle boat use.

Locate an outdoor classroom on the island to be utilized by the school district and residents.

Construct an interactive water feature in the park.

Remove the two ball fields and locate multi-play areas for baseball, softball, soccer, football, and other activities or functions.

Locate an indoor multi-use recreational structure for activities and events.

Provide 10-foot trails throughout park that are marked.

Utilize existing buildings in park for maintenance structures where possible.

Locate on-street parking along Park Street.

Locate additional picnic shelters and more shade trees throughout park.

Develop a planting/tree plan for the park.

Replace or make improvements to existing restrooms on west end of the park.

Provide additional aesthetic and identification amenities where feasible. Park identification signs should be located in the northeast and southwest corners of the park.

Provide ADA accessibility and ADA facilities where feasible.

Connect park to adjacent residential neighborhoods, commercial businesses and schools with trails.

Replace fencing on west tennis courts.

Make improvements to restrooms.

Provide basic requirements that are feasible and optional additions that are desired (*See Table 54 on page 162*).

ACHIEVE

[PARK SYSTEM ANALYSIS] Comprehensive Plan - Lexington, Nebraska

Plum Creek Park



[PARK SYSTEM ANALYSIS] Comprehensive Plan - Lexington, Nebraska

Plum Creek Park



178

ACHIEVE

Proposed Community Park

C-1

Develop park master plan/layout with public input and locate a community park northeast of Lexington in the floodplain area west to southwest of the Greenwood Cemetery to provide such park amenities to this area as it develops into singlefamily residential uses.

Work with the NRD to provide possible flood control in park.

Provide aesthetic and identification amenities.

Provide ADA accessibility and ADA facilities where feasible.

Connect park to adjacent developments with trails.

Provide basic requirements that are feasible and optional additions that are desired (*See Table 54 on page 162*).



The proposed community park is larger than proposed neighborhood parks and labeled on the Park Service Area Map with a dashed green boundary (*See Figure 45 on page 159*).

Proposed Community Park

[PARK SYSTEM ANALYSIS] Comprehensive Plan - Lexington, Nebraska

Special Use Facilities

It is the goal of the City of Lexington to provide the required facilities and services where possible in existing facilities. There is one proposed special use facility, an indoor recreation center. The facility is shown on Figure 45 in a specific location however could be placed anywhere the City deems to be feasible.

As general guidelines, special use facilities should strive to have the following:

size of the site is variable

a service area that is community-wide

surrounding land uses are variable

Indoor Multi-Purpose Facility

Proposed

Develop a plan/layout through public input for such facility.

Suggested amenities include athletic field with turf, walking track, fitness space and restrooms.

Provide aesthetic and identification amenities around the facility.

Provide ADA accessibility and ADA facilities where feasible.

Locate facility within Plum Creek Park to take advantage of infrastructure, central location, and relationship to high school.

Provide basic requirements that are feasible and optional additions that are desired (*See Table 54 on page 162*).

Family Aquatic Center

Existing

Provide aesthetic and identification amenities.

Remove drop slide from lap pool and replace with diving board.

Provide ADA accessibility and ADA facilities where feasible.

Connect with adjacent residential neighborhoods and park amenities with trails.

Provide basic requirements that are feasible and optional additions that are desired (*See Table 54 on page 162*).



Large Urban/Regional Parks

The existing Sports Complex serves the community as the only regional park (See existing Sports Complexes). In striving to provide recreational opportunities to Lexington's entire jurisdiction, the City has an opportunity to develop a regional park with the existing sand pit lake southeast of Lexington once the sand and gravel operation has ceased. This location is shown in Figure 45 on page 159.

As general guidelines, regional parks should strive to have the following:

a site of approximately 50 to 100+ acres

a service area of the entire community and surrounding rural areas

surrounding land uses are primarily agricultural/open space

located adjacent to arterial or collector street(s)

Proposed Large Urban/Regional Park

R-1

Proposed

Develop park master plan/layout with public input to transform the existing sand pit lake southeast of Lexington along the north side of Interstate 80 into a regional park.

Provide aesthetic and identification amenities.

Provide ADA accessibility and ADA facilities where feasible.

Connect park to adjacent developments with trails.

Provide basic requirements that are feasible and optional additions that are desired (*See Table 54 on 162*).



[PARK SYSTEM ANALYSIS] Comprehensive Plan - Lexington, Nebraska

ACHIEVE

Sports Complexes

The existing Sports Complex serves the community as the only regional park (See existing Sports Complexes). In striving to provide recreational opportunities to Lexington's entire jurisdiction, the City has an opportunity to develop a regional park with the existing sand pit lake southeast of Lexington once the sand and gravel operation has ceased. This location is shown in Figure 45.

As general guidelines, regional parks should strive to have the following:

a site of approximately 50 to 100+ acres

a service area of the entire community and surrounding rural areas

surrounding land uses are primarily agricultural/open space

located adjacent to arterial or collector street(s)

Optimist Recreation Complex



Review and alter existing park master plan/layout with public input, by expanding and making improvements.

Provide aesthetic and identification amenities.

Provide ADA accessibility and ADA facilities where feasible.

Connect park with adjacent residential development with trails.

Provide basic requirements that are feasible and optional additions that are desired (*See Table 54 on page 162*).



[PARK SYSTEM ANALYSIS] Comprehensive Plan - Lexington, Nebraska

School Parks

The guidelines for school-parks are listed in Table 54: Required and Optional Facilities and Services. For the proposed school-parks, it is the goal of the City to work with the school district to provide the required facilities and services where possible. Adjacent land to the proposed school sites may be required to supply required facilities and services to fulfill provisions of a neighborhood park without building an additional park. These needed provisions may include parking areas, play sets for toddlers, drinking fountains, and restrooms. The goal is not to duplicate facilities but make the recreational use of the land more efficient.

As general guidelines, school parks should be constructed as neighborhood parks or in conjunction with neighborhood parks and should strive to have the following:

size of the site is variable (typically around five acres)

service area is variable (typically ½ mile radius)

a site that takes advantage of the trees and other natural resources of the area

located primarily in residential zoned areas

Sites that include schools should be large enough to accommodate school needs and neighborhood park uses, where feasible. A committee of City personnel and representatives of the school district should be established to discuss joint use facilities, joint maintenance possibilities, and joint improvement possibilities to maximize community use of facilities. The committee should also establish a process whereby new schools that may fall under formal joint use agreements are planned and designed jointly by the school district and the City. Master plans for each school park should be developed through public input by such committee.

Existing School Parks can be found with Neighborhood Parks in Profile Section.

"The Lex-Plan 2013"

ACHIEVE

ACHIEVE

Trails

Lexington shall consider linking its existing park and recreation areas with linear trails. Such trails should also connect to public facilities and residential developments throughout the community and within the two-mile extraterritorial jurisdiction. Connections by trails will provide safe pedestrian routes to schools, parks, public facilities, and shopping areas. As Lexington grows and expands its corporate limits, drainage ways and streams are recommended to be developed as both common areas and multi-purpose recreational trails. In addition, the City of Lexington should look at connecting to a regional trail system and connect the City to other communities, residential developments, and recreational developments such as Johnson Lake. Figure 52 identifies the Trails Concept Map for the City of Lexington. This map or plan illustrates both the existing and proposed trails and the connections made to existing public facilities and a possible regional trail. Although the map identifies a number of proposed trails there may be additional ones desired and their exact locations may vary depending upon developments, drainage improvements, etc.

As sidewalks need repairs or as streets and highways are improved, consideration shall be made to incorporate and construct the trails system as proposed on Lexington's Trail Map. In addition, as the City grows and subdivisions are platted, such developments shall incorporate trails that will benefit their development and connect to other community facilities as identified in the Trails Map. These trails can be a combination of concrete, asphalt, or crushed limestone, but shall be all ADA accessible and constructed to standards that allow for safe pedestrian and bicycle use.

Additional recommendations regarding trails (on-road and off-road facilities), sidewalks, and pedestrian ways are provided in the Transportation Plan.

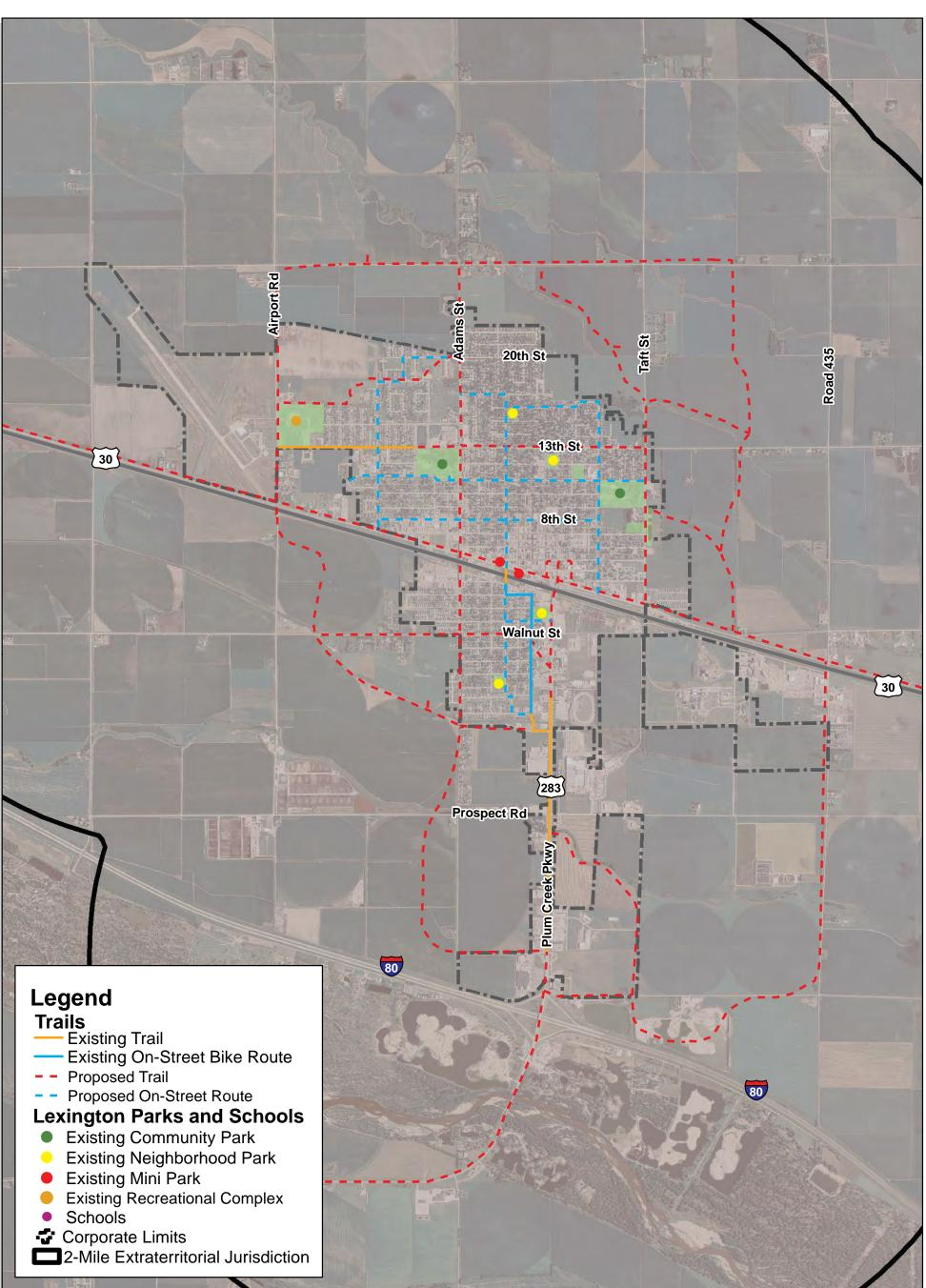


Figure 52: Trails Concept Map

City of Lexington Dawson County, Nebraska

Future Bicycle / Pedestrian System



Created By: JWC Date: June 2013 Software: ArcGIS 10 File: 100999





Green Streets

Green streets are streets designed to extend a park-like appearance through the community and serve to create an interconnected network of parks, recreation areas, schools, and other civic facilities. Green streets should be designed or redesigned when feasible to have one or more of the following elements:

One or more rows of trees along both sides of the roadway (along City right-of-way or on private property)

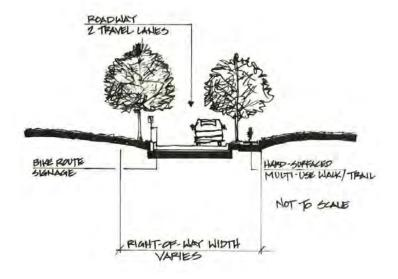
One or more rows of trees down the center of the street/roadway located within islands.

Space for wide sidewalks or off-street trails on one or both sides of the roadway

No overhead utility wires that interfere with the growth of overstory trees

Green streets may include signage, benches, nodes, and landscaping. Existing street right-of-way widths would dictate specific design on a street-by-street basis. Figures 53, 54, and 55 show typical cross-sections of the three types of green streets. The hierarchy of green streets is neighborhood, secondary, and primary green streets. Neighborhood green streets are through streets within a neighborhood, secondary green streets are traffic collector routes, and primary green streets are major traffic arteries. Figure 55 shows an alternative crosssection with plant material in the center of the street.

All proposed street trees should have approval by City staff on species type and location regarding all existing and proposed infrastructure. Tree height near power lines and root systems near sewer and water lines shall be considered. All proposed green streets should be planned/designed accordingly with all existing or proposed utilities. With typical green street sections, the existing walk on both sides of the street should be widened to eight feet, extending it toward the street. If there is less than two feet remaining between the widened walk and the curb, it is recommended this strip also be paved, since an area less than two feet wide could likely not be maintained efficiently and effectively in grass or any other plant material. An additional five-foot easement should be acquired from adjoining private property, if necessary, in which street trees should be planted. Trees should be located three feet from the edge of the walk, spaced at approximately forty-foot intervals. Allowances should be made for existing items in the R.O.W., such as driveways or fire hydrants. In summary, green streets that cannot follow the typical sections should include the following, starting from the street curb:





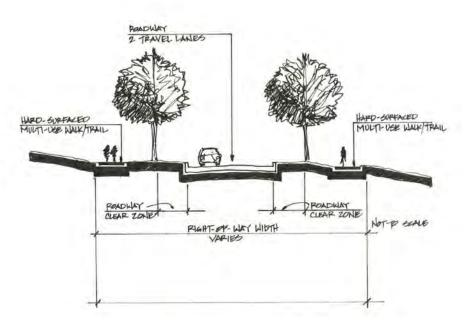
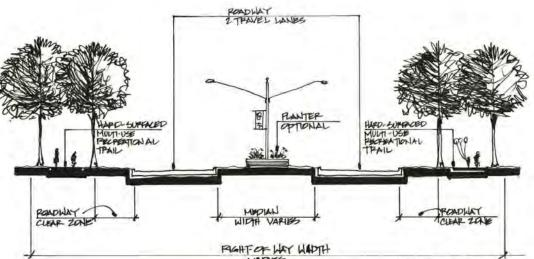


Figure 54: Secondary Green Street Section (Typical)



Grass strip, if more than two feet between curb and walk (if less than two feet from street to walk, strip should be paved)

Eight-foot wide walk

Five-foot easement, in which street trees are planted three feet from the walk

VARES

OT-P SCALE

Figure 55: Primary Green Street Section

Implementation of designated green streets in Lexington would ensure that the tree-lined streets become part of the landscape throughout the City. It would also help create a pedestrian and bicycle movement network through the City that would link parks and public recreational areas together as a continuous, interconnected system. The City should consider implementation of such green streets where feasible.





Park Land Dedication/Fee

New Development Dedication and/or Fee

As a way of assuring adequate land is available for new parks and facilities and that all existing and new recreational amenities are properly maintained, the City of Lexington should implement a policy for the dedication of land for such parks and facilities and a park fee in-lieu of such dedication.

ACHIEVE

When there is a new subdivision platted within Lexington's jurisdiction, the City may require either a dedication of parkland (for parks, trails, open space, or other recreational facilities) and/or a park dedication fee. Such dedication policy should also be made part of the Lexington Subdivision Regulations. Logistics of the recreational facility type and its exact location should be determined through the pre-application meetings of the platting process. The parcel of ground to be dedicated or the amount of fee to be paid will be negotiated and written into the subdivision agreement. Master plans for such parks and facilities should be laid out at time of preliminary plat and approved at time of final platting and prior to execution/filing of final plat. Any required park development fees should be submitted to the City at the time of final platting and placed into the City's established park fund. Such funds should be used for the acquisition of land, development, and maintenance of Lexington's park system.

When deciding whether or not the developer should dedicate land, pay the fee, or both, the City and developer shall consult the Park Service Area Map and the Trails Concept Map within this Plan. If there is a future park, trail, open space, or other recreational facility located in whole or in part of the new subdivision, the City may require that the subdivider dedicate land for such improvements. Development and maintenance of each park, trail, etc. shall be determined in the individual subdivision agreements. Any land that is dedicated should be buildable land (non-floodplain or non-floodway designated ground or areas of less than 15% slope) and be of sufficient size for the type of park or recreational facility designated in this plan.

[PARK LAND DEDICATION] Comprehensive Plan - Lexington, Nebraska

Dedication of such parkland and fees described above may be determined by the size and type of subdivision development. Land dedication in subdivision developments should be as follows:

Residential developments shall dedicate 10% of buildable land.

Commercial developments shall dedicate 10% of buildable land.

Industrial developments shall dedicate 10% of buildable land.

As a minimum, developers should dedicate the maximum required parkland area for the type of park and/or recreational facility identified, unless negotiated to a smaller amount with the City Council through the platting process and subdivision agreement approval. The remaining acres of un-dedicated land falling within the required percentages listed above should be evaluated with a per acre park development fee set forth by the City of Lexington.

If the Parks and Trails Plan does not identify a proposed park or facility in the platted area and the subdivider is directed to provide the City with fee payment in lieu of parkland dedication, then such subdivider should pay a park development fee based upon a set multiplier determined by the City. Such fee should be based on gross total acres of development at time of platting and shall be paid prior to execution of the final plat.

Subdivisions of mixed use developments or planned unit developments should dedicate parkland or pay a park development fee based upon the amount individually zoned land. If land in the subdivision is utilized by multiple uses (residential, commercial, industrial) without different zoning, then the higher amount of parkland dedication or park development fee should be required for entire subdivision.

[PARK LAND DEDICATION] Comprehensive Plan - Lexington, Nebraska



city of lexington | ACHIEVE

Park Maintenance

The City should adopt a maintenance policy for each level of park and facility. A maintenance standards schedule could be developed that places each park and recreational facility into one of three levels for maintenance. Level 1 would be the most intense level of care, with Level 3 being the most natural and least maintenance intense areas. For example, mini-parks should be maintained higher than some greenways. The park department may not only create levels within the system but also may create levels of care with individual parks. For example, the park entry and sports fields may be Level 1, the majority of the park may be Level 2, and the creek or wooded area may be Level 3. A maintenance policy and detailed scheduling may include the following areas **of** service within each park or recreational facility:

- Lawn care
- Sports turf care
- Litter control
- Lighting
- Hard/multi-purpose surfaces maintenance
- Graffiti control
- Repairs
- Inspections
- Tree and shrub care
- Native grass care and control
- Floral care (perennials and annuals)
- Restroom maintenance
- Ball field maintenance and preparation

- Fence and gate construction and repairs
- Playground maintenance
- Trails
- Waterway management
- Drainage structures
- Pedestrian bridges
- Retaining walls
- Site amenities (picnic tables, goals, etc.)
- Picnic shelters (including reservations)
- Signage
- Unique/Special Features (historical, natural, etc.)
- Concessions

Policies should also be adopted to address signage and color schemes for parks and recreational facilities located within Lexington's jurisdiction. Signs are recommended to be of the same style and color for all Lexington parks so that they represent one park system. Suggested colors for park shelter, playground structure, benches, etc. should include greens, tans, browns, and maroon colors. Such colors are less obtrusive to the park environment. All park plans with proposed subdivisions shall be submitted for approval, including all proposed structures, materials, and colors.

[NATURAL AND ENVIRONMENTAL] Comprehensive Plan - Lexington, Nebraska

Transportation System Plan

Existing Transportation Profile

Lexington's current transportation system allows for a variety of modes and vehicular types, including automobiles, bicycles, air service, railroad and public transit. The following section offers a more detailed description of Lexington's existing transportation system.

Primary Highways

There are currently four major highways in the study area. These four primary highways allow for higher traffic volumes and aim to increase mobility in and around the Lexington Area.

Interstate 80: I-80 is the only interstate highway in the study area. It runs east-west and abuts Lexington on its southern border. I-80 connects to the local roadway network via its intersection with north-south route U.S. 283.

U.S. 30: Locally known as Pacific Street, U.S. 30 runs east-west through Lexington bisecting the study area into two smaller regions, north and south. Union Pacific Railroad runs parallel to the highway and limits access from U.S. 30 to the southern part of Lexington, with the exception of two at-grade crossings bordering the east and west edges of the study area. However, U.S. 30 does serve as a primary route to the northern part of the Lexington Area.

U.S. 283: Locally known as Plum Creek Parkway, U.S. 283 is the principal route between the City of Lexington and I-80. In addition, it serves as one of two main access points connecting the north and south portions of the study area with an abovegrade crossing over U.S 30 and the Union Pacific Railroad.

ACHIEVE

NE-21: NE-21 allows highway access into the study area from the north and is discontinued once it intersects U.S. 30. The highway also serves as a main intercity route as it provides accessibility to local roads, notably the Adams Street viaduct, that serve both north and south regions of the surrounding Lexington Area.

Major Intercity Routes

There are several major routes that permit traffic flow throughout Lexington by distributing traffic to smaller roads while also connecting to the larger roadways mentioned above (e.g., I-80).

There are five north-south routes and three east-west routes in the Lexington Area that are considered major intercity routes:

North-South

Adams Street: Adams Street is one of two primary links connecting north and south Lexington. Adams Street turns into NE-21 north of U.S. 30 and serves as a major passageway in and out of Lexington.

Jackson Street: Jackson Street is the second link which connects the north and south regions of Lexington. U.S. 283 turns into Jackson Street just north of U.S 30 and is a major distributer of I-80 traffic into the City of Lexington.

Taft Street: Taft Street runs along the eastern edge of Lexington's city limit and collects inbound traffic from U.S. 30 and distributes such traffic to smaller, local roads.

Erie Street: Erie Street collects traffic from U.S. 30 and allows access to local streets as well as access to the major east-west route, 13th Street, to move traffic throughout Lexington.

Airport Road, like Erie Street, collects traffic from U.S. 30 and allows access to local streets. While currently on the edge of the city, Airport Road is gaining relevance as residential and recreation amenities are expanding in the northwest.

East-West

Prospect Road. Prospect Road sits approximately halfway between I-80 and U.S. 30. It serves Adams Street which allows access across U.S. 30 into the center of Lexington.

Cattlemens Drive. Cattlemens Drive collects traffic from U.S. 283 (and subsequently I-80), and primarily serves Adams Street which, as previously mentioned, allows access to local roads in the northern and southern areas of Lexington.

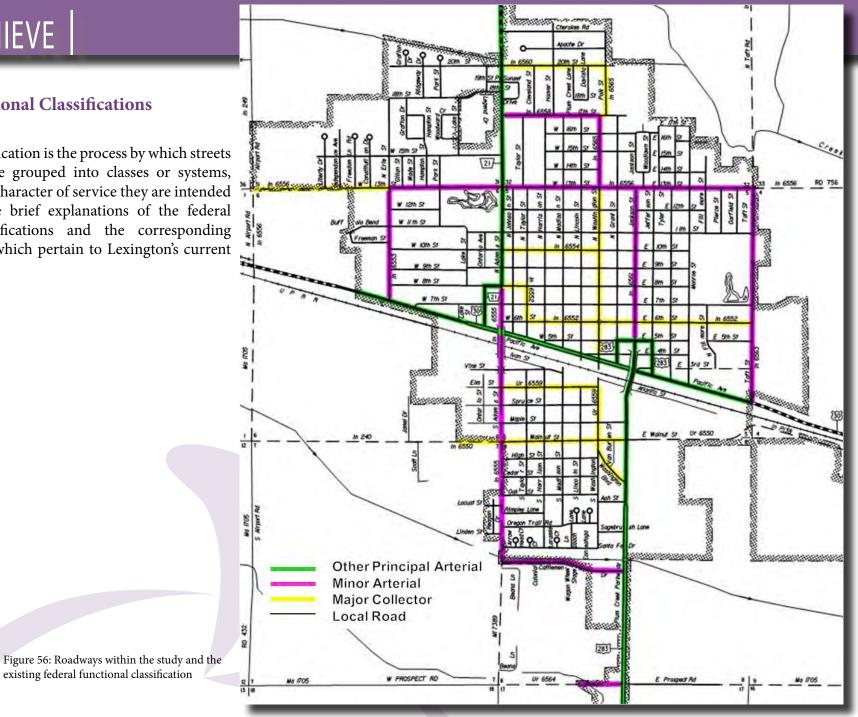
13th Street. 13th Street serves as a major route for intercity traffic. It collects and distributes traffic to and from every major north-south route explained above, allowing traffic to move east-west throughout the study area. The airport, hospital, and several schools and parks abut 13th Street, or are within a block.



ACHIEVE

Federal Functional Classifications

Functional classification is the process by which streets and highways are grouped into classes or systems, according to the character of service they are intended to provide. The brief explanations of the federal functional classifications and the corresponding map, Figure 56, which pertain to Lexington's current classifications:





Interstate (e.g., I-80): A divided, limited access facility with no direct land access and no at-grade crossings or intersections. Interstates are intended to provide the highest degree of mobility serving higher traffic volumes and longer trip lengths.

Other Principal Arterial (e.g., U.S. 30): Permit traffic flow through urban areas and between major destinations. Principal arterials carry a high proportion of the total urban travel, since movement and not necessarily access is the primary function.

Minor Arterial (e.g., Adams Street, Cattlemens Drive): Collect and distribute traffic from principal arterials and interstates to streets of lower classification, and, in some cases, allow traffic to directly access destinations. Access to land use activities is generally permitted, but is oftentimes consolidated, shared, or limited to larger-scale users.

Major Collector (e.g., 6th Street, Washington Street): Provide for land access and traffic circulation within and between residential neighborhoods and commercial and industry areas, as well as distribute traffic movements from these areas to arterial streets. Collectors do not typically accommodate long through trips and are not continuous for long distances.

Local Road: Offer the lowest level of mobility and highest level of local property access. Local streets typically make up the largest percentage of street mileage and provide direct access to adjacent land uses.

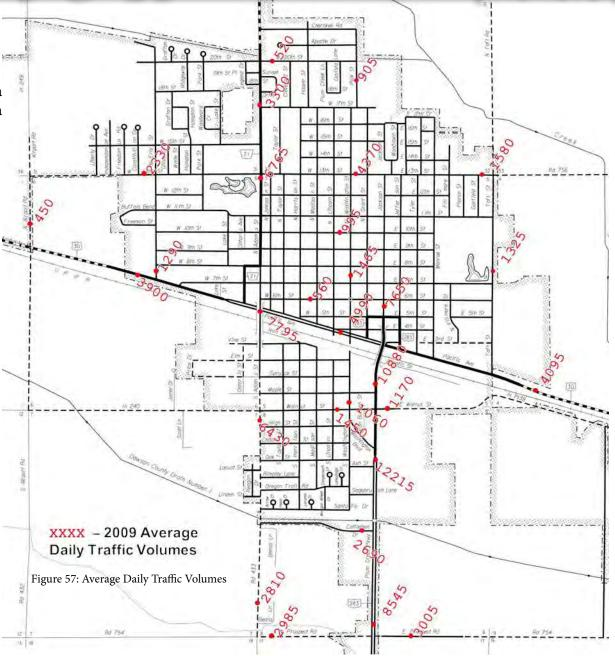
ACHIEVE

[TRANSPORTATION SYSTEM PLAN] Comprehensive Plan - Lexington, Nebraska

ACHIEVE

Traffic Volumes

Average daily traffic (ADT) volumes in the study area collected for existing conditions in 2009 by the Nebraska Department of Roads are shown in Figure 57.



Major Bridges

There are two major bridges in the Lexington Area, both of which are used to cross over U.S. 30 as well as the Union Pacific Railroad tracks. The easternmost bridge in Lexington is served by Jackson Street on the north, and U.S. 283 on the south, allowing direct access to and from I-80. The bridge on the western side of Lexington is located on Adams Street, an arterial road, which turns into NE-21 just north of the bridge.



[TRANSPORTATION SYSTEM PLAN] Comprehensive Plan - Lexington, Nebraska

Texington

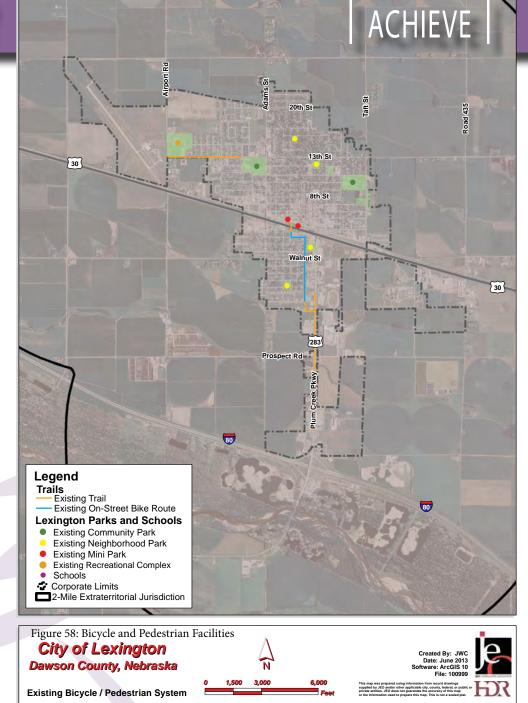
Bicycle and Pedestrian Facilities

There are a number of bicycle and pedestrian facilities in and around the Lexington Area including sidewalks, on-road bicycle facilities and off-road paths.

Figure 5 shows existing on-road and off-road facilities in the Lexington Area.

On-Road Facilities. On-Road facilities, such as paved shoulders or bicycle lanes exist in certain areas of Lexington in order to provide connectivity to off-road facilities. Altogether there is about one mile of on-road facilities.





Bicycle and Pedestrian Facilities

197



Off-Road Facilities. Off-road facilities in Lexington are mostly comprised of shared-use paths for pedestrian and bicycle usage. Currently there are just under three miles of off-road paths in the area, most of which are adjacent to arterial roads. There are two main segments of off-road facilities. The longer of the two runs north-south, starting a quarter mile north of I-80, and stops just south of U.S. 30. The second segment, which is approximately one mile in length, runs eastwest (adjacent to 13th street) from Airport Road to Plum Creek Park.



"The Lex-Plan 2013" ACHIEVE

Air Service

198

The Lexington Area is currently served by Jim Kelly Field for air-related transportation services. Jim Kelly Field is located at 13th Street and Airport Road and is directly accessible from U.S. 30. Most air-travel to and from Jim Kelly field occurs seasonally from June to August and remains within a 40 mile radius of the Lexington Area.

There are two existing runways at Jim Kelly Field. The larger runway, with dimensions of 5,497 feet long by 100 feet wide, is paved with concrete and is currently in excellent condition. The second runway is 3,200 feet long by 250 feet wide and remains unpaved. Because of limited space, these two runways do not provide room for any future improvements. However, there is space for a third runway (4,600' x 75'), in which future plans indicate construction within the next 20 years. Source: Lexington, Nebraska Airport Layout Plan, 2011.

Railroad

The study area is currently served by a single, major railroad, Union Pacific. The railroad tracks run east-west, adjacent to U.S. 30, bisecting Lexington into two sections, north and south. Currently, more than 100 freight trains run through Lexington daily.

There are two at-grade crossings anchoring the east and west borders of the study area. The atgrade crossing to the east is on County Road 435. The at-grade crossing to the west is on Airport Road. Both crossings allow north-south access across the railroad tracks for vehicular traffic.

Public Transit

Lexington and surrounding areas in Dawson County are served by Reach Your Destination Easily (R.Y.D.E.) Transit. R.Y.D.E. is a public transit system that operates in seven central Nebraska counties. In Dawson County, the R.Y.D.E. system is operated from the Grand Generation Center at 407 East 6th Street in Lexington. R.Y.D.E. offers public transportation to medical appointments, shopping areas, congregate dinners, and social activities in Dawson County Monday through Friday, 8 AM to 5 PM.



ACHIEVE



ACHIEVE

"The Lex-Plan 2013"

Future Transportation Plan

Future Travel Changes

Demands on the future transportation system are forecast based on the future development patterns identified in the Comprehensive Plan's land use planning elements. Transportation systems not only move people and goods, but they also shape the natural and built environment, guide how communities develop, and influence quality of life. The planning process recognizes that transportation and land use development influence one another. The type, location and intensity of land development directly influences travel across a study area. Conversely, the type, location, and level of transportation system access and mobility impacts land use development patterns. Thus, the transportation element of this plan is intrinsically connected to the land development portions of the Lexington Comprehensive Plan.

[FUTURE TRANSPORTATION PLAN] Comprehensive Plan - Lexington, Nebraska

The Lexington Travel Model

As a part of the Lexington Comprehensive Plan and Transportation Plan, the Lexington travel demand model has been updated. The travel demand model is a tool that is used to evaluate how people travel. The model, a computer application, estimates travel based on two main sets of input data:

1) Lexington land uses, specifically where people in live, work, go to school and shop.

2) Lexington transportation infrastructure, specifically the street system.

The model is a set of parameters and equations that are adjusted to capture the relationships between these two input data sets in Lexington. When applied, the model evaluates the interaction of the provided land use and street system information. The model can be used to predict answers to these questions:

How does travel change under different land use scenarios? For instance, we have tested the future Lexington Comprehensive Plan land development scenario and forecast how traffic volumes change across the community.

How does travel change when different improvements or adjustments are made to the roadway network? An example would be evaluating how traffic volumes change if a new street is added, or if an existing, congested street is widened.

Automobile travel is the primary mode of travel in Lexington. The travel demand model was set up to estimate motor vehicle travel on the roadway network. The model does not estimate bicycle, pedestrian or transit usage.

Applying the model to estimate future travel first requires that the model is validated to current, observed travel conditions. Model validation was completed by adjusting the model parameters so that it provided travel estimates that reasonably reflected observed traffic levels/patterns.

ACHIEVE

ACHIEVE



The Lexington Travel Model was applied using the 2035 land development scenario from the Comprehensive Plan, in combination with the "existingplus-committed" (E+C) Lexington roadway network. The 2035 E+C roadway network assumes the current street / roadway system is not improved beyond those projects programmed in the current One & Six Year Street Improvement Plan. The Street Improvement Plan is documented in the "Future Street and Roadway System" section of this Chapter.

lexington

The amount of growth anticipated for the Lexington Area by 2035 is:

An increase of 1,590 households or 40% increase between 2010 and 2035.

An increase of 1,758 jobs or 26.1% increase between 2010 and 2035.

The anticipated changes in households and employment between 2010 and 2035 are shown in Figures 60 and 61. The new housing and employment growth is illustrated by Traffic Analysis Zone (**TAZ**) boundaries, the basic geography unit of the travel demand model.

Figure 62 documents the existing and forecast 2035 E+C network trip volumes for Lexington. The 2035 traffic forecasts were developed by the travel model, based on the 2035 household and employment levels documented above and the E+C roadway network. For the Lexington area as a whole, the following travel changes are forecast:

• **Trip Growth:** The number daily number of trips that are made across the Lexington area (called "trip generation") is projected to increase by 36% between 2010 and 2035.

• Vehicle-Miles Traveled (VMT) Growth: VMT is the total length of all trips made in Lexington, and is a simple calculation of the number of area trips multiplied by their trip length. VMT is projected to increase by 41% between 2010 and 2035. This increase in VMT is related to the average trip length.

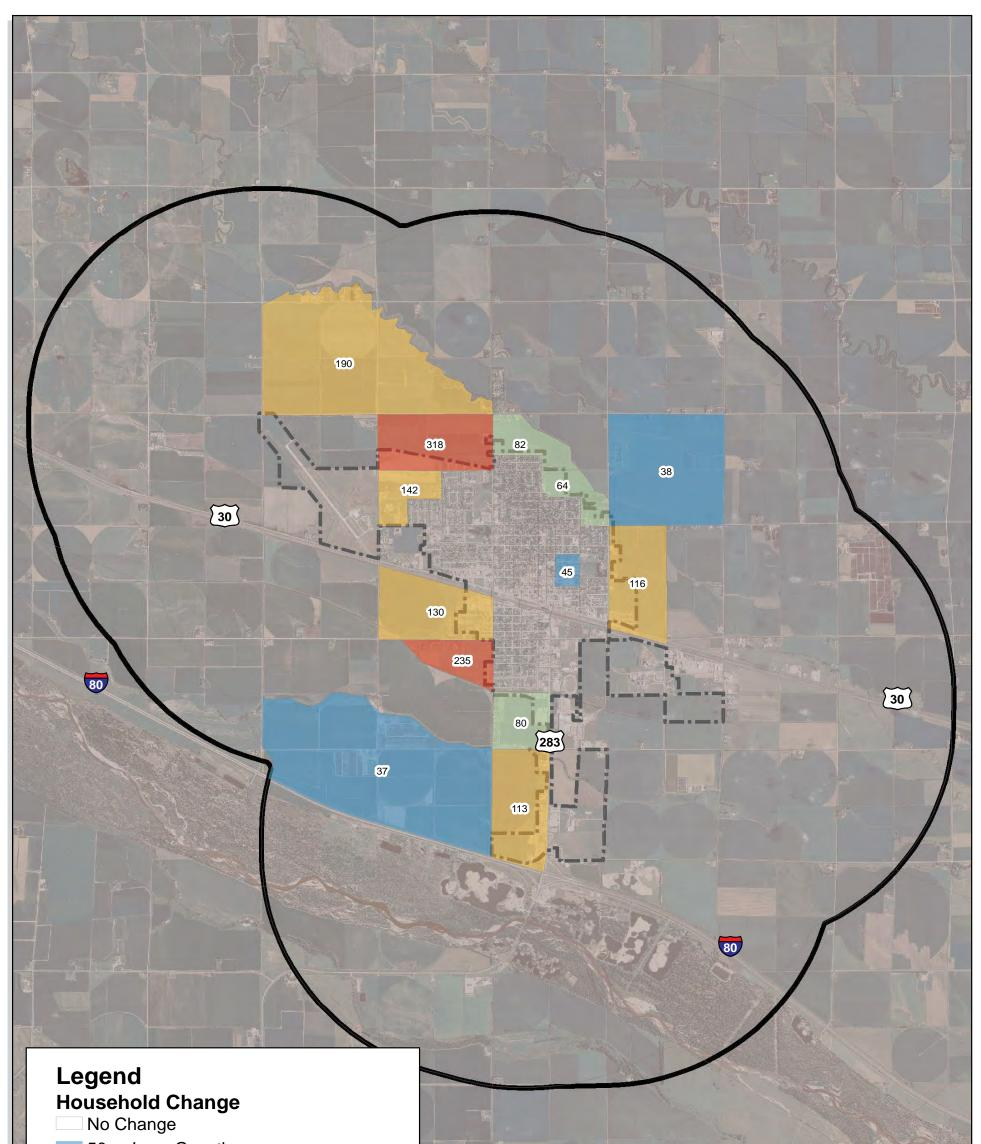







Figure 59: Future Housing

City of Lexington Dawson County, Nebraska

2010 to 2035 Household Change



Created By: JWC Date: June 2013 Software: ArcGIS 10 File: 100999



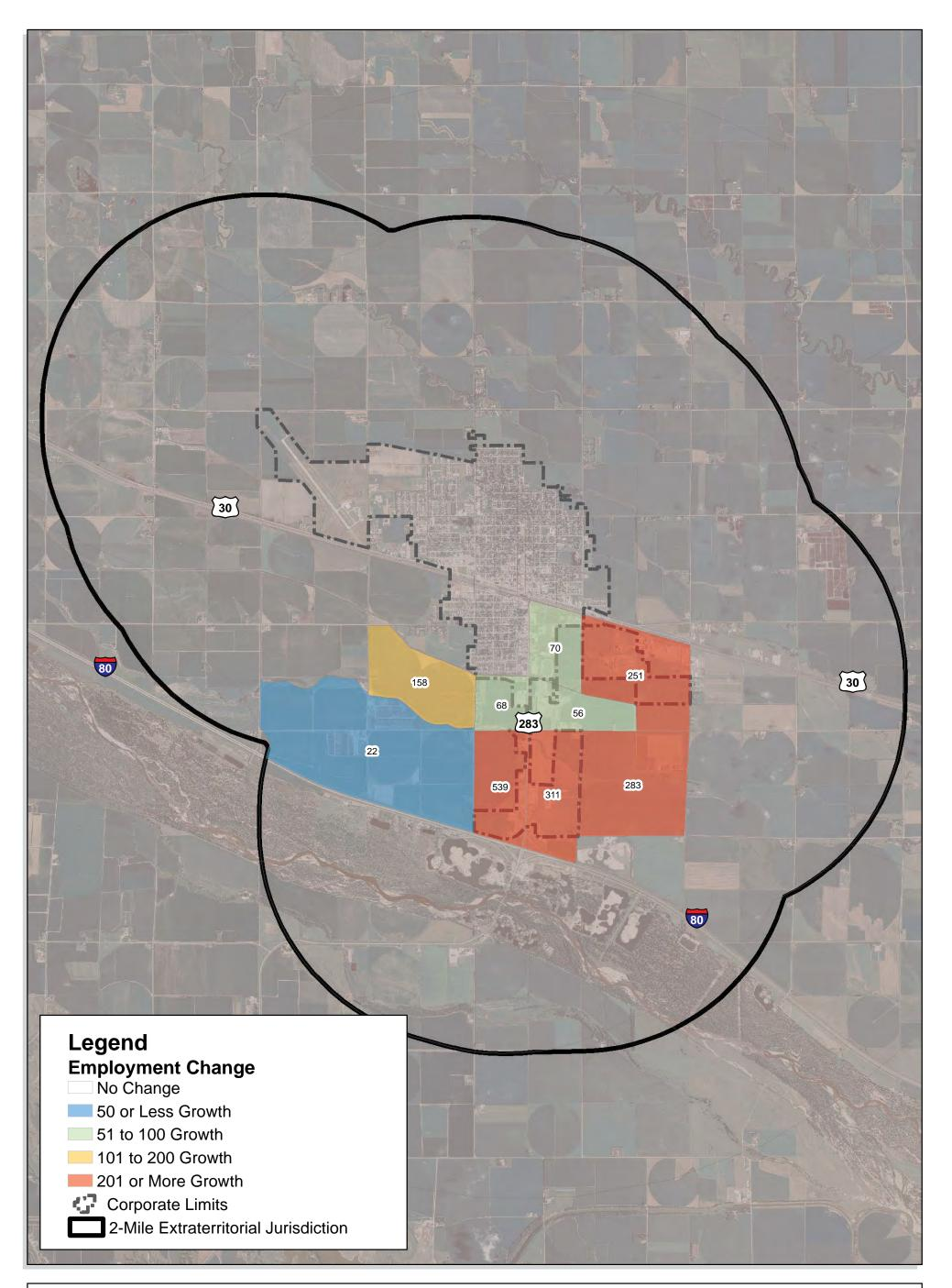



Figure 60: Job Growth

City of Lexington Dawson County, Nebraska

2010 to 2035 Employment Change



Created By: JWC Date: June 2013 Software: ArcGIS 10 File: 100999





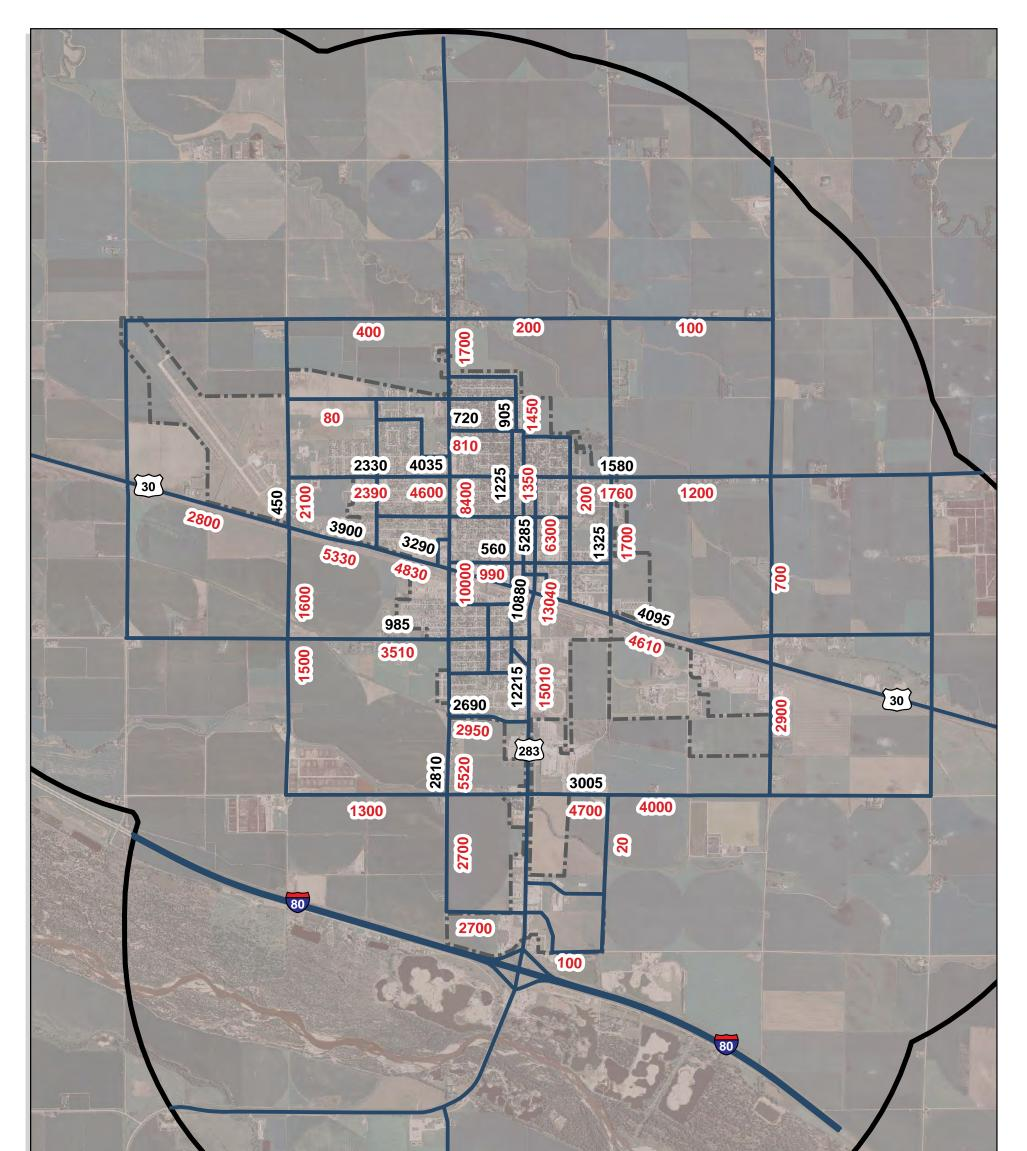





Figure 61: Existing and Future Volumes

City of Lexington Dawson County, Nebraska

2009 to 2035 Daily Traffic Levels



Created By: JWC Date: June 2013 Software: ArcGIS 10 File: 100999



Future Transportation System

ACHIEVE

Future Street System

"The Lex-Plan 2013

Roadway System Issues

There are limited traffic operations issues in Lexington, from the perspective of excessive travel delays or congestion. There are, however, opportunities to improve connectivity or address stakeholder-identified transportation deficiencies through the transportation plan. Those issues raised by Stakeholders for the roadway system include:

Identification of a truck route for regional trucking traffic into / through Lexington

Truck routes should be identified for both the existing and future system. The near-term truck route should be an appropriate route based on the existing street and roadway system. A future long-term truck route should also be identified, to take advantage of planned improvements to the Lexington street network.

Grade-Separated Crossings of the Union Pacific Mainline Railroad Tracks

Lexington has grown on both sides of the UP mainline tracks. There are approximately 20,000 daily motor vehicle trips that cross the railroad in the study area. The main crossings through the heart of Lexington are grade separated structures over the tracks. A third roadway-rail grade separation, a County Road 435 bridge over the railroad tracks, is included in the current City of Lexington street improvement plan and is expected to be constructed in the next few years.

Implementation of a Coordinated Wayfinding Signage System

There was interest from stakeholders in providing a coordinated wayfinding system providing signage for the major civic uses and visitor attractions in the Lexington area.

Roadway System Issues

Traffic Safety on Streets around Schools

Stakeholders have identified issues with traffic safety and signage on streets around schools. Safe Routes to School (SRTS) has been a traditional funding source to improve safety for children walking / biking to school, with \$1 million in annual funding for SRTS projects and programs in Nebraska. In 2007, Lexington implemented a SRTS program called the Street and Bicycle Safety Program that provided student and parent education and training of volunteer crossing guards around the four elementary schools. The program was run by the Lexington Community Fitness Initiative (CFI). The future of SRTS program in Nebraska is undecided under the recent MAP-21 Federal Transportation funding legislation. Under MAP-21, funding for SRTS eligible programs have been merged into a flexible funding program called "Transportation Alternatives." SRTS projects will compete against other projects for funding. Thus, although possible, funding sources for safety improvements around schools are slightly more uncertain.

Downtown Brick Streets

ACHIEVE

Lexington has several historical brick streets in the downtown area. Public opinion is mixed on the streets, with some motorists complaining about the uneven and noisy surface. Other stakeholders have pointed out that the brick streets provide effective traffic calming, forcing vehicles to drive at a slower speed improving vehicular and pedestrian safety, while adding character to the downtown area.

ACHIEVE

Lexington Street Improvement Plan

The City of Lexington maintains a *One & Six Year Street Improvement Plan* that is updated on an annual basis. The Street Improvement Plan represents the programmed street and trail projects that have identified funding sources and are anticipated to be constructed / implemented; the list is broken down into a 1-year list and a 6-year list. The draft 2013-2018 Lexington Street Improvement Plan includes several projects that maintain, reconstruct, or add new infrastructure to the street and roadway system.

The proposed projects programmed in the 2013 one-year plan include:

Paving improvements to the following street segments:

Heartland Road from Frontier Road to Heartland Drive. Jackson Street from 8th Street to 13th Street. Airport Road north to the corporate limits. Jeffery Road south of Prospect Road.

Reconstruction of all or part of the following street segments:

6th Street and Jackson Street reconstructions, including new center left turn lanes and will allow for future 6th/Jackson traffic signal. 13th Street from Adams Street to Park St (includes Lighting Improvements). Grant Street from 7th Street to 8th Street to improve sight distance and storm sewer.

New infrastructure projects include:

The grade separation of County Road 435, including a new bridge over the UP Railroad and US Highway 30. This project is listed in two phases; it is currently undergoing design and environmental documentation.

Lexington Street Improvement Plan

The proposed projects programmed in the 2013 *six-year plan* include:

Paving improvements to the following street segments:

Walnut Street near US Highway 283 to ½ mile east. Ontario Street from 9th Street to 10th Street. 6th Street from Lincoln Street to Taylor Street. South Adams Street from Prospect Street to Frontier Street. CED Addition residential street paving (includes sewer improvements)

Reconstruction of all or part of the following street segments:

Taft Street from 6th Street to 13th Street. Taylor Street storm sewers from US Highway 30 to 8th Street. 20th Street and Polk Street, including new lighting. Monroe Street from 10th Street to 13th Street.

New infrastructure projects include:

The extension of 18th Street from Adams Street to Lake Street. The extension of Frontier Road from Plum Creek Parkway to Adams Street. The extension of 20th Street from Erie Street to Airport Road. The extension of Independence Street from north of 15th Street to 20th Street.

Other projects, including:

Bridge replacement over city drainage ditch ½ mile east of US Highway 30 and Taft Street. Miscellaneous ADA Sidewalk Improvements. Adams Street Lighting and Box Culvert Improvements. Erie Street lighting improvements, US Highway 30 to 13th Street. Miscellaneous Street Panel Replacement Projects. Various Trail Paving Projects from Trail Master Plan.

ACHIEVE

Improved Wayfinding Opportunities

Stakeholders have identified the desire for an improved wayfinding signage system to direct travelers to civic and tourist destinations in Lexington. While the Transportation Plan is too broad in scope to provide a detailed Wayfinding Plan for Lexington, it does provide an opportunity to lay out a scope and planning process for a Lexington Wayfinding Plan.

The various elements to the Wayfinding Plan approach could include:

Develop a wayfinding vision, including establishing the goals of the wayfinding system. In general, the wayfinding plan should provide:

A coordinated and comprehensive signage system.

Directions to key destinations from major gateways to Lexington.

Limited signage to key locations, to reinforce the importance of each sign.

Establish and define the destinations that the wayfinding system needs to support. Surveys, interviews with stakeholders, or other methods might be used as the means of establishing the destinations to include in the wayfinding system.

Organize the destinations into a hierarchy or groupings, with different signage classes for each grouping of destinations.

Work with stakeholders to develop a signage typology for Lexington. These varying sign types will relate back to the wayfinding goals, and will include the different functional groupings of signs. An example of a sign typology system is provided in Figure 63.

Document the current Lexington directional signage inventory. This establishes the current directional sign conditions in Lexington, providing a baseline for the types of signage additions / changes that need to be implemented.

Develop a consistent sign branding approach that meets the Lexington wayfinding vision. This includes identifying the appropriate signage graphics, lettering fonts, and directional symbology.

Develop a Wayfinding Implementation Policy that covers:

Sign placement location guidelines.

Regulation of the types of destinations eligible for signage.

Identification of program funding.

Jurisdictional requirements for signage on City, County, State facilities.

Hold a system design workshop, where stakeholders identify the primary gateways into Lexington, and the likely routes by which travelers will access the various destinations. This task will lay the framework for potential signage locations and identify the implementation corridors.

Develop a detailed implementation plan for the wayfinding system. The wayfinding system will include the appropriate locations for sign placement by identifying:

Consistency of existing wayfinding signage. Make recommendations for removal, modification or maintenance of current signage.

Sign placement by corridor. Many variables will affect sign placement, including the presence of other regulatory signs, the presence of obstructions such as trees, street furniture, utilities, etc., and travel speeds in the corridor.

Cost estimates by element.

Funding plan to support implementation.

[FUTURE TRANSPORTATION PLAN] Comprehensive Plan - Lexington, Nebraska



lexington


ACHIEVE



Monument Gateway

Typical Gateway

Directional / Trailblazer



Source: City of Alexandria, VA Wayfinding Program Design Guidelines

Figure 62: Wayfinding Examples

ACHIEVE

Future Freight System

The efficient movement of freight is an essential component of the Lexington transportation system, as the movement of goods within and through the study area affects several key industries, including manufacturing, retail, and agriculture. The Lexington Transportation Plan addresses Freight by identifying the critical elements of the transportation system that support freight movement, and minimize conflicts between freight movement, quality of life, and other modal systems.

Truck Routes

Lexington stakeholders have identified the need for through truck routes in the city. To be effective, truck routes need to be continuous, direct, and have sufficient pavement and geometrics designed to meet truck travel requirements. Figure 65 identifies the draft truck route plan for Lexington, which provides direct through travel for traffic on US Highway 30 and US Highway 283.

As noted in Figure 65, the truck routes are broken into two phases:

short-term

Short-term routes:

These are routes that can support truck traffic through Lexington with the current street and roadway system.

Long-term routes:

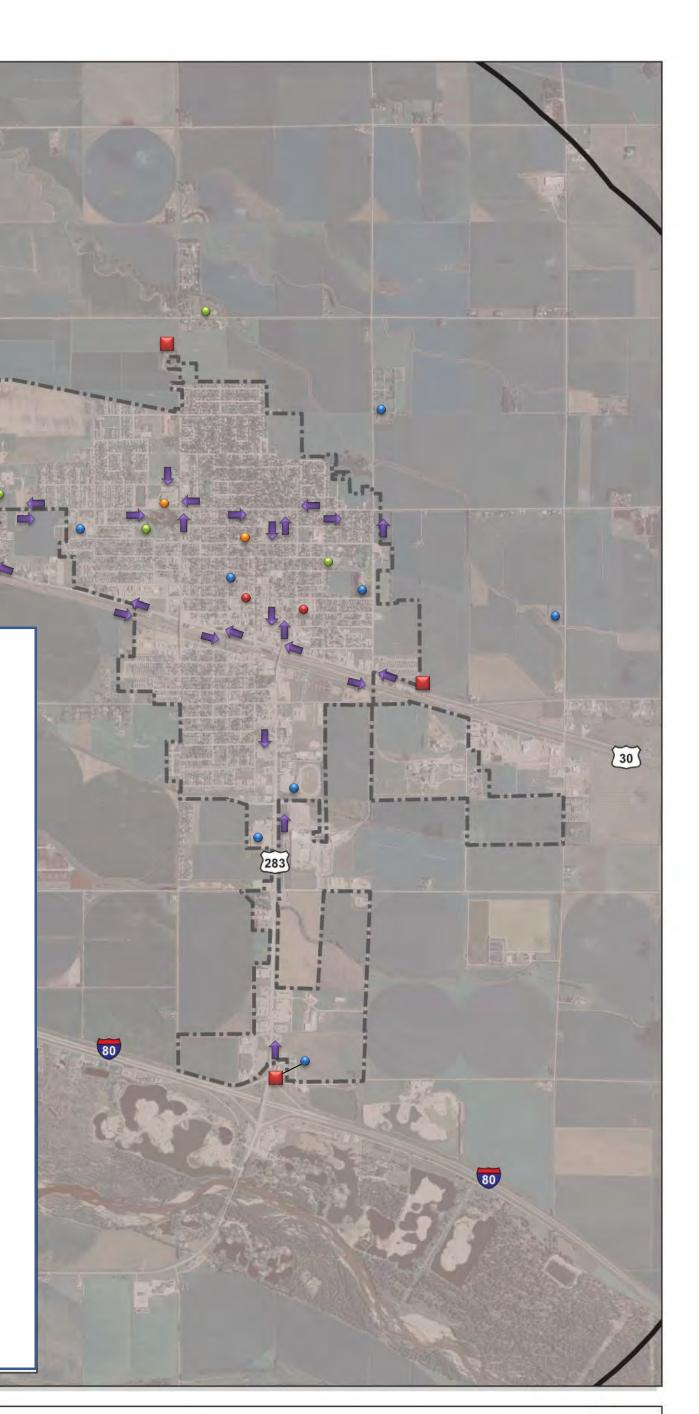
These are routes that include planned, currently incomplete street and roadway corridors that could support truck travel oriented away from the core of Lexington. One key street and roadway network improvement that is required for the long-term route on the east side of Lexington to be implemented is the County Road 435 Bridge over the UP railroad tracks.

long-term

Legend

30

- Gateway Marker
- Directional Sign Location
- High School Middle School/YMCA
- Municipal Building Courthouse Downtown
- Optimist Rec Complex
 Plum Creek Park
 Aquatic Center/Oak
 Park
 Mac's Creek Winery
- Library
 County Museum
 Fairgrounds




Opportunity Center Airport Hospital Heartland Military Vehicle Museum Cemeteries

Figure 63: Potential Wayfing Map, Lexington

City of Lexington Dawson County, Nebraska

Potential Wayfinding Signage System



Created By: JWC Date: June 2013 Software: ArcGIS 10 File: 100999



This map was prepared using information from record drawings supplied by JEO and/or other applicable city, county, federal, or public or private entities. JEO does not guarantee the accuracy of this map or the information used to prepare this map. This is not a scaled plat.



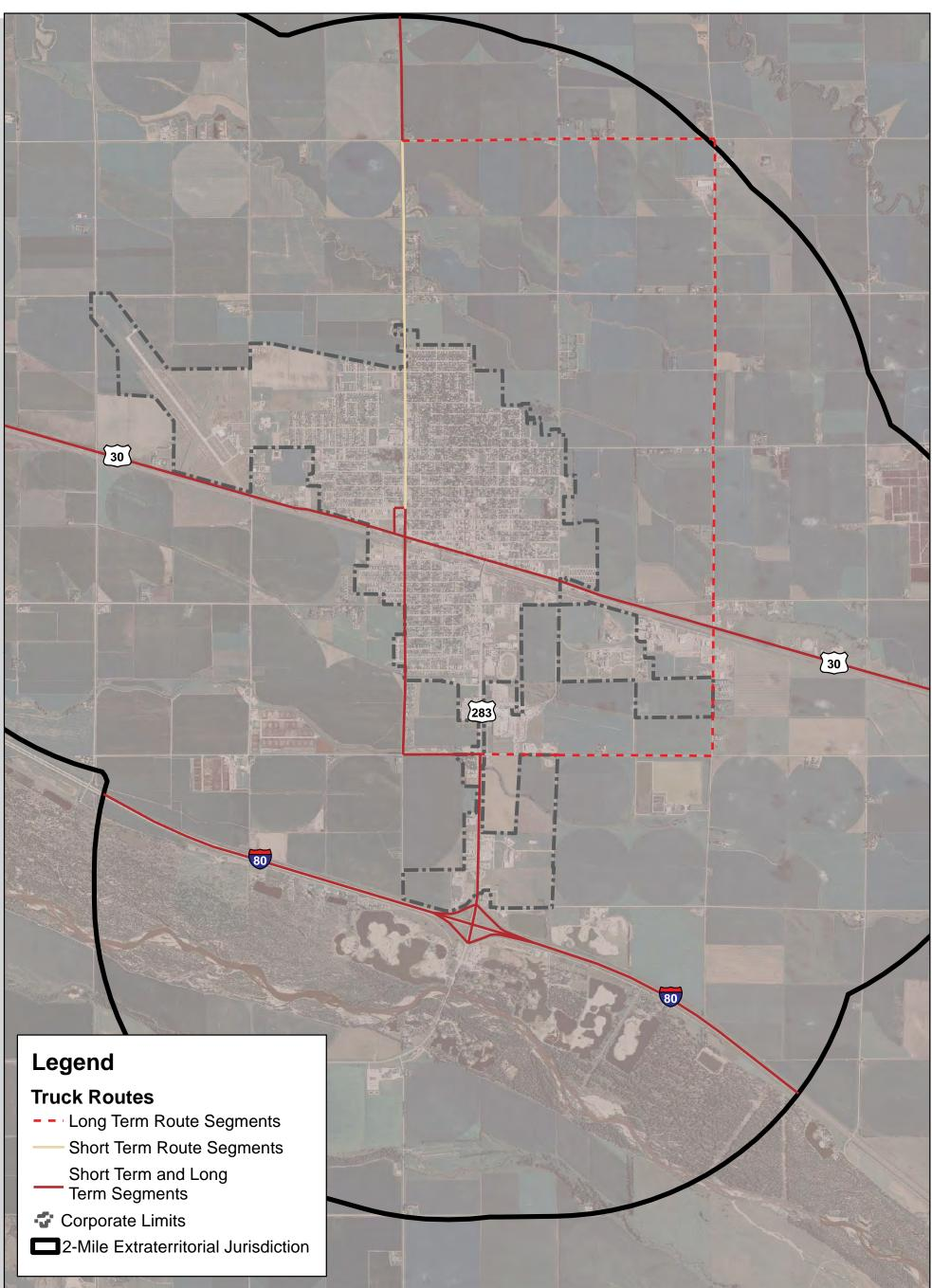



Figure 64: Possible Truck Routes through Lexington

City of Lexington Dawson County, Nebraska

Short-Term / Long-Term Truck Routes



Created By: JWC Date: June 2013 Software: ArcGIS 10 File: 100999



This map was prepared using information from record drawings supplied by JEO and/or other applicable city, county, federal, or public or private entities. JEO does not guarantee the accuracy of this map or the information used to prepare this map. This is not a scaled plat.



lexington

Railroad Crossings

Conflicts and train noise related to the street-rail crossings have been identified as an issue by stakeholders. Lexington lies along one of the busiest segments of the Union Pacific (UP) Railroad mainline. This part of the UP carries more than 135 trains a day and is part of one of the longest sections of triple track in the United States. A focus area of the Transportation Plan relative to freight rail is the rail crossings. At grade rail crossings are of particular concern, as these are locations where there is the potential for conflicts between vehicle/pedestrian/bicyclist and train activities. Additionally, noise from train horns affects some residents of Lexington area, as trains must sound their horn when approaching a public road crossing of the rail tracks. Figure 66 illustrates the current at-grade and grade separated rail crossings of the UP mainline in the Lexington area.

Lexington has significantly reduced the number of at-grade rail crossing through the city over the years and currently has very few at-grade crossings of the UP Mainline through the core of the city. Arterial corridors that provide grade-separated bridges over the Union Pacific mainline are:

Adams Street Bridge.

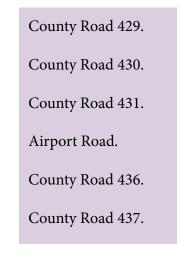
The Plum Creek Parkway / Jackson Street Bridge.

The Madison Street pedestrian bridge also provides a key non-motorized gradeseparated crossing of the UP tracks.

The County Road 435 is currently an at-grade crossing of the UP tracks, but a grade separation is programmed near term improvement in City's *Street Improvement Plan*.

The remaining at-grade crossings of the Union Pacific mainline in the study area include:

ACHIEVE



"Union Pacific in Nebraska", Union Pacific Railroad. www.up.com/cs/groups/public/documents/up_pdf_nativedocs/pdf_nebraska_usguide.pdf

Railroad Crossings

Trains are required to sound their horns within 15 to 20 seconds of crossing a public roadway at-grade, but never more than ¹/₄ mile away from the at-grade crossing. While this leaves over two miles of rail tracks through the heart of Lexington where train horns do not directly sound, train horns are currently required t o sound as they approach crossings on the edges of Lexington. Noise from train horns was an issue identified by Lexington stakeholders.

Automated wayside horns can be a substitute for the locomotive horn at crossings equipped with flashing lights and gates. The automated horns are beneficial because they are acoustically targeted at the crossings to give the proper warning to approaching vehicles and pedestrians, but produce less ambient noise for adjacent neighborhoods.

Quiet Zones are railroad segments where trains are not required to sound the horn at railroad crossings. Quiet Zones are granted in locations where rail crossing(s) meet a certain level of safety. There are several requirements to qualify for a quiet zone, including that each crossing must have at least one Supplementary Safety Measures (SSMs). Potential SSMs that a community can consider include :

Temporary (Time of Day) or Permanent Closure of a Public Highway-Rail Grade Crossing.

Four-Quadrant Gate System.

Gates with Roadway Medians or Channelization Devices.

One Way Street with Gate(s).

A detailed assessment of safety risk is required to qualify for a quiet zone. For a crossing or series of crossings to qualify, it must be demonstrated that the crossing, without a train horn sounding, has a lower crash risk than the national average. The types of crossings currently in place in Lexington are illustrated in Figure 66.

ACHIEVE

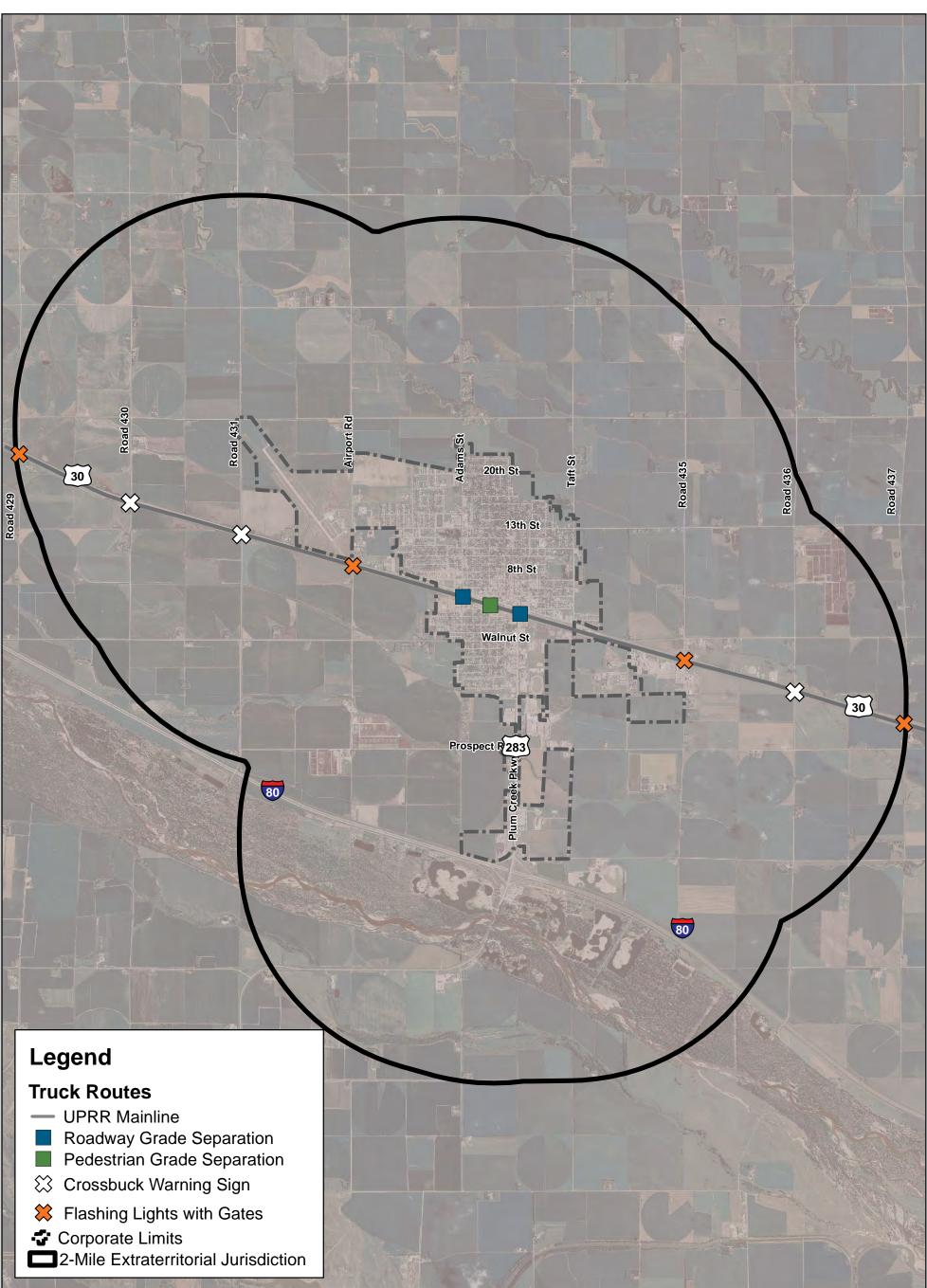



Figure 65: Railroad Crossings

City of Lexington Dawson County, Nebraska

Current Rail Crossings and Crossing Types



Created By: JWC Date: June 2013 Software: ArcGIS 10 File: 100999

This map was prepared using information from record drawings supplied by JEO and/or other applicable city, county, federal, or public or private entities. JEO does not guarantee the accuracy of this map or the information used to prepare this map. This is not a scaled plat.



lexington

ACHIEVE

Future Transit System

Transit Issues

The Lexington area demand-response (also known as "dial-a-ride") transit service, the Dawson County Handi Bus, serves the Lexington area the following times each week:

Monday: 8:30 AM and 4:00 PM. Wednesday: 8:30 AM and 1:30 PM. Friday: 8:30 AM and 4:00 PM.

In addition to these hours of community operation on Mondays, Wednesdays, and Fridays, Handi Bus provides lunch rides to/from Grand Generation Center between 11:00 AM and 1:30 PM on Tuesdays and Thursdays. The other weekday time slots are used in other towns around Dawson County. No communities receive Saturday, Sunday, or evening service. The fare for most trips is \$1, and trips are only made in and around the City limits.

Handi Bus operates two (2) minibuses with a capacity of 14, two (2) of those seats configured for handicap accessibility. Ridership for the entire County system is currently approximately 1,500 boardings per month, with an estimated half of those trips (750) provided in and around Lexington. Handi Bus is available to all community members, but the majority of Handi Bus trips are provided to disabled and senior riders. Another large portion of the trips in the Lexington area are work trips to the Tyson plant.

The main issue raised regarding demand-response service in Lexington is that it is only offered certain days of the week.

Currently, negotiations are underway between DCHB and Reach Your Designation Easily (RYDE). The Kearney-based transportation company may assume the responsibilities of Dawson County's services. If this happens, the schedules, services, and designations may change. This can be a great opportunity to expand services to residents. Currently RYDE serves Buffalo County and their current schedules and designations are listed on their website. http://www.mnca.net/ryde.html.

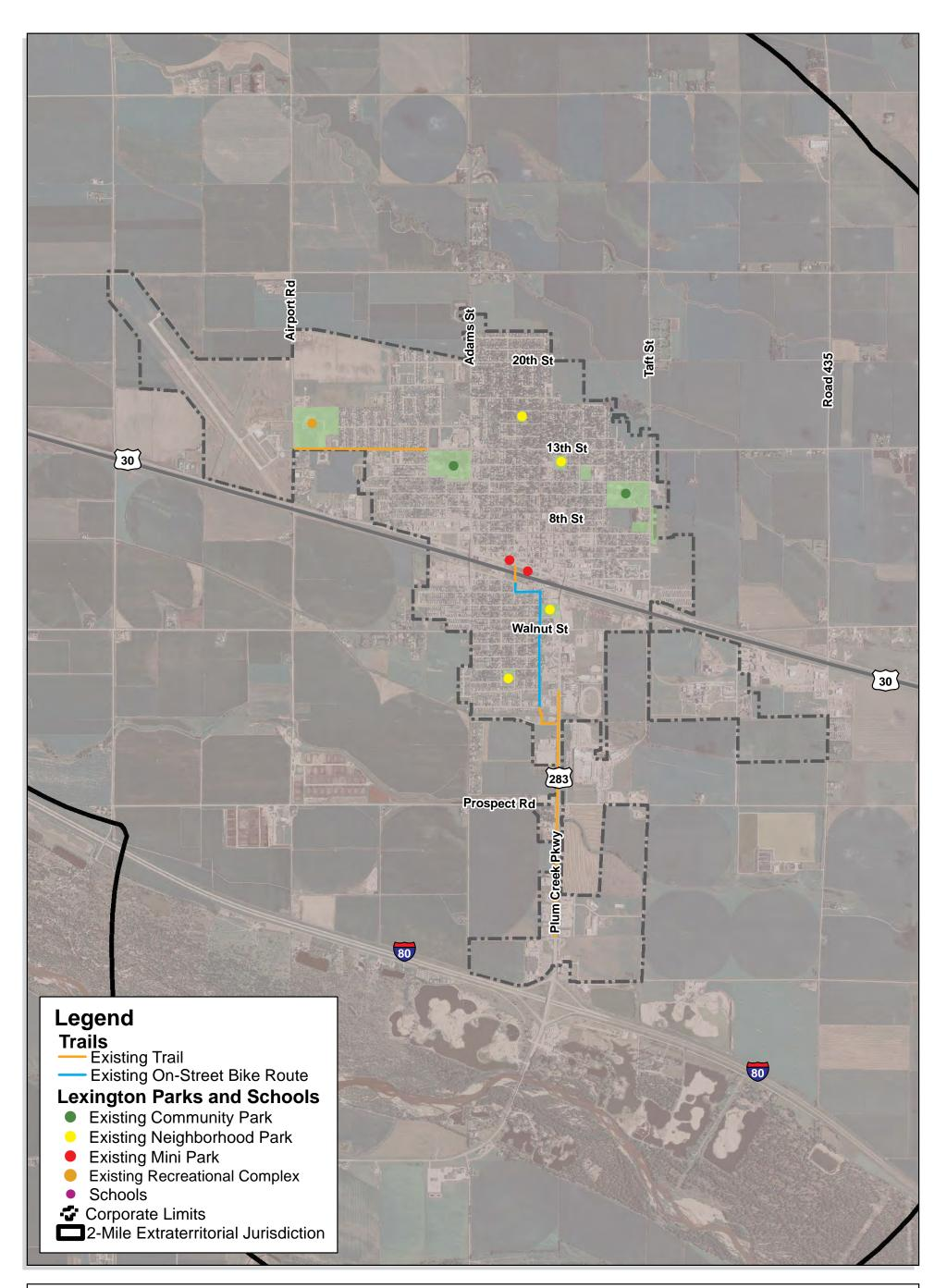



Figure 66: Current Bike & Pedestrian map, Lexington

City of Lexington Dawson County, Nebraska

Existing Bicycle / Pedestrian System



Created By: JWC Date: June 2013 Software: ArcGIS 10 File: 100999



This map was prepared using information from record drawings supplied by JEO and/or other applicable city, county, federal, or public or private entities. JEO does not guarantee the accuracy of this map or the information used to prepare this map. This is not a scaled plat.



ACHIEVE

lexington

Future Transit Options

The current transit service-type, demand-response transit, is likely appropriate for Lexington for the foreseeable future. However, in discussions with the current transit provider, it is believed that there is demand for additional service hours in Lexington. Handi Bus is limited in that a county-wide service with only two vehicles controls the level of service that they can offer. If additional vehicle capacity were available in the future, the expansion of Lexington demand-response service should be explored. The first potential step would be to evaluate the expansion of the hours of operation on Wednesdays, and consider offering Tuesday and Thursday service to the Lexington area.

Future Complete Bicycle and Pedestrian Network

Too often in the past, many communities have considered mobility solely from the perspective of vehicular traffic, and how to increase speed and decrease travel time via automobile. This one-sided approach to mobility planning has historically pushed pedestrian and non-vehicular mobility to locations outside of the street environment, in turn limiting the viability of bicycle travel as a practical travel option within the community.

In discussions with Lexington public and stakeholders, a primary transportation system objective was to provide bicycle and pedestrian system connections between some key uses in the city, including trails, parks, schools, and civic institutions. The current trail and bicycle system is shown in Figure 67. Sidewalks are an essential part of the Lexington transportation system, because regardless of travel mode (car, bike, transit, walking) at some point during every trip we are a pedestrian. This need is supported by the extensive sidewalk system that connects most neighborhoods across Lexington.

Future Complete Bicycle and Pedestrian Network

In addition to the stakeholder-identified need for a more comprehensive bike and pedestrian system, specific issues identified by stakeholders include:

Enhancing existing bike paths / trails by adding trees and benches.

Adding bike racks downtown to provide amenities that encourage biking around town.

It is recognized that weather limits the year-round attractiveness of bicycle and pedestrian travel for some community members; rain, snow, and ice covered streets and trails will dissuade many commuters from walking or biking to destinations. However, offering a wide range of non-motorized travel options provides Lexington one means to enhance the quality of life and travel options for its citizens. A "complete streets" approach to the Lexington multimodal network provides an integrated, connected network with access for all modes of travel on the current and planned Lexington street and roadway system. This balanced approach acknowledges that corridors provide bicycle, pedestrian and transit accessibility to different levels; some roadways will continue to emphasize vehicular travel while others will provide on-street bicycle facilities, and accommodate safe pedestrian travel and crossings. The key is to provide a safe and connected network for all modes of travel.

To enhance the existing bike trail and robust sidewalk network, there are several tools available to the Lexington community as it plans for a complete bicycle network. This section describes the various options available to Lexington as different tools and strategies are considered to address the bike and pedestrian connectivity needs of the community.



lexington

Available Bicycle / Pedestrian Tools

There are several strategies that can be used to improve the bicycle and pedestrian network in Lexington. In general, these strategies can be placed into one of two categories:

ACHIEVE

Off-street strategies, such as shared-use paths (trails).

On-street strategies, as part of a shared lane, dedicated bicycle lane or paved shoulders.

Off-Street Strategies

Off-street, shared-use paths (or trails as they are often called) are pedestrian and bikeways that are physically separated from motorized vehicle traffic by an open space, boulevard, or a barrier. Vehicular traffic cannot travel along shared use paths. Shared use paths provide a dedicated segment for recreation and travel for walkers, runners, bicyclists, skaters and other non-motorized users. Lexington has a shared use path that runs for approximately 1.5 miles along Plum Creek Parkway.

Often in an urban setting like Lexington, shared-use paths are provided adjacent to existing roadways within the public right-of-way. Shared-use paths can also be within their own exclusive right-of-way, where available. There are some limitations to implementing off-street paths adjacent to roadways in an urban setting.

Right-of-way limitations: Shared-use paths are generally 10 to 14 feet wide. Add in the separation required between the street and path, and this often exceeds the available public right-of-way adjacent to streets.

Bicyclist safety: Shared-use paths adjacent to roadways with cross-streets and driveways increase the level of bicycle-vehicle conflicts, leading to increased safety concerns. Vehicles turning from / to cross-streets often do not notice or expect bicycle traffic on the sidepath, as they are often looking at the street for vehicular conflicts (not looking at the sidepath). There are multiple other safety concerns with sidepath bicycle travel that increase the average crash rates for bicycle travel on sidepaths compared to on-street travel.

Due to these limitations, it would be nearly impossible to provide a sufficiently comprehensive and connected travel network for the city entirely with shared use paths. In corridors where dedicated off-street path right-of-way cannot be provided, it is beneficial to consider supplementing off-street paths with a robust on-street bicycle network.

Available Bicycle / Pedestrian Tools

On-Street Bicycle Strategies

The majority of the community destinations which stakeholders wish to connect via bicycle and pedestrian facilities are located within already developed parts of Lexington. All of these key uses are adjacent to the street network. Streets and public right-of-ways account for approximately 30 percent of the land used in Lexington. Thus, the street network is an extensive, untapped resource that can provide enhanced bicycle and pedestrian connectivity across the community.

Bicycling is allowed and occurs on all types of streets and roadways, even if there are no special treatments to accommodate such as lanes, signage, striping, or designations to support bicycling. In many cases, streets in good repair can have limited conflicts for bicyclists and can provide a good bicycling environment without any bike-supportive facilities. In other cases, providing the needed bicycle facilities may make sense for the community. Thus, the appropriate type of on-street bicycle application can vary from corridor to corridor. The types of bicycle applications that can be used on-street include dedicated bicycle lanes and shared facilities, such as shared lanes, wide outside lanes, or wide paved shoulders.

Bicycle Lanes

Bicycle lanes, commonly known as bike lanes, are a portion of a roadway cross-section that has been designated for bicycle use by striping, signing and pavement markings. They are one-way facilities that typically carry bicycle travel in the same direction as the adjacent vehicular travel lane.

Dedicated bike lanes are an appropriate consideration when preferential or exclusive bicycle right-of-way is required. Along many collector and arterial streets, conflicts arise between bicyclists and motor vehicles, whether they be traveling or parked. In these cases, it is often beneficial to provide bike lanes to facilitate safe bicycle travel. By placing bicyclists in dedicated parts of the roadway cross-section, bike lanes provide bicyclists a more visible position to motorists that are entering and leaving the roadway.



ACHIEVE

On-Street Bicycle Strategies

Bicycle Lanes (con't)

The general characteristics of bike lanes are noted below:

Bike lane widths should generally be a minimum 4'-5' of dedicated width, depending on the presence of curb and gutter.

Bike lanes should be a wider 6 to 7 feet adjacent to a narrow parking lane to provide bikes more space outside of the "door zone" where parked vehicles doors may open.

In high-activity bike areas, wider bike lanes of 6 to 8 feet allow bikes of varying speeds to pass one another.

Along higher-speed and high-volume roadways, wider lanes also provide more lateral clearance for bicyclists.

Bike lanes are located to the right of vehicular travel lanes. If on-street parking is present, bike lanes are typically located between the travel lanes and the on-street parking area.

Bike lanes should not include raised pavement markings, rumble strips or rough utility covers for bicycle safety reasons.

Bike lanes are typically most-effectively marked by pavement markings, and some limited signs. The AASHTO guide notes that in cluttered urban settings, particularly with on-street parking, signage can be obstructed and go unnoticed by bicyclists and motorists. Typical signage might include a "Bike Lane Ahead" and a "Bike Lane Ends" to provide advanced warning to bicyclists.

Source: AASHTO Guide for Planning, Design, and Operation of Bicycle Facilities.

On-Street Bicycle Strategies

Shared Lanes

Shared lanes are lanes that bicycles use with vehicular traffic, and can be marked or unmarked. Typically, on local streets with low traffic volumes and low travel speeds, no special design considerations are required for bicycle travel. On more major roadways, shared lanes are typically 14 to 15 feet wide to provide sufficient width for vehicles to pass bicycles traveling in the same direction. When sufficient width is present to provide dedicated bike lanes or paved shoulders, these are the preferred treatments for bicycle travel.

Shared lanes are typically signed with "Share the Road" or "Bicycles May Use Full Lane" signs. Shared lane markings, often called "sharrows," alert motorists to the presence of bicyclists, while providing the following benefits to bicyclists:

Reinforces bicycle direction of travel.

Provides lateral guidance to bicyclists, discouraging riding within the "door zone," encouraging bicyclists to be out in traffic for visibility and encourages motorists to give bicyclists more space when passing.

Discourages sidewalk bicycling, which is typically more dangerous than riding in the street.

Bicycle Parking

Like automobiles, bicycles require a place to be parked at their destination. Providing convenient and visible bike parking at large bike trip destinations can be an essential element of a successful city-wide bicycle system. Policies for establishing a reasonable, unobstructed location for bike parking are common in bike-friendly towns and cities. Policies generally are in place to ensure reasonable parking availability, bike parking is actually usable and maintainable, and that bike parking does not conflict with pedestrian, vehicular and emergency access needs. Bicycle parking comes in a variety of forms and options, including the traditional bike rack, covered bike parking, and bike lockers. There are several resources available for planning and implementing bicycle parking, including the document *Bicycle Parking Guidelines*.



ACHIEVE

On-Street Bicycle Strategies

Bicycle Parking

A simplified planning process for implementing a Lexington bike parking system might include:

Identify current and planned bicycle routes and priority bike parking locations along those routes.

Determine the anticipated demand for bike parking at the priority parking locations, estimating the likely duration of parking demands, and identifying what type of bike parking that would address those needs.

Engage with property owners / stakeholders at priority locations and understanding their concerns, how pedestrian and vehicle access and circulation happens at the property, and discussing the potential benefits to their business.

Conduct a site evaluation of high-priority bike parking locations to identify visible, easily accessible locations that do not conflict with pedestrians, vehicular parking or emergency vehicle access.

Identify a bike parking configuration that fits within the site, while still meeting the design requirements for a range of bicycle types, while allowing the bike frame to be fully secured onto the bike rack via a range of lock mechanisms.

Estimate costs for bike parking.

Determine an appropriate cost sharing / funding arrangement to pay for bike parking.

On-Street Bicycle Strategies

Bike Sharing

Bike sharing is a transportation program that provides point-to-point bicycle "borrowing" between designated, self-service bike stations. Bike sharing is becoming more popular across the country as many communities are looking at cost-effective and innovative ways to increase mobility for their citizens. In some situations, a bike sharing program fits that need.

Most bike sharing programs include a fleet of bicycles and a network of bikeborrow stations. The station networks are set-up as a point-to-point system where users can rent / borrow a bike at one station and return it another station in the system. The system is typically set up with stations at high bicycle trip origins and destinations. The benefit of the system is that it allows residents and visitors access to bicycle trips in areas where those trips make sense. Bike share users do not need to buy, store, and maintain a bicycle; the bike share program does that for them.

Bike sharing programs are often organized at the local level by a non-profit organization, or are set up and run by private companies. The factors that limit the success of bike sharing programs are typically similar to those of biking in general. Locations that are not hospitable to biking are not good areas to locate bike sharing stations. Generally, in locations where there is little bicycling happening, a bike sharing program will not change that component of the culture.

A bike sharing program might eventually be a good option in Lexington to augment a robust bicycle network, once established. As the community expands its network of off-street trails and on-street bike facilities, it should evaluate how much demand there is on the system, and where the highest concentrations of bike trips are being made. At that point, it might make sense to initiate a bike sharing program at that point in the future.



ACHIEVE

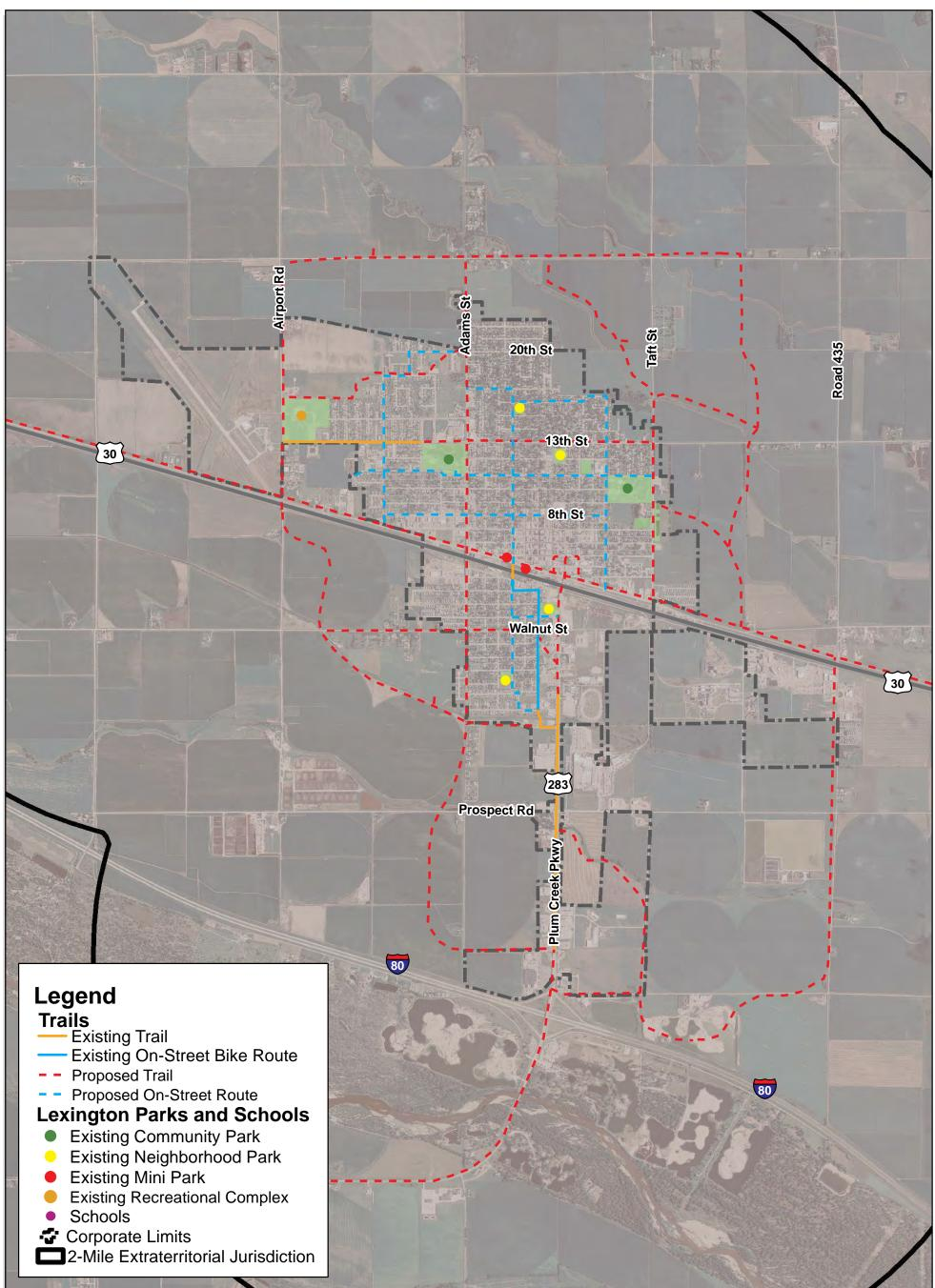



Figure 67: Future Bicycle and Pedestrian System, Lexington

City of Lexington Dawson County, Nebraska

Future Bicycle / Pedestrian System



Created By: JWC Date: June 2013 Software: ArcGIS 10 File: 100999



This map was prepared using information from record drawings supplied by JEO and/or other applicable city, county, federal, or public private entities. JEO does not guarantee the accuracy of this map or the information used to prepare this map. This is not a scaled plat.



"The Lex-Plan 2013"

Introduction

Implementation refers to the objectives, policies and actions that have been identified to carry out *"The Lex-Plan 2013."* This portion of the comprehensive plan includes actions designed to improve the long-range planning process, strengthen links between the plan and capital improvement budgeting, establish a process reporting system to monitor the progress of *"The Lex-Plan 2013,"* and a schedule for updating and amending the plan in the future.

Successful comprehensive plans are ones that are implemented. While the role of the Planning Commission is to ensure the orderly growth of the community by adherence to the Comprehensive Plan, it is up to the citizenry to champion the projects envisioned to implement the plan. Developing a plan is relatively easy compared to the implementation of it. What happens with the plan, how it is used in day-to-day decision-making, and the extent to which it is followed over time will all influence its overall success. *"The Lex-Plan 2013"* is a living, breathing document; it is not the end of a planning process but the beginning of a coordinated effort to direct growth and development in ways that are important to the citizens of Lexington.

Rarely will a single tool or category of tools be sufficient to achieve the goals in a comprehensive plan. Most policies, and most of the preferred mix of land uses shown on the future land use map, require the use of several tools from different categories in order to be realized, obtained, and sustained. The City of Lexington must develop its own set of implementation tools and strategies, recognizing that each has unique strengths and weaknesses.

INTRODUCTION

IMPLEMENTATION TOOLS

LAND USE SUITABILITY

PHASING PLAN

ANNEXATION

PLAN MAINTENANCE

lexington

IMPLEMENTATION

Implementation Tools

The City of Lexington has a number of tools at its disposal to shape development patterns, protect natural resources and human infrastructure, and protect the quality of life for its residents. Implementation strategies can be separated into several distinct tool categories and programs, each with its distinct characteristics that make it suitable for specific goals and circumstances.



"The Lex-Plan 2013"

IMPLEMENTATION

Support Programs

Four programs will play a vital role in the success of "The Lex-Plan 2013." These programs are:

Capital Improvements Financing--an annual predictable investment plan that uses a one to six-year planning horizon to schedule and fund projects integral to the plan's implementation.

Zoning Regulations--updated land use districts and regulations, including design guidelines, can allow the city to provide direction for future growth.

Subdivision Regulations--establish criteria for erosion control and runoff and dividing land into building areas, parks, trails, utility easements, and streets. Implementing the Transportation Plan is a primary function of subdivision regulations.

Plan Maintenance--an annual and five-year review program will allow the city flexibility in responding to growth and a continuous program of maintaining the plan's viability.

Public Education

In addition to the identified programs, broad public support and involvement is necessary in the development and use of any implementation policy or program. If adequate support is to be developed, a program educating residents is necessary. People who understand the needs and ways of meeting those needs of the community must take the initiative to stimulate the interest and the understanding required to ensure action is taken. The City Council or Planning Commission of Lexington should strive to implement an annual public participation process through education of land use issues. The city should continue to use its website and make the comprehensive plan and development regulations available online. Ongoing education and promotion will be an important factor in sustaining interest and motivation from community members.

Some of the objectives of the comprehensive plan cannot be achieved unless the actions of two or more public agencies or private organizations can be coordinated. Frequently, constraints prevent organizations from working with one another (i.e. financial resources, legal authority, restriction of joint uses of facilities, etc). Efforts should be made to bridge this gap with open communication, cooperation and the realization that the issue at hand could benefit the health, safety, and general welfare of the residents in Lexington. 232

I e x i n g t o n IMPLEMENTATION

Managing Public Processes and Resources

Public investments also include the time and effort that go into management decisions for infrastructure, public services, public lands, and public processes. Such investment or decisions can include:

- Coordinating capital improvements planning throughout all departments to meet the comprehensive plan goals and remain consistent with plan policies.
- Investments and improvements in water, wastewater, and transportation infrastructure made by the city.
- The acquisition, sale, or exchange of land for the purpose of preservation or development.
- Decisions on expenditures for public resources such as streets, parks, and trails, property management and the provision of public services.

Special Studies and Plans

Additional studies and plans can be helpful to further explore and define a vision of a certain area, corridor, or development site. Conducting studies and making decisions area by area can enhance the Comprehensive Plan. Some examples of additional planning efforts that can further develop ideas expressed in *"The Lex-Plan 2013"* include:

Housing Master Plan

Facilities Management Plan

Site Development Plan for city property

[IMPLEMENTATION] Comprehensive Plan - Lexington, Nebraska

"The Lex-Plan 2013"

Land Use Suitability

How will "The Lex-Plan 2013" be implemented?

The major assumption of this Comprehensive Plan is:

"Specific development criteria will be adopted to help guide builders, investors, and community leaders in making good decisions concerning the future of Lexington."

These criteria will be specific statements that:

Describe the relationship between/among land uses.

Establish criteria or design standards that new development must meet.

Minimize land use conflicts between neighboring land owners.

Create consistent characteristics within each land use district.

Land Use Transitions

New development should provide, if needed, screening, buffers, or additional setback requirements when located next to existing uses. Screening or buffers may be plant material, low earthen berms, solid fences, or any combination of the above. Boundaries between different land uses are done along streets, alleys, or natural features (streams, railroads, etc.) whenever possible.

Neighborhood Entrances

First impressions of the community are made at the entrances. These impressions are critical to a community's overall image. New development should have larger setbacks and higher landscaping standards when located at any of the present or future entrances to the neighborhood. This in turn with appropriate sign regulations along the major transportation corridors into and from the city will promote a better community image and improve the quality of life in the City of Lexington. Neighborhood and community entrance policies, guidelines and locations are identified in the Envision Section and the established Character Areas of the Urban Design development examples.

Achieving Lexington's Future Plan

In order to solve community problems or concerns, successful city comprehensive plans have the key ingredients of consensus, ideas, hard work, and the application of each of these. This section of the plan contains the inspiration of the many city officials, school district, chamber, economic development organization, and concerned citizens who have participated in the planning process. Nevertheless, the ultimate success of "*The Lex-Plan 2013*" remains in the dedication offered by each and every resident.

There are numerous goals and objectives in this plan and it is recommended to review the relevant goals and objectives during the city planning and budget sessions. However, it is also recommended that the city select elements of the plan for immediate action; the goals of highest priority which will ultimately lead to the success of other goals and objectives. It will be critical to earmark the specific funds to be used and the individuals primarily responsible for implementing the goals, objectives and policies in Lexington.

IMPLEMENTATION

"The Lex-Plan 2013"

Community Growth

New development should, to the greatest extent possible, be contiguous to existing development or services. This would allow for the logical and cost effective extension of streets and utility services. The city may authorize non-contiguous development if:

The developer pays for the "gap" costs of extending services from the existing connections to the proposed development.

The extension would open up needed or desirable areas of the community for additional growth.

Issues related to adjacent/transitional agriculture are properly addressed.

The Future Land Use Plan is one of the statutory requirements of a Comprehensive Development Plan, as stated in the Nebraska State Statutes. The Land Use Plan, along with the Transportation Plan, provides the necessary tools to direct future development in and around Lexington. The city's Land Use Plan is based on existing conditions and projected conditions for the community.

The need for residential uses will be driven by the future population, the ratio of owner-occupied to renter-occupied housing units, and the projected number of future dwelling units needed. New residential development can drive the need for additional commercial development, additional streets, public and park facilities, and industrial development. Therefore, decisions regarding future residential development will have a direct impact on other uses throughout the entire community. Conversely, commercial and industrial development in a community will lead to further economic development and the need for more residential units. Although Lexington continues to grow in population which is contributing to some commercial growth, it has the possibility of industrial and business park developments along major transportation corridors including the proposed truck-by pass in the southeast quadrant of the community will lead to additional opportunities and population growth.



Phasing Plan

Development in Lexington should occur on an incremental basis to expand services in a cost effective manner. This approach will allow the city to avoid areas of development that are not served by roads, water, sewer, or other utilities. The phasing plan is intended to serve as a guideline to developers and the city to avoid unnecessary costs and promote positive development. There may be some overlapping or concurrent implementation of phases, influenced by special demands and opportunities.

Phase One Development

Phase Two Development

Phase Three Development

Phase Four Development

[IMPLEMENTATION] Comprehensive Plan - Lexington, Nebraska

"The Lex-Plan 2013"

Phase One Development

This area includes infill development within or adjacent to the existing corporate limits. Not all of the existing vacant properties within Lexington's corporate limits will be capable of Phase One development. Development constraints such as floodplain or major transportation corridors may not be suitable for residential development; however, such areas may be suitable for commercial, industrial, park or trail systems. The primary concern within this area should include the following:

Development of vacant lots already served by established utilities and community infrastructure

Redevelopment of substandard or underutilized properties

Development identified in the 2010 Downtown Revitalization Plan

New housing development in southwest, northwest, and east Lexington

Industrial development along Commerce Road

Redevelopment of mining operations into a regional recreation area adjacent to Interstate 80

Phase Two Development

This area includes land located north of the existing City limits and south of Road 757, and additional industrial area in southeast Lexington. These areas need sewer, water and local streets, but are serviced by arterial and collector transportation routes that make these areas prime for commercial, industrial, and flex space in the southeast and residential in the north and residential with mixed use development in the southwest. The primary concern within this area should include the following:

Construction of a truck by-pass

Development outside of the floodplain with opens pace and a trail system in the areas prone to flooding

Construction of public infrastructure

lexington

Phase Three Development

Phase Three includes land southeast and northeast of Lexington. Opportunities may be available for development of the Phase Three area prior to completion of Phase Two development; however, these areas are designated for further residential growth to the north and will be more difficult and costly to install new services in the near future until such lines are installed in Phase Two areas. These areas, if developed ahead of schedule, should have services constructed with either the developer assisting with financing the infrastructure upgrades or the developer creating on-site infrastructure that meets Lexington's, Dawson County's, and the State of Nebraska requirements. The primary concerns with Phase Three include:

Continued public infrastructure

Where necessary, a lift station and force main due to lack of topography for gravity flow

Service mains to collect wastewater and transport to the lift station(s)

Extension of water distribution lines and continued looping of the system to allow for adequate pressure and flows

Phase Four Development

Phase Four areas are considered those areas along the proposed by-pass and adjacent to the north and east. Such areas to north are designated as residential and to the southeast for Business Park and industrial developments and may be dependent on the development/construction of east by-pass. These areas would have a much higher cost than other phases closer to existing development. Like phase three, these areas, if developed ahead of schedule, should have services constructed with either the developer assisting with financing the infrastructure upgrades or the developer creating on-site infrastructure that meets Lexington's, Dawson County's, and the State of Nebraska requirements. Construction of sanitary sewer interceptor lines Where necessary, installation of lift stations and force mains Service mains to collect wastewater and transport to the lift station Construction of collection lines for sewer and water distribution mains Extension of the local road network Extension of fiber optics and electricity

"The Lex-Plan 2013"

Annexation

As the city grows in size it must look for opportunities to extend its borders to continue to provide a high quality of life for its residents. To do this, the State of Nebraska has established a process for communities to expand their municipal boundary into areas that are contiguous to the community, provided such actions are justified. However, this power should be used when development becomes urban rather than rural in nature. In addition, State Statutes restrict annexation to land that is within 500 feet from the corporate limits of the municipal boundary. There are three ways annexation can be pursued. These include:

Property owners can request annexation.

The municipality can annex any contiguous or adjacent tracts, lots, or streets/roads that are urban or suburban in nature.

At the time land is platted adjacent to Lexington's Corporate Limits it could be annexed at the time of approval of the final plat with a pre-annexation agreement.

In the case of the first method, the property owner must submit a plat prepared by a licensed surveyor. The plat must be approved by the city and filed with the city, along with a written request signed by all owners of record for the proposed annexation properties. Annexations must be approved by both the Planning Commission and City Council. To adopt an annexation ordinance, a majority of affirmative votes are required by the governing body at each reading of the ordinance. Then the certified map is filed with the County Assessor, County Clerk, and Register of Deeds along with a certified copy of the ordinance. The city then has one year to adopt a plan for the extension of services to the annexed area.

Areas for Potential Annexation for Lexington

Within Lexington's extraterritorial jurisdiction and the identified growth areas of the city there areas adjacent to the existing corporate limits which will likely be the first ones considered for annexation in the future. Lexington's annexation policy should include all urban development once it becomes adjacent and contiguous to the corporate limits. Future annexation policies for subdivisions not developed as SIDs, should be to annex these properties into the corporate limits as soon as they meet the State Statutes of adjacent and contiguous as well as urban and suburban in character.

The City of Lexington has identified several areas adjacent to the corporate boundaries as potential areas of annexation. The Planning Commission shall review these areas and others annually to consider future growth and annexation. Areas for potential annexation are displayed in Figures 59 and 60 with future housing and job growth. These maps can be found on page 203 and 204.

Plan Maintenance

Annual Review of the Plan

A relevant, up to date plan is critical to the ongoing planning process. The plan must be current to maintain the confidence of both public and private sectors and evaluate the effectiveness of planning activities. The most important planning process is modifying the plan to fit the needs of the city. City resources can be better utilized with mid-plan corrections. Thus, an annual review may occur where the Comprehensive Plan Steering Committee, Planning Commission, City Council, residents, and staff are able to review the plan and recommend necessary changes.

The annual review process can involve regularly monitoring trends and changes in the local, regional, state and federal landscape. Such trends and changes may include changes in development activity and use, trends in development regulation amendments, and changes in planning and zoning law. At the beginning of each year at the annual review, a report should be prepared by the Comprehensive Plan Steering Committee and/or the Planning Commission that provides information and recommendations on whether the plan is current in respect to population and economic changes and if the recommended policies are still valid for the city and its long-term growth.

The Planning Commission may hold a public hearing on this report to:

Provide citizens or developers with an opportunity to comment and/or present possible changes to the plan

Identify any changes in the status of projects or action items called for in the plan

Bring forth any issues, or identify any changes in conditions, which may impact the validity of the plan

If the Commission finds major policy issues or major changes in basic assumptions or conditions have arisen which could necessitate revisions to the plan, they should recommend changes or further study of those changes. This process may lead to identification of amendments to "*The Lex-Plan 2013*" that would be processed by staff, recommended by the Planning Commission and considered by the Lexington City Council.

lexington

Conditions for Plan Amendment

Comprehensive Plan amendment procedures are necessary to determine what constitutes conformity or non-conformity with the plan. It is impossible to set hard and fast rules for such decisions but consistent criteria should be used when making this determination. The following criteria are recommended:

A plan amendment may be required when there's a request for increases in residential density or non-residential floor area in excess of the guidelines established in the plan, depending upon the degree of increase.

Land use request involving minor differences in boundaries from those shown in the plan should be considered in conformity with the plan unless precedent would be set for more extensive and non-conforming changes in adjacent areas.

Requests for variations or changes in the alignment of designated roadways should be considered in conformity if the continuity of the road-way is maintained, the alignment does not result in traffic safety problems or reductions in needed capacity, does not constrain the proper development of contiguous properties, and does not conflict with or preempt other planned uses or facilities.

Requests to deviate from plan-specified requirements such as open space and traffic reduction measures generally should not be permitted in order to ensure equitable treatment of all property owners and to avoid arbitrary decisions which would undermine the legal foundations of the plan. If changes are to be made, they should be done through a plan amendment process.

The final criteria must always be whether the request, whatever its nature, will set a precedent for cumulative changes which are not consistent with the plan. Therefore, in those instances where the implications of the request are not easily observed or detected, a request for a plan amendment should be required.

IMPLEMENTATION "The Lex-Plan 2013"

Methods for Evaluating Land Development Proposals

The interpretation of the plan should be comprised of a continuous and related series of analyses, with references to the goals and objectives/policies, the overall land use plan, and specific land use policies. Moreover, when considering specific proposed developments, interpretation of the plan should include a thorough review of all sections of the plan.

If a development proposal is not consistently supported by "*The Lex-Plan 2013*," serious consideration should be given to making modifications to the proposal, or the following criteria should be used to determine if a comprehensive plan amendment would be justified:

The character of the adjacent neighborhood

The zoning and uses on nearby properties

The suitability of the property for the uses allowed under the current zoning designation

The type and extent of positive or negative impact that may affect adjacent properties, or the city at large, if the request is approved

The impact of the proposal on public utilities and facilities

The length of time that the subject and adjacent properties have been utilized for their current uses

The benefits of the proposal to the public health, safety, and welfare compared to the hardship imposed on the applicant if the request is not approved

Comparison between the existing land use plan and the proposed change regarding the relative conformance to the goals and objectives/policies

Consideration of professional staff recommendations